

Project Name:

Ball Hill Wind Project

Site Location:

Chautauqua County, NY

Project No. 150001

Photo No. 193

Data Point 504

Facing East / Right Bank to Left Bank

Description:

Stream Data Point for Stream A501.



Photo No. 194

Data Point 505

Facing North

Description:

PEM Wetland Data Point 505 for Wetland A502





Project Name:

Ball Hill Wind Project

Site Location:

Chautauqua County, NY

Project No. 150001

Photo No. 195

Data Point 506

Facing West

Description:

Upland Data Point for Wetland A503



Photo No. 196

Data Point 507

Facing West

Description:

PEM Wetland Data Point 507 for Wetland A503.





Project Name:

Ball Hill Wind Project

Site Location:

Chautauqua County, NY

Project No. 150001

Photo No. 197

Data Point 508

Facing West

Description:

Upland Data Point 508 adjacent to Wetland A503.



Photo No. 198

Data Point 509

Facing East

Description:

PEM Wetland Data Point 509 for Wetland A504





Project Name:

Ball Hill Wind Project

Site Location:

Chautauqua County, NY

Project No. 150001

Photo No. 199

Data Point 510

Facing West

Description:

Upland Data Point 510 for Wetland A504



Photo No. 200

Data Point 511

Facing West

Description:

PEM Wetland Data Point 511 for Wetland A505





Project Name:

Ball Hill Wind Project

Site Location:

Chautauqua County, NY

Project No. 150001

Photo No. 201

Data Point 512

Facing West

Description:

PEM Data Point 512 for Wetland A506.



Photo No. 202

Data Point 514

Facing North

Description:

PEM Data Point 514 for Wetland A508.





Project Name:

Site Location:

Project No.

Ball Hill Wind Project

Chautauqua County, NY

150001

Photo No. 203

Data Point 520

Facing East / Upstream

Description:

Data Point 520 Stream Data Point for Stream A502.



Photo No. 204

Data Point 520

Facing West / Downstream

Description:

Data Point 520 Stream Data Point for Stream A502.





Project Name:

Ball Hill Wind Project

Site Location:

Chautauqua County, NY

Project No. 150001

Photo No. 205

Data Point 520

Facing South / Right Bank to Left Bank

Description:

Data Point 520 Stream Data Point for Stream A502.



Photo No. 206

Data Point 521

Facing North

Description:

PEM Wetland Data Point 521 for Wetland A511





Project Name:

Ball Hill Wind Project

Site Location:

Chautauqua County, NY

Project No. 150001

Photo No. 207

Data Point 522

Facing West / Upstream

Description:

Stream Data Point for Stream A503.



Photo No. 208

Data Point 522

Facing East / Downstream

Description:

Stream Data Point for Stream A503.





Project Name:

Ball Hill Wind Project

Site Location:

Chautauqua County, NY

Project No. 150001

Photo No. 209

Data Point 522

Facing North / Right Bank to Left Bank

Description:

Stream Data Point for Stream A503.



Photo No. 210

Data Point 523

Facing West

Description:

PEM Wetland Data Point 523 for Wetland A512.





Project Name:

Ball Hill Wind Project

Site Location:

Chautauqua County, NY

Project No. 150001

Photo No. 211

Data Point 524

Facing East

Description:

Upland Data Point 524 for Wetland A512.



Photo No. 212

Data Point 525

Facing West / Upstream

Description:

Stream Data Point for Stream A504.





Project Name:

Ball Hill Wind Project

Site Location:

Chautauqua County, NY

Project No. 150001

Photo No. 213

Data Point 525

Facing East / Downstream

Description:

Stream Data Point for Stream A504.



Photo No. 214

Data Point 525

Facing South / Right Bank to Left Bank

Description:

Stream Data Point for Stream A504.





Project Name:

Ball Hill Wind Project

Site Location:

Chautauqua County, NY

Project No. 150001

Photo No. 215

Data Point 526

Facing West / Upstream

Description:

Stream Data Point for Stream A505.



Photo No. 216

Data Point 526

Facing East / Downstream

Description:

Stream Data Point for Stream A505.





Project Name:

Ball Hill Wind Project

Site Location:

Chautauqua County, NY

Project No. 150001

Photo No. 217

Data Point 526

Facing North / Right Bank to Left Bank

Description:

Stream Data Point for Stream A505.




Photo No. 218

Data Point 527

Facing South / Upstream

Description:

Stream Data Point for Stream A506.





Project Name:

Ball Hill Wind Project

Site Location:

Chautauqua County, NY

Project No. 150001

Photo No. 219

Data Point 527

Facing North / Downstream

Description:

Stream Data Point for Stream A506.



Photo No. 220

Data Point 527

Facing West / Right Bank to Left Bank

Description:

Stream Data Point for Stream A506.





Project Name:

Ball Hill Wind Project

Site Location:

Chautauqua County, NY

Project No. 150001

Photo No. 221

Data Point 528

Facing South

Description:

PEM Wetland Data Point 528 for Wetland A515.



Photo No. 222

Data Point 529

Facing South

Description:

Upland Data Point 529 for Wetland A516.





Project Name:

Ball Hill Wind Project

Site Location:

Chautauqua County, NY

Project No.

150001

Photo No. 223

Data Point 532

Facing North / Upstream

Description:

Stream Data Point for Stream A508.



Photo No. 224

Data Point 532

Facing South / Downstream

Description:

Stream Data Point for Stream A508.





Project Name:

Ball Hill Wind Project

Site Location:

Chautauqua County, NY

Project No. 150001

Photo No. 225

Data Point 532

Facing East / Right Bank to Left Bank

Description:

Stream Data Point for Stream A508.



Photo No. 226

Data Point 533

Facing South

Description:

PEM Wetland Data Point 533 for Wetland A517.





Project Name:

Site Location:

Project No.

Ball Hill Wind Project

Chautauqua County, NY

150001

Photo No. 227

Data Point 534

Facing South

Description:

Upland Data Point 534 adjacent to Wetland A517.



Photo No. 228

Data Point 535

Facing West

Description:

PEM Wetland Data Point 535 for Wetland A518.





Project Name:

Ball Hill Wind Project

Site Location:

Chautauqua County, NY

Project No. 150001

Photo No. 229

Data Point 536

Facing North

Description:

Upland Data Point 536 adjacent to Wetland A518.



Photo No. 230

Data Point 537

Facing South

Description:

PEM Wetland Data Point 537 for Wetland A519.





Project Name:

Site Location:

Project No.

Ball Hill Wind Project

Chautauqua County, NY

150001

Photo No. 231

Data Point 538

Facing North

Description:

Upland Data Point 538 adjacent to Wetland A519.



Photo No. 232

Facing South

Description:

Overview of Expansion of PEM Wetland A519 from Photo Point 1.





Project Name:

Site Location:

Project No.

Ball Hill Wind Project

Chautauqua County, NY

150001

Photo No. 233

Data Point 545

Facing North

Description:

PEM Wetland Data Point 545 for Wetland A524.



Photo No. 234

Data Point 546

Facing North

Description:

Upland Data Point 546 adjacent to Wetland A524.





Project Name:

Ball Hill Wind Project

Site Location:

Chautauqua County, NY

Project No. 150001

Photo No. 235

Data Point 547

Facing East / Downstream

Description:

Stream Data Point for Stream A509.



Photo No. 236

Data Point 547

Facing North / Right Bank to Left Bank

Description:

Stream Data Point for Stream A509.





Project Name:

Ball Hill Wind Project

Site Location:

Chautauqua County, NY

150001

Project No.

Photo No. 237

Data Point 550

Facing North

Description:

PFO Wetland Data Point 550 for Wetland A521.



Photo No. 238

Data Point 551

Facing North

Description:

Upland Data Point 551 adjacent to Wetland A526, Wetland A527, Wetland A528 and Wetland A530.





Project Name:

Ball Hill Wind Project

Site Location:

Chautauqua County, NY

Project No. 150001

Photo No. 239

Data Point 555

Facing North

Description:

PEM Wetland Data Point 555 for Wetland A532.



Photo No. 240

Data Point 556

Facing North

Description:

Upland Data Point 556 adjacent to Wetland A532 and Wetland A533.





Project Name:

Ball Hill Wind Project

Site Location:

Chautauqua County, NY

Project No.

150001

Photo No. 241

Data Point 557

Facing East

Description:

PEM Wetland Data Point 557 for Wetland A531.



Photo No. 242

Data Point 558

Facing West

Description:

Upland Data Point 558 adjacent to Wetland A531.





Project Name:

Ball Hill Wind Project

Site Location:

Chautauqua County, NY

Project No. 150001

Photo No. 243

Data Point 559

Facing East

Description:

PEM Wetland Data Point 559 for Wetland A534.



Photo No. 244

Data Point 560

Facing North

Description:

Upland Data Point 560 adjacent to Wetland A534.





Project Name:

Ball Hill Wind Project

Site Location:

Chautauqua County, NY

Project No. 150001

Photo No. 245

Data Point 561

Facing South

Description:

PFO Wetland Data Point 561 for Wetland A535.



Photo No. 246

Data Point 562

Facing South

Description:

Upland Data Point 562 adjacent to Wetland A535.





Project Name:

Ball Hill Wind Project

Site Location:

Chautauqua County, NY

Project No. 150001

Photo No. 247

Data Point 568

Facing South

Description:

PSS Wetland Data Point 568 for Wetland A538.



Photo No. 248

Data Point 569

Facing North

Description:

PEM Wetland Data Point 569 for Wetland A540.





Project Name:

Ball Hill Wind Project

Site Location:

Chautauqua County, NY

Project No. 150001

Photo No. 249

Data Point 570

Facing South

Description:

Upland Data Point 570 adjacent to Wetland A540.



Photo No. 250

Data Point 571

Facing North

Description:

PEM Wetland Data Point 571 for Wetland A541.





Project Name:

Ball Hill Wind Project

Site Location:

Chautauqua County, NY

Project No. 150001

Photo No. 251

Data Point 572

Facing South

Description:

PEM Wetland Data Point 572 for Wetland A542.



Photo No. 252

Data Point 573

Facing North / Upstream

Description:

Stream Data Point for Stream A511.





Project Name:

Ball Hill Wind Project

Site Location:

Chautauqua County, NY

Project No. 150001

Photo No. 253

Data Point 573

Facing South / Downstream

Description:

Stream Data Point for Stream A511.



Photo No. 254

Data Point 573

Facing West / Right Bank to Left Bank

Description:

Stream Data Point for Stream A511.





Project Name:

Ball Hill Wind Project

Site Location:

Chautauqua County, NY

Project No. 150001

Photo No. 255

Data Point 574

Facing North / Upstream

Description:

Stream Data Point for Stream A512.



Photo No. 256

Data Point 574

Facing South / Downstream

Description:

Stream Data Point for Stream A512.





Project Name:

Ball Hill Wind Project

Site Location:

Chautauqua County, NY

Project No. 150001

Photo No. 257

Data Point 574

Facing West / Right Bank to Left Bank

Description:

Stream Data Point for Stream A512.



Photo No. 258

Data Point 575

Facing North

Description:

PEM Wetland Data Point 575 for Wetland A543.





Project Name:

Ball Hill Wind Project

Site Location:

Chautauqua County, NY

Project No. 150001

Photo No. 259

Data Point 576

Facing South

Description:

Upland Data Point 576 adjacent to Wetland A543.



Photo No. 260

Data Point 577

Facing South

Description:

PEM Wetland Data Point 577 for Wetland A544.





Project Name:

Ball Hill Wind Project

Site Location:

Chautauqua County, NY

Project No. 150001

Photo No. 261

Data Point 578

Facing North

Description:

Upland Data Point 576 adjacent to Wetland A544.



Photo No. 262

Data Point 579

Facing West

Description:

PEM Wetland Data Point 579 for Wetland A546.





Project Name:

Site Location:

Project No.

Ball Hill Wind Project

Chautauqua County, NY

150001

Photo No. 263

Data Point 580

Facing South

Description:

Upland Data Point 580 adjacent to Wetland A546.



Photo No. 264

Data Point 581

Facing South

Description:

PFO Wetland Data Point 581 for Wetland A547.





Project Name:

Site Location:

Project No.

Ball Hill Wind Project

Chautauqua County, NY

150001

Photo No. 265

Data Point 582

Facing North

Description:

Upland Data Point 582 adjacent to Wetland A547.



Photo No. 266

Data Point 583

Facing North

Description:

PFO Wetland Data Point 583 for Wetland A548.





Project Name:

Ball Hill Wind Project

Site Location:

Chautauqua County, NY

Project No. 150001

Photo No. 267

Data Point 584

Facing West

Description:

Upland Data Point 584 adjacent to Wetland A548.



Photo No. 268

Data Point 585

Facing West

Description:

PFO Wetland Data Point 585 for Wetland A549.





Project Name:

Site Location:

Project No.

Ball Hill Wind Project

Chautauqua County, NY

150001

Photo No. 269

Data Point 586

Facing East

Description:

Upland Data Point 586 adjacent to Wetland A549.



Photo No. 270

Data Point 587

Facing North / Upstream

Description:

Stream Data Point for Stream A514.





Project Name:

Ball Hill Wind Project

Site Location:

Chautauqua County, NY

Project No. 150001

Photo No. 271

Data Point 587

Facing South / Downstream

Description:

Stream Data Point for Stream A514.



Photo No. 272

Data Point 587

Facing East / Right Bank to Left Bank

Description:

Stream Data Point for Stream A514.





Project Name:

Ball Hill Wind Project

Site Location:

Chautauqua County, NY

150001

Project No.

Photo No. 273

Data Point 595

Facing North

Description:

PEM Wetland Data Point 595 for Wetland A552.



Photo No. 274

Data Point 596

Facing South

Description:

Upland Data Point 596 adjacent to Wetland A552.





Project Name:

Ball Hill Wind Project

Site Location:

Chautauqua County, NY

Project No. 150001

Photo No. 275

Data Point 597

Facing North

Description:

PEM Wetland Data Point 597 for Wetland A559.



Photo No. 276

Data Point 598

Facing North

Description:

Upland Data Point 598 adjacent to Wetland A559.





Project Name:

Ball Hill Wind Project

Site Location:

Chautauqua County, NY

Project No. 150001

Photo No. 277

Data Point 599

Facing North

Description:

PEM Wetland Data Point 599 for Wetland A560.



Photo No. 278

Data Point 600

Facing West

Description:

Upland Data Point 600 adjacent to Wetland A560.





Project Name:

Ball Hill Wind Project

Site Location:

Chautauqua County, NY

Project No. 150001

Photo No. 279

Data Point 601

Facing North

Description:

PEM Wetland Data Point 601 for Wetland A557.



Photo No. 280

Data Point 602

Facing North

Description:

Upland Data Point 602 adjacent to Wetland A557.





Project Name:

Site Location:

Project No.

Ball Hill Wind Project

Chautauqua County, NY

150001

Photo No. 281

Data Point 603

Facing South / Upstream

Description:

Stream Data Point for Stream A518.



Photo No. 282

Data Point 603

Facing North / Downstream

Description:

Stream Data Point for Stream A518.





Project Name:

Ball Hill Wind Project

Site Location:

Chautauqua County, NY

Project No. 150001

Photo No. 283

Data Point 603

Facing West / Right Bank to Left Bank

Description:

Stream Data Point for Stream A518.



Photo No. 284

Data Point 604

Facing North

Description:

PEM Wetland Data Point 604 for Wetland A562.





Project Name:

Ball Hill Wind Project

Site Location:

Chautauqua County, NY

Project No. 150001

Photo No. 285

Data Point 605

Facing West

Description:

Upland Data Point 605 for Wetland A562.



Photo No. 286

Data Point 606

Facing South

Description:

PEM Wetland Data Point 606 for Wetland A564.





Project Name:

Ball Hill Wind Project

Site Location:

Chautauqua County, NY

Project No. 150001

Photo No. 287

Data Point 607

Facing North

Description:

Upland Data Point 607 adjacent to Wetland A564.



Photo No. 288

Data Point 608

Facing West / Upstream

Description:

Stream Data Point for Stream A519.





Project Name:

Ball Hill Wind Project

Site Location:

Chautauqua County, NY

Project No. 150001

Photo No. 289

Data Point 608

Facing East / Downstream

Description:

Stream Data Point for Stream A519.



Photo No. 290

Data Point 608

Facing North / Right Bank to Left Bank

Description:

Stream Data Point for Stream A519.





Project Name:

Ball Hill Wind Project

Site Location:

Chautauqua County, NY

Project No. 150001

Photo No. 291

Data Point 609

Facing West / Upstream

Description:

Stream Data Point for Stream A520.




Photo No. 292

Data Point 609

Facing East / Downstream

Description:

Stream Data Point for Stream A520.





Project Name:

Ball Hill Wind Project

Site Location:

Chautauqua County, NY

Project No. 150001

Photo No. 293

Data Point 609

Facing North / Right Bank to Left Bank

Description:

Stream Data Point for Stream A520.



Photo No. 294

Data Point 610

Facing South

Description:

PEM Wetland Data Point 610 for Wetland A565.





Project Name:

Ball Hill Wind Project

Site Location:

Chautauqua County, NY

Project No. 150001

Photo No. 295

Data Point 611

Facing North

Description:

Upland Data Point 611 for Wetland A565.



Photo No. 296

Data Point 612

Facing West / Upstream

Description:

Stream Data Point for Stream A521.





Project Name:

Ball Hill Wind Project

Site Location:

Chautauqua County, NY

Project No. 150001

Photo No. 297

Data Point 612

Facing East / Downstream

Description:

Stream Data Point for Stream A521.



Photo No. 298

Data Point 612

Facing North / Right Bank to Left Bank

Description:

Stream Data Point for Stream A521.





Project Name:

Ball Hill Wind Project

Site Location:

Chautauqua County, NY

Project No. 150001

Photo No. 299

Data Point 613

Facing West

Description:

PSS Wetland Data Point 613 for Wetland A567.




Photo No. 300

Data Point 614

Facing North

Description:

Upland Data Point 614 adjacent to Wetland A567.





Project Name:

Ball Hill Wind Project

Site Location:

Chautauqua County, NY

Project No. 150001

Photo No. 301

Data Point 617

Facing North

Description:

PEM Wetland Data Point for Wetland A570.



Photo No. 302

Data Point 618

Facing South

Description:

Upland Data Point 618 adjacent to Wetland A570.





Project Name:

Ball Hill Wind Project

Site Location:

Chautauqua County, NY

Project No. 150001

Photo No. 303

Data Point 619

Facing South / Upstream

Description:

Stream Data Point for Stream A522.



Photo No. 304

Data Point 619

Facing North / Downstream

Description:

Stream Data Point for Stream A522.





Project Name:

Ball Hill Wind Project

Site Location:

Chautauqua County, NY

Project No. 150001

Photo No. 305

Data Point 619

Facing West / Right Bank to Left Bank

Description:

Stream Data Point for Stream A522.




Photo No. 306

Data Point 620

Facing North

Description:

PEM Wetland Data Point 620 for Wetland A573.





Project Name:

Ball Hill Wind Project

Site Location:

Chautauqua County, NY

Project No. 150001

Photo No. 307

Data Point 621

Facing East

Description:

Upland Data Point 621 adjacent to Wetland A573.



Photo No. 308

Data Point 622

Facing South

Description:

PSS Wetland Data Point 622 for Wetland A578.





Project Name:

Site Location:

Project No.

Ball Hill Wind Project

Chautauqua County, NY

150001

Photo No. 309

Data Point 623

Facing North

Description:

Upland Data Point 623 for Wetland A578.



Photo No. 310

Data Point 624

Facing South / Upstream

Description:

Stream Data Point for Stream A523.





Project Name:

Ball Hill Wind Project

Site Location:

Chautauqua County, NY

Project No. 150001

Photo No. 311

Data Point 624

Facing North / Downstream

Description:

Stream Data Point for Stream A523.




Photo No. 312

Data Point 624

Facing East / Left Bank to Right Bank

Description:

Stream Data Point for Stream A523.





Project Name:

Ball Hill Wind Project

Site Location:

Chautauqua County, NY

Project No. 150001

Photo No. 313

Data Point 625

Facing East

Description:

PSS Wetland Data Point 625 for Wetland A581.



Photo No. 314

Data Point 626

Facing North

Description:

PEM Wetland Data Point 626 for Wetland A580.





Project Name:

Ball Hill Wind Project

Site Location:

Chautauqua County, NY

Project No. 150001

Photo No. 315

Data Point 627

Facing South

Description:

Upland Data Point 627 adjacent to Wetland A579 and Wetland A580.



Photo No. 316

Data Point 628

Facing North

Description:

PSS Wetland Data Point 628 for Wetland A581.





Project Name:

Ball Hill Wind Project

Site Location:

Chautauqua County, NY

Project No.

150001

Photo No. 317

Data Point 629

Facing South

Description:

Upland Data Point 629 adjacent to Wetland A581.



Photo No. 318

Data Point 630

Facing West

Description:

PFO/PSS Wetland Data Point 630 for Wetland A582.





Project Name:

Ball Hill Wind Project

Site Location:

Chautauqua County, NY

Project No. 150001

Photo No. 319

Data Point 631

Facing East

Description:

Upland Data Point 631 adjacent to Wetland A582.



Photo No. 320

Data Point 632

Facing North

Description:

PFO/PSS Wetland Data Point 632 for Wetland A583.





Project Name:

Ball Hill Wind Project

Site Location:

Chautauqua County, NY

Project No. 150001

Photo No. 321

Data Point 633

Facing West

Description:

Upland Data Point 633 adjacent to Wetland A583.



Photo No. 322

Data Point 634

Facing South

Description:

PSS Wetland Data Point 634 for Wetland A584.





Project Name:

Ball Hill Wind Project

Site Location:

Chautauqua County, NY

Project No.

150001

Photo No. 323

Data Point 635

Facing North

Description:

Upland Data Point 635 adjacent to Wetland A584.



Photo No. 324

Data Point 636

Facing West

Description:

PFO/PSS Wetland Data Point 636 for Wetland A585.





Project Name:

Site Location:

Project No.

Ball Hill Wind Project

Chautauqua County, NY

150001

Photo No. 325

Data Point 637

Facing East

Description:

Upland Data Point 637 adjacent to Wetland A585.



Photo No. 326

Data Point 638

Facing North

Description:

PFO Wetland Data Point 638 for Wetland A586.





Project Name:

Ball Hill Wind Project

Site Location:

Chautauqua County, NY

Project No. 150001

Photo No. 327

Data Point 639

Facing South

Description:

Upland Data Point 639 adjacent to Wetland A586.



Photo No. 328

Data Point 640

Facing South

Description:

PFO/PSS Wetland Data Point 640 for Wetland A587.





Project Name:

Site Location:

Project No.

Ball Hill Wind Project

Chautauqua County, NY

150001

Photo No. 329

Data Point 641

Facing East

Description:

Upland Data Point 641 adjacent to Wetland A587.



Photo No. 330

Data Point 648

Facing East

Description:

PSS Wetland Data Point 648 for Wetland A591.





Project Name:

Site Location:

Project No.

Ball Hill Wind Project

Chautauqua County, NY

150001

Photo No. 331

Data Point 649

Facing South

Description:

Upland Data Point 649 adjacent to Wetland A591.



Photo No. 332

Data Point 650

Facing North

Description:

PFO/PSS Wetland Data Point 650 for Wetland A592.





Project Name:

Ball Hill Wind Project

Site Location:

Chautauqua County, NY

Project No. 150001

Photo No. 333

Data Point 651

Facing North

Description:

Upland Data Point 651 adjacent to Wetland A592.



Photo No. 334

Data Point 652

Facing South

Description:

PFO Wetland Data Point 652 for Wetland A593.





Project Name:

Site Location:

Project No.

Ball Hill Wind Project

Chautauqua County, NY

150001

Photo No. 335

Data Point 653

Facing North

Description:

Upland Data Point 653 for Wetlands A593 and A594.



Photo No. 336

Data Point 654

Facing West

Description:

PFO Wetland Data Point 654 for Wetland A594.





Project Name:

Site Location:

Project No.

Ball Hill Wind Project

Chautauqua County, NY

150001

Photo No. 337

Facing South

Description:

Overview of PFO from within Wetland A594.



Photo No. 338

Facing East

Description:

Overview of PEM from within Wetland A594.





Project Name:

Site Location:

Project No.

Ball Hill Wind Project

Chautauqua County, NY

150001

Photo No. 339

Data Point 656

Facing South / Upstream

Description:

Stream Data Point for Stream A526.



Photo No. 340

Data Point 656

Facing North / Downstream

Description:

Stream Data Point for Stream A526.





Project Name:

Ball Hill Wind Project

Site Location:

Chautauqua County, NY

Project No.

150001

Photo No. 341

Data Point 656

Facing East / Right Bank to Left Bank

Description:

Stream Data Point for Stream A526.



Photo No. 342

Data Point 657

Facing West / Upstream

Description:

Stream Data Point for Stream A527.





Project Name:

Ball Hill Wind Project

Site Location:

Chautauqua County, NY

Project No. 150001

Photo No. 343

Data Point 657

Facing East / Downstream

Description:

Stream Data Point for Stream A527.



Photo No. 344

Data Point 657

Facing South / Right Bank to Left Bank

Description:

Stream Data Point for Stream A527.





Project Name:

Site Location:

Project No.

Ball Hill Wind Project

Chautauqua County, NY

150001

Photo No. 345

Data Point 658

Facing East / Upstream

Description:

Stream Data Point for Stream A528.



Photo No. 346

Data Point 658

Facing West / Downstream

Description:

Stream Data Point for Stream A528.





Project Name:

Ball Hill Wind Project

Site Location:

Chautauqua County, NY

Project No. 150001

Photo No. 347

Data Point 658

Facing South / Right Bank to Left Bank

Description:

Stream Data Point for Stream A528.



Photo No. 348

Data Point 659

Facing East

Description:

PEM Wetland Data Point 659 for Wetland A595.





Project Name:

Site Location:

Project No.

Ball Hill Wind Project

Chautauqua County, NY

150001

Photo No. 349

Data Point 660

Facing East

Description:

Upland Data Point 660 adjacent to Wetland A595.



Photo No. 350

Data Point 661

Facing East

Description:

Overview of Wetland A596 from PFO Data Point 661.





Project Name:

Site Location:

Project No.

Ball Hill Wind Project

Chautauqua County, NY

150001

Photo No. 351

Data Point 662

Facing South

Description:

Overview of Uplands adjacent to Wetland A596 from Data Point 662.



Photo No. 352

Data Point 663

Facing East

Description:

Overview of Wetland A597 from PSS Data Point 663.





Project Name:

Ball Hill Wind Project

Site Location:

Chautauqua County, NY

Project No. 150001

Photo No. 353

Data Point 664

Facing South

Description:

Overview of Uplands Adjacent to Wetland A597 from Data Point 664.



Photo No. 354

Data Point 665

Facing South / Upstream

Description:

Ditch Data Point for Jurisdictional Ditch A501.





Project Name:

Ball Hill Wind Project

Site Location:

Chautauqua County, NY

Project No. 150001

Photo No. 355

Data Point 665

Facing North / Downstream

Description:

Ditch Data Point for Jurisdictional Ditch A501.



Photo No. 356

Data Point 665

Facing West / Right Bank to Left Bank

Description:

Ditch Data Point for Jurisdictional Ditch A501.





Project Name:

Ball Hill Wind Project

Site Location:

Chautauqua County, NY

Project No. 150001

Photo No. 357

Data Point 666

Facing South / Upstream

Description:

Stream Data Point for Stream A529.



Photo No. 358

Data Point 666

Facing North / Downstream

Description:

Stream Data Point for Stream A529.





Project Name:

Ball Hill Wind Project

Site Location:

Chautauqua County, NY

Project No.

150001

Photo No. 359

Data Point 666

Facing West / Right Bank to Left Bank

Description:

Stream Data Point for Stream A529.



Photo No. 360

Data Point 667

Facing South / Upstream

Description:

Stream Data Point for Stream A530.





Project Name:

Ball Hill Wind Project

Site Location:

Chautauqua County, NY

150001

Project No.

Photo No. 361

Data Point 667

Facing North / Downstream

Description:

Stream Data Point for Stream A530.



Photo No. 362

Data Point 668

Facing East

Description:

PFO Wetland Data Point 668 for Wetland A598.





Project Name:

Site Location:

Project No.

Ball Hill Wind Project

Chautauqua County, NY

150001

Photo No. 363

Data Point 669

Facing West

Description:

Overview of Uplands adjacent to Wetland A598 from Data Point 669.



Photo No. 364

Data Point 670

Facing South

Description:

Overview of Wetland A599 from PFO Data Point 670.





Project Name:

Ball Hill Wind Project

Site Location:

Chautauqua County, NY

Project No. 150001

Photo No. 365

Data Point 671

Facing East

Description:

Upland Data Point 671 adjacent to wetland A599.



Photo No. 366

Data Point 672

Facing East

Description:

Overview of Wetland A600 from PEM Data Point 672.





Project Name:

Site Location:

Project No.

Ball Hill Wind Project

Chautauqua County, NY

150001

Photo No. 367

Data Point 673

Facing West

Description:

Overview of Uplands adjacent to Wetland A600 and Wetland A601 from Data Point 673.



Photo No. 368

Data Point 674

Facing North

Description:

Overview of Wetland A601 from PSS Data Point 674.





Project Name:

Ball Hill Wind Project

Site Location:

Chautauqua County, NY

Project No. 150001

Photo No. 369

Data Point 675

Facing East

Description:

Overview of Wetland A602 from PEM Data Point 675.



Photo No. 370

Data Point 676

Facing East

Description:

Upland Data Point 676 adjacent to Wetland A602.





Project Name:

Ball Hill Wind Project

Site Location:

Chautauqua County, NY

150001

Project No.

Photo No. 371

Data Point 677

Facing West

Description:

PEM Wetland Data Point 677 for Wetland A603.



Photo No. 372

Data Point 678

Facing East

Description:

Overview of Uplands adjacent to Wetland A603 from Data Point 678.





Project Name:

Site Location:

Project No.

Ball Hill Wind Project

Chautauqua County, NY

150001

Photo No. 373

Data Point 680

Facing East

Description:

PEM Wetland Data Point 680 for Wetland A605.



Photo No. 374

Data Point 681

Facing South

Description:

Overview of Uplands adjacent to Wetland A605 from Data Point 681.





Project Name:

Site Location:

Project No.

Ball Hill Wind Project

Chautauqua County, NY

150001

Photo No. 375

Data Point 682

Facing West

Description:

Overview of Wetland A605 from PSS Data Point 682.



Photo No. 376

Data Point 683

Facing East

Description:

Overview of Wetland A606 from PSS Data Point 683.





Project No.

Project Name: Site Location:

Ball Hill Wind Project Chautauqua County, NY 150001

Photo No. 377

Data Point 684

Facing East

Description:

Overview of Uplands adjacent to Wetland A606 from Data Point 684



Photo No. 378

Data Point 685

Facing West / Upstream

Description:

Stream Data Point for Stream A531.





Project Name: Site Location:

Ball Hill Wind Project Chautauqua County, NY

150001

Project No.

Photo No. 379

Data Point 685

Facing East / Downstream

Description:

Stream Data Point for Stream A531.



Photo No. 380

Data Point 685

Facing North / Right Bank to Left Bank

Description:

Stream Data Point for Stream A531.





Project Name:

Site Location:

Project No.

Ball Hill Wind Project

Chautauqua County, NY

150001

Photo No. 381

Data Point 686

Facing West / Upstream

Description:

Stream Data Point for Stream A532



Photo No. 382

Data Point 686

Facing East / Downstream

Description:

Stream Data Point for Stream A532





Project Name:

Site Location:

Project No.

Ball Hill Wind Project

Chautauqua County, NY

150001

Photo No. 383

Data Point 686

Facing North / Right Bank to Left Bank

Description:

Stream Data Point for Stream A532



Photo No. 384

Data Point 687

Facing East

Description:

Overview of Wetland A608 from PEM Data Point 687.





Project Name:

Site Location:

Project No.

Ball Hill Wind Project

Chautauqua County, NY

150001

Photo No. 385

Data Point 688

Facing South

Description:

Overview of Uplands adjacent to Wetland A608 from Data Point 688.



Photo No. 386

Data Point 689

Facing South

Description:

Overview of Wetland A609 from PFO Data Point 689.





Project Name:

Site Location:

Project No.

Ball Hill Wind Project

Chautauqua County, NY

150001

Photo No. 387

Data Point 690

Facing South

Description:

Overview of Uplands adjacent to Wetland A609 from Data Point



Photo No. 388

Data Point 691

Facing West

Description:

Overview of Wetland A610 from PEM Data Point 691.





Project Name:

Site Location:

Project No.

Ball Hill Wind Project

Chautauqua County, NY

150001

Photo No. 389

Data Point 692

Facing East

Description:

Overview of Uplands adjacent to Wetland A610 from Data Point 692



Photo No. 390

Data Point 693

Facing South

Description:

Overview of Wetland A611 from PFO Data Point 693.





Project Name:

Ball Hill Wind Project

Site Location:

Chautauqua County, NY

Project No. 150001

Photo No. 391

Data Point 694

Facing North

Description:

Overview of Uplands adjacent to Wetland A611 from Data Point 694.



Photo No. 392

Data Point 695

Facing East

Description:

Overview of Wetland A613 from PEM Data Point 695.





Project Name:

Site Location:

Project No.

Ball Hill Wind Project

Chautauqua County, NY

150001

Photo No. 393

Data Point 696

Facing North

Description:

Overview of Uplands adjacent to Wetland A613 from Data Point 696.



Photo No. 394

Data Point 697

Facing South

Description:

PFO Wetland Data Point 697 for Wetland A614.





Project Name:

Ball Hill Wind Project

Site Location:

Chautauqua County, NY

Project No. 150001

Photo No. 395

Data Point 698

Facing North

Description:

Overview of Uplands adjacent to Wetland A614 from Data Point 698.



Photo No. 396

Data Point 699

Facing East

Description:

Overview of Wetland A615 from PEM Data Point 699.





Project Name:

Site Location:

Project No.

Ball Hill Wind Project

Chautauqua County, NY

150001

Photo No. 397

Data Point 700

Facing East

Description:

Overview of Uplands adjacent to Wetland A615 from Data Point 700.



Photo No. 398

Data Point 701

Facing West

Description:

Overview of Wetland A616 from PEM Data Point 701.





Project Name:

Ball Hill Wind Project

Site Location:

Chautauqua County, NY

Project No.

150001

Photo No. 399

Data Point 702

Facing South

Description:

Overview of Uplands adjacent to Wetland A616 from Data Point 702.



Photo No. 400

Data Point 703

Facing West

Description:

Overview of Wetland A615 from PSS Data Point 703.





Project Name:

Site Location:

Project No.

Ball Hill Wind Project

Chautauqua County, NY

150001

Photo No. 401

Data Point 704

Facing South

Description:

Overview of Wetland A618 from PFO Data Point 704.



Photo No. 402

Data Point 705

Facing South

Description:

Overview of Wetland A618 from PEM Data Point 705.





Project Name:

Site Location:

Project No.

Ball Hill Wind Project

Chautauqua County, NY

150001

Photo No. 403

Data Point 706

Facing East

Description:

Overview of Uplands adjacent to Wetland A618 from Data Point 706.



Photo No. 404

Data Point 707

Facing West / Upstream

Description:

Stream Data Point for Stream A533.





Project Name:

Ball Hill Wind Project

Site Location:

Chautauqua County, NY

Project No. 150001

Photo No. 405

Data Point 707

Facing East / Downstream

Description:

Stream Data Point for Stream A533.



Photo No. 406

Data Point 707

Facing North / Right Bank to Left Bank

Description:

Stream Data Point for Stream A533.





Project Name:

Ball Hill Wind Project

Site Location:

Chautauqua County, NY

Project No. 150001

Photo No. 407

Data Point 708

Facing North

Description:

PEM Wetland Data Point 708 for Wetland A619.



Photo No. 408

Data Point 709

Facing West

Description:

Overview of Uplands adjacent to Wetland A619 from Data Point 709.





Project Name:

Ball Hill Wind Project

Site Location:

Chautauqua County, NY

Project No. 150001

Photo No. 409

Data Point 710

Facing West

Description:

Overview of Wetland A620 from PEM Data Point 710.



Photo No. 410

Data Point 711

Facing West

Description:

Overview of Uplands adjacent to Wetland A620 from Data Point 711.





Project Name:

Ball Hill Wind Project

Site Location:

Chautauqua County, NY

Project No. 150001

Photo No. 411

Data Point 712

Facing West / Upstream

Description:

Stream Data Point for Stream A534.



Photo No. 412

Data Point 712

Facing East / Downstream

Description:

Stream Data Point for Stream A534.





Project Name:

Ball Hill Wind Project

Site Location:

Chautauqua County, NY

Project No. 150001

Photo No. 413

Data Point 712

Facing North / Right Bank to Left Bank

Description:

Stream Data Point for Stream A534.



Photo No. 414

Data Point 714

Facing West

Description:

PEM Wetland Data Point for Wetland A621.





Project Name:

Site Location:

Project No.

Ball Hill Wind Project

Chautauqua County, NY

150001

Photo No. 415

Data Point 715

Facing South

Description:

Overview of Uplands adjacent to Wetland A621 from Data Point 715.



Photo No. 416

Data Point 716

Facing West

Description:

Overview of Wetland A617 from PSS Data Point 716.





Project Name:

Ball Hill Wind Project

Site Location:

Chautauqua County, NY

Project No. 150001

Photo No. 417

Data Point 717

Facing North

Description:

Overview of Uplands adjacent to Wetland A617 from Data Point 717.



Photo No. 418

Data Point 718

Facing South

Description:

Overview of Wetland A622 from PFO Data Point 718.





Project Name:

Ball Hill Wind Project

Site Location:

Chautauqua County, NY

Project No.

150001

Photo No. 419

Data Point 719

Facing South / Upstream

Description:

Stream Data Point for Stream A535.



Photo No. 420

Data Point 719

Facing North / Downstream

Description:

Stream Data Point for Stream A535.





Project Name:

Site Location:

Project No.

Ball Hill Wind Project

Chautauqua County, NY

150001

Photo No. 421

Data Point 719

Facing West / Right Bank to Left Bank

Description:

Stream Data Point for Stream A535.



Photo No. 422

Data Point 720

Facing West / Upland

Description:

Ditch Data Point for Jurisdictional Ditch A504.





Project Name:

Ball Hill Wind Project

Site Location:

Chautauqua County, NY

Project No. 150001

Photo No. 423

Data Point 720

Facing East / Downstream

Description:

Stream Data Point for Stream A535.



Photo No. 424

Data Point 720

Facing North / Left Bank to Right Bank

Description:

Stream Data Point for Stream A535.





Project Name:

Ball Hill Wind Project

Site Location:

Chautauqua County, NY

Project No. 150001

Photo No. 425

Data Point 721

Facing West

Description:

PEM Wetland Data Point 721 for Wetland A624.



Photo No. 426

Data Point 722

Facing North

Description:

Overview of PSS portion of Wetland A624 from PSS Data Point 722.

