

Project Name:

Ball Hill Wind Project

Site Location:

Chautauqua County, NY

Project No.

150001

Photo No. 427

Data Point 723

Facing West

Description:

Overview of Uplands adjacent to Wetland A624 from Data Point 723.



Photo No. 428

Data Point 724

Facing West

Description:

PEM Wetland Data Point 724 for Wetland A625.





Project Name:

Ball Hill Wind Project

Site Location:

Chautauqua County, NY

Project No.

150001

Photo No. 429

Data Point 725

Facing South

Description:

Overview of Uplands adjacent to Wetland A625 from Data Point 725.



Photo No. 430

Data Point 726

Facing North

Description:

Overview of isolated Wetland A626 from PEM Data Point 726.





Project Name:

Ball Hill Wind Project

Site Location:

Chautauqua County, NY

Project No.

150001

Photo No. 431

Data Point 727

Facing North

Description:

Overview of Uplands adjacent to Wetland A626 from Data Point 727.



Photo No. 432

Data Point 728

Facing North

Description:

Overview of Wetland A627 from PFO Data Point 728.





Project Name:

Ball Hill Wind Project

Site Location:

Chautauqua County, NY

Project No.

150001

Photo No. 433

Data Point 729

Facing West

Description:

Overview of Uplands adjacent to Wetland A627 from Data Point 729.



Photo No. 434

Data Point 730

Facing South

Description:

Overview of wetland A628 from PEM Data Point 730.





Project Name:

Ball Hill Wind Project

Site Location:

Chautauqua County, NY

Project No.

150001

Photo No. 435

Data Point 731

Facing South

Description:

Overview of Uplands adjacent to Wetland A628 from Data Point 731.



Photo No. 436

Data Point 732

Facing East

Description:

Overview of Wetland A629 from PFO Data Point 732.





Project Name:

Ball Hill Wind Project

Site Location:

Chautauqua County, NY

Project No.

150001

Photo No. 437

Data Point 733

Facing East

Description:

Overview of Uplands adjacent to Wetland A629 from Data Point 733.



Photo No. 438

Data Point 734

Facing East

Description:

PEM Wetland Data Point 734 for Wetland A630.





Project Name:

Ball Hill Wind Project

Site Location:

Chautauqua County, NY

Project No.

150001

Photo No. 439

Data Point 738

Facing South

Description:

Overview of Wetland A633 from PSS Data Point 738.



Photo No. 440

Data Point 739

Facing North

Description:

Upland Data Point 739 for Wetland A633.





Project Name:

Photo No. 441

Data Point 740

Facing West

Description:

Point 740.

Ball Hill Wind Project

Site Location:

Chautauqua County, NY

Project No.

150001

Overview of Wetland A634 from PFO Data

Photo No. 442

Data Point 741

Facing West

Description:

Overview of Uplands adjacent to Wetland A634 from Data Point 741.





Project Name:

Ball Hill Wind Project

Site Location:

Chautauqua County, NY

Project No.

150001

Photo No. 443

Data Point 742

Facing West

Description:

PEM Wetland Data Point 742 for Wetland A634.



Photo No. 444

Data Point 743

Facing North

Description:

Overview of Uplands along a snowmobile trail.





Project Name:

Ball Hill Wind Project

Site Location:

Chautauqua County, NY

Project No.

150001

Photo No. 445

Data Point 747

Facing South / Upstream

Description:

Stream Data Point for Stream A537.



Photo No. 446

Data Point 747

Facing North / Downstream

Description:

Stream Data Point for Stream A537.





Project Name:

Ball Hill Wind Project

Site Location:

Chautauqua County, NY

Project No.

150001

Photo No. 447

Data Point 747

Facing West / Right Bank to Left Bank

Description:

Stream Data Point for Stream A537.



Photo No. 448

Data Point 748

Facing East

Description:

Overview of Wetland A635B from PEM Data Point 748.





Project Name:

Ball Hill Wind Project

Site Location:

Chautauqua County, NY

Project No.

150001

Photo No. 449

Data Point 749

Facing South

Description:

Overview of Uplands adjacent to Wetland A635B from Data Point 749.



Photo No. 450

Data Point 750

Facing West / Upstream

Description:

Stream Data Point for Stream A538.





Project Name:

Ball Hill Wind Project

Site Location:

Chautauqua County, NY

Project No.

150001

Photo No. 451

Data Point 750

Facing East / Downstream

Description:

Stream Data Point for Stream A538.



Photo No. 452

Data Point 750

Facing North / Right Bank to Left Bank

Description:

Stream Data Point for Stream A538.





Project Name:

Ball Hill Wind Project

Site Location:

Chautauqua County, NY

Project No.

150001

Photo No. 453

Data Point 751

Facing East

Description:

PEM Data Point 751 for Wetland A636.



Photo No. 454

Data Point 752

Facing South

Description:

Overview of Uplands adjacent to Wetland A636 from Data Point 752.





Project Name:

Ball Hill Wind Project

Site Location:

Chautauqua County, NY

Project No.

150001

Photo No. 455

Data Point 754

Facing South / Upstream

Description:

Ditch Data Point for Jurisdictional Ditch A507.



Photo No. 456

Data Point 754

Facing North / Downstream

Description:

Ditch Data Point for Jurisdictional Ditch A507.





Project Name:

Ball Hill Wind Project

Site Location:

Chautauqua County, NY

Project No.

150001

Photo No. 457

Data Point 754

Facing West / Right Bank to Left Bank

Description:

Ditch Data Point for Jurisdictional Ditch A507.



Photo No. 458

Data Point 755

Facing South

Description:

PEM Data Point 755 for Wetland A587.





Project Name:

Ball Hill Wind Project

Site Location:

Chautauqua County, NY

Project No.

150001

Photo No. 459

Data Point 756

Facing West

Description:

Overview of Uplands adjacent to Wetland A587 from Data Point 756.



Photo No. 460

Data Point 758

Facing South

Description:

Overview of Wetland A638 from PFO Data Point 758.





Project Name:

Ball Hill Wind Project

Site Location:

Chautauqua County, NY

Project No.

150001

Photo No. 461

Data Point 759

Facing North

Description:

Overview of Uplands adjacent to Wetland A638 from Data Point 759.



Photo No. 462

Data Point 760

Facing East / Upstream

Description:

Ditch Data Point for Jurisdictional Ditch A509.





Project Name:

Ball Hill Wind Project

Site Location:

Chautauqua County, NY

Project No.

150001

Photo No. 463

Data Point 760

Facing West / Downstream

Description:

Stream Data Point for Stream A539.



Photo No. 464

Data Point 760

Facing South / Right Bank to Left Bank

Description:

Stream Data Point for Stream A539.





Project Name:

Ball Hill Wind Project

Site Location:

Chautauqua County, NY

Project No.

150001

Photo No. 465

Data Point 761

Facing East / Upstream

Description:

Stream Data Point for Stream A539.



Photo No. 466

Data Point 761

Facing West / Downstream

Description:

Stream Data Point for Stream A539.





Project Name:

Ball Hill Wind Project

Site Location:

Chautauqua County, NY

Project No.

150001

Photo No. 467

Data Point 761

Facing South / Right Bank to Left Bank

Description:

Stream Data Point for Stream A539.



Photo No. 468

Data Point 762

Facing East / Upstream

Description:

Stream Data Point for Stream A540.





Project Name:

Ball Hill Wind Project

Site Location:

Chautauqua County, NY

Project No.

150001

Photo No. 469

Data Point 762

Facing West / Downstream

Description:

Stream Data Point for Stream A540.



Photo No. 470

Data Point 762

Facing South / Right Bank to Left Bank

Description:

Stream Data Point for Stream A540.





Project Name:

Ball Hill Wind Project

Site Location:

Chautauqua County, NY

Project No.

150001

Photo No. 471

Data Point 763

Facing North

Description:

PFO Wetland Data Point for Wetland A639.



Photo No. 472

Data Point 764

Facing North

Description:

Overview of Uplands adjacent to Wetland A639 from Data Point 769.





Project Name:

Ball Hill Wind Project

Site Location:

Chautauqua County, NY

Project No.

150001

Photo No. 473

Data Point 765

Facing East / Upstream

Description:

Stream Data Point for Stream A541.



Photo No. 474

Data Point 765

Facing West / Downstream

Description:

Stream Data Point for Stream A541.





Project Name:

Ball Hill Wind Project

Site Location:

Chautauqua County, NY

Project No.

150001

Photo No. 475

Data Point 765

Facing South / Right Bank to Left Bank

Description:

Stream Data Point for Stream A541.



Photo No. 476

Data Point 766

Facing South / Upstream

Description:

Stream Data Point for Stream A542.





Project Name:

Ball Hill Wind Project

Site Location:

Chautauqua County, NY

Project No.

150001

Photo No. 477

Data Point 766

Facing North / Downstream

Description:

Stream Data Point for Stream A542.



Photo No. 478

Data Point 766

Facing East / Right Bank to Left Bank

Description:

Stream Data Point for Stream A542.





Project Name:

Ball Hill Wind Project

Site Location:

Chautauqua County, NY

Project No.

150001

Photo No. 479

Data Point 767

Facing South / Upstream

Description:

Stream Data Point for Stream A543.



Photo No. 480

Data Point 767

Facing North / Downstream

Description:

Stream Data Point for Stream A543.





Project Name:

Ball Hill Wind Project

Site Location:

Chautauqua County, NY

Project No.

150001

Photo No. 481

Data Point 767

Facing West / Right Bank to Left Bank

Description:

Stream Data Point for Stream A543.




Photo No. 482

Data Point 768

Facing South

Description:

Overview of Wetland A640 from PEM Data Point 768.





Project Name:

Ball Hill Wind Project

Site Location:

Chautauqua County, NY

Project No.

150001

Photo No. 483

Data Point 769

Facing South

Description:

Overview of Uplands adjacent to Wetland A640 from Data Point 769.



Photo No. 484

Data Point 770

Facing South / Upstream

Description:

Stream Data Point for Stream A544.





Project Name:

Ball Hill Wind Project

Site Location:

Chautauqua County, NY

Project No.

150001

Photo No. 485

Data Point 770

Facing North / Downstream

Description:

Stream Data Point for Stream A544.



Photo No. 486

Data Point 770

Facing West / Right Bank to Left Bank

Description:

Stream Data Point for Stream A544.





Project Name:

Ball Hill Wind Project

Site Location:

Chautauqua County, NY

Project No.

150001

Photo No. 487

Data Point 771

Facing South / Upstream

Description:

Stream Data Point for Stream A545.



Photo No. 488

Data Point 771

Facing North / Downstream

Description:

Stream Data Point for Stream A545.





Project Name:

Ball Hill Wind Project

Site Location:

Chautauqua County, NY

Project No.

150001

Photo No. 489

Data Point 771

Facing West / Right to Left Bank

Description:

Stream Data Point for Stream A545.



Photo No. 490

Data Point 773

Facing North

Description:

Overview of Wetland A641 from PEM Data Point 773.





Project Name:


Ball Hill Wind Project

Site Location:

Chautauqua County, NY

Project No.

150001





Project Name:

Ball Hill Wind Project

Site Location:

Chautauqua County, NY

Project No.

150001

Photo No. 493

Data Point 776

Facing South / Upstream

Description:

Ditch Data Point for Jurisdictional Ditch A510.



Photo No. 494

Data Point 776

Facing North / Downstream

Description:

Ditch Data Point for Jurisdictional Ditch A510.





Project Name:

Ball Hill Wind Project

Site Location:

Chautauqua County, NY

Project No.

150001

Photo No. 495

Data Point 776

Facing West / Right Bank to Left Bank

Description:

Ditch Data Point for Jurisdictional Ditch A510.



Photo No. 496

Data Point 777

Facing East

Description:

Overview of Wetland A643 from PEM Data Point 777.





Project Name:

Ball Hill Wind Project

Site Location:

Chautauqua County, NY

Project No.

150001

Photo No. 497

Data Point 778

Facing West

Description:

Overview of Uplands adjacent to Wetland A643 from Data Point 778.



Photo No. 498

Data Point 783

Facing East

Description:

Overview of Wetland A645 from PEM Data Point 773.





Project Name:

Photo No. 499

Data Point 784

Description:

784.

Overview of Uplands adjacent to Wetland A645 from Data Point

Facing East

Ball Hill Wind Project

Site Location:

Chautauqua County, NY

Project No.

150001

Provide 10157

Photo No. 500

Data Point 783A

Facing North / Upstream

Description:

Ditch Data Point for Ditch A600.





Project Name:

Ball Hill Wind Project

Site Location:

Chautauqua County, NY

Project No.

150001

Photo No. 501

Data Point 783A

Facing South / Downstream

Description:

Ditch Data Point for Ditch A600.



Photo No. 502

Data Point 783A

Facing West / Left Bank to Right Bank

Description:

Ditch Data Point for Ditch A600.





Project Name:

Ball Hill Wind Project

Site Location:

Chautauqua County, NY

Project No.

150001

Photo No. 503

Data Point 784A

Facing West

Description:

PSS Wetland Data Point for Wetland A646.



Photo No. 504

Data Point 785A

Facing East

Description:

Overview of Wetland A646 from PEM Data Point 785.





Project Name:

Ball Hill Wind Project

Site Location:

Chautauqua County, NY

Project No.

150001





Project Name:

Ball Hill Wind Project

Site Location:

Chautauqua County, NY

Project No.

150001

Photo No. 507

Data Point 792

Facing West

Description:

Overview of Uplands adjacent to Wetland A647 from Data Point 792.



Photo No. 508

Data Point 794

Facing East / Upstream

Description:

Stream Data Point for Stream A700.





Project Name:

Ball Hill Wind Project

Site Location:

Chautauqua County, NY

Project No.

150001

Photo No. 509

Data Point 794

Facing West / Downstream

Description:

Stream Data Point for Stream A700.



Photo No. 510

Data Point 794

Facing South / Right Bank to Left Bank

Description:

Stream Data Point for Stream A700.





Project Name:

Ball Hill Wind Project

Site Location:

Chautauqua County, NY

Project No.

150001

Photo No. 511

Data Point 796

Facing West

Description:

Overview of Wetland A643 from PEM Data Point 796.



Photo No. 512

Data Point 797

Facing North

Description:

Overview of Wetland A648 from PEM Data Point 797.





Project Name:

Ball Hill Wind Project

Site Location:

Chautauqua County, NY

Project No.

150001

Photo No. 513

Data Point 798

Facing West

Description:

Upland Dat Point 798 adjacent to Wetland A648 and Wetland A649.



Photo No. 514

Data Point 799

Facing South

Description:

Overview of Wetland A649 from PEM Data Point 799.





Project Name:

Ball Hill Wind Project

Site Location:

Chautauqua County, NY

Project No.

150001

Photo No. 515

Data Point 800

Facing East / Upstream

Description:

Ditch Data Point for Ditch A607.



Photo No. 516

Data Point 800

Facing West / Downstream

Description:

Ditch Data Point for Ditch A607.





Project Name:

Ball Hill Wind Project

Site Location:

Chautauqua County, NY

Project No.

150001

Photo No. 517

Data Point 800

Facing South / Right Bank to Left Bank

Description:

Ditch Data Point for Ditch A607.



Photo No. 518

Data Point 801

Facing South / Upstream

Description:

Ditch Data Point for Ditch A608.





Project Name:

Ball Hill Wind Project

Site Location:

Chautauqua County, NY

Project No.

150001

Photo No. 519

Data Point 801

Facing North / Downstream

Description:

Ditch Data Point for Ditch A608.



Photo No. 520

Data Point 801

Facing East / Left Bank to Right Bank

Description:

Ditch Data Point for Ditch A608.





Project Name:

Ball Hill Wind Project

Site Location:

Chautauqua County, NY

Project No.

150001

Photo No. 521

Data Point 802

Facing South

Description:

PEM Wetland Data Point 802 for Wetland A650.



Photo No. 522

Data Point 803

Facing North

Description:

Overview of Wetland A651 from PEM Data Point 803.





Project Name:

Ball Hill Wind Project

Site Location:

Chautauqua County, NY

Project No.

150001

Photo No. 523

Data Point 804

Facing West

Description:

Overview of Uplands adjacent to Wetland A650 and Wetland A651.



Photo No. 524

Data Point 805

Facing East / Upstream

Description:

Ditch Data Point for Ditch A609.





Project Name:

Ball Hill Wind Project

Photo No. 525

Data Point 805

Facing West / Downstream

Description:

Ditch Data Point for Ditch A609.



Site Location:

Chautauqua County, NY

Photo No. 526

Data Point 805

Facing North / Left Bank to Right Bank

Description:

Ditch Data Point for Ditch A609.



Project No.

150001



Project Name:

Ball Hill Wind Project

Site Location:

Chautauqua County, NY

Project No.

150001

Photo No. 527

Data Point 806

Facing North

Description:

Overview of Wetland A652 from PEM Data Point 806.



Photo No. 528

Data Point 807

Facing West

Description:

Overview of Uplands adjacent to Wetland A652 from Data Point 807.





Project Name:


Ball Hill Wind Project

Site Location:

Chautauqua County, NY

Project No.

150001





Project Name:

Ball Hill Wind Project

Site Location:

Chautauqua County, NY

Project No.

150001

Photo No. 531 Facing West **Description:** Overview of PEM portion of Wetland A643 Photo No. 532 Facing West **Description:** Overview of PEM portion of Wetland A643 located within active hay field