

Burk's Falls East Solar Project

Natural Heritage Site Investigations Report August 15, 2011



Northland Power Inc. on behalf of Northland Power Solar Burk's Falls East Toronto, Ontario

Natural Heritage Site Investigation Report

Burk's Falls East Solar Project

H334844-0000-07-124-0157 Rev. 1 August 15, 2011

Disclaimer

This report has been prepared by or on behalf of Northland Power Inc. for submission to the Ontario Ministry of the Environment as part of the Renewable Energy Approval process. The content of this report is not intended for the use of, nor is it intended to be relied upon by, any other person. Neither Northland Power Inc. nor any of its directors, officers, employees, agents or consultants has any liability whatsoever for any loss, damage or injury suffered by any third party arising out of, or in connection with, their use of this report.



Project Report


August 15, 2011

Northland Power Inc. Burk's Falls East Solar Project

Natural Heritage Site Investigations Report

Table of Contents

1.	Intro	duction		5
	1.1	Project Des	cription	
	1.2		Requirements	
2.	Sumn	nary of Resu	Its of Natural Heritage Records Review	6
3.	Site I	nvestigation	Methodology	9
	3.1	Hatch Site V	/isits	9
	3	.1.1 Site li	nvestigation 1	9
		3.1.1.1	Date, Time and Duration of Site Investigation	9
		3.1.1.2	Weather Conditions During Site Investigation	
		3.1.1.3	Name and Qualifications of Person Conducting Site Investigation	
	3	.1.2 Site li	nvestigation 2	
		3.1.2.1	Date, Time and Duration of Site Investigation	
		3.1.2.2	Weather Conditions During Site Investigation	
	_	3.1.2.3	Name and Qualifications of Person Conducting Site Investigation	
	3		nvestigation 3	
		3.1.3.1	Date, Time and Duration of Site Investigation	
		3.1.3.2	Weather Conditions During Site Investigation	
	n	3.1.3.3	Name and Qualifications of Person Conducting Site Investigation	
			y Methods	
	3.2		ource Solutions Inc. Site Visit	
			Time and Duration of Site Investigation	
			her Conditions during Site Investigation	
4.	Resul	ts of Site Inv	estigation	
	4.1	General Site	e Description	
	4.2		Observations	
	4		dland Communities	
	-		and Communities	
	4	.2.3 Othe	r Vegetation Communities	
	4.3	Wildlife Ob	servations	
	4	.3.1 Wild	life Habitat	
		4.3.1.1	Habitats of Seasonal Concentrations of Animals	
		4.3.1.2	Rare Vegetation Communities or Specialized Habitat for Wildlife	
		4.3.1.3	Habitat of Species of Conservation Concern	
		4.3.1.4	Animal Movement Corridors	





	4.4	Endangered and Threatened Species	32
5.	Concl	usions	34
6.	Refere	ences	35
	pendix pendix		





List of Tables

Table 2.1	Summary of Records Review Determinations	. 6
Table 4.1	Vegetation Species Observed on the Project Location	
Table 4.2	Wildlife Species Observed on the Project Location	24
Table 5.1	Corrections to Records Review Report	35

List of Figures

Figure 1.1	Project Location and Natural Heritage Features	7
Figure 4.1	Photograph of the Agricultural Fields Along the	
	Northwest Portion of the Project Location	13
Figure 4.2	Ecological Land Classification	15
Figure 4.3	View of the Mixed Forest Vegetation Community	20
Figure 4.4	View of the Coniferous Forest Community	21
Figure 4.5	View of the Coniferous Plantation Community	22
Figure 4.6	View of the Hedgerow Community on the Eastern Boundary of the Project Location	23
Figure 4.7	View of the Watercourse Crossing the Project Location	27
Figure 4.8	View of the Rock Pile on the Project Location	29
Figure 4.9	View of the Sandy Area Located Immediately Adjacent to the Project Location	33
Figure 4.10	View of the Potential Eastern Hog-nosed Snake	
	Habitat within 120 m of the Project Location	34





Blank back





1. Introduction

1.1 **Project Description**

Northland Power Solar Burk's Falls East L.P. (hereinafter referred to as "Northland") is proposing to develop a 10-megawatt (MW) solar photovoltaic project titled Burk's Falls East Solar Project (hereinafter referred to as the "Project"). The Project will be located on approximately 40 hectares (ha) of land, located on Chetwynd Road in the single tier Municipality of Armour Township (Figure 1.1).

1.2 Legislative Requirements

Ontario Regulation (O. Reg.) 359/09 – *Renewable Energy Approvals Under Part V.0.1 of the Act,* (herein referred to as the "REA Regulation") made under the *Environmental Protection Act* identifies the Renewable Energy Approval (REA) requirements for renewable energy projects in Ontario. Per Section 4 of the REA Regulation, ground mounted solar facilities with a name plate capacity greater than 10 kilowatts (kW) are classified as Class 3 solar facilities and require a REA.

Section 26 of the REA Regulation requires proponents of Class 3 solar projects to undertake a natural heritage site investigation for the purpose of determining

- a) whether the results of the analysis summarized in the Natural Heritage Records Review report prepared under subsection 25 (3) are correct or require correction, and identifying any required corrections
- b) whether any additional natural features exist, other than those that were identified in the Natural Heritage Records Review report prepared under subsection 25 (3)
- c) the boundaries, located within 120 m of the project location, of any natural feature that was identified in the records review or the site investigation
- d) the distance from the project location to the boundaries determined under clause (c).

Natural Features are defined in Section 1.1 of the REA Regulation to be all or part of

- a) an area of natural and scientific interest (ANSI) (earth science)
- b) an ANSI (life science)
- c) a coastal wetland
- d) a northern wetland
- e) a southern wetland
- f) a valleyland
- g) a wildlife habitat, or
- h) a woodland.



In respect of woodlands and valleylands, Section 1 (1) of O. Reg. 359/09 requires that these features be located south and east of the Canadian Shield as shown in Figure 1 in the Provincial Policy Statement issued under Section 3 of the *Planning Act*. This figure shows that the proposed Project is located on the Canadian Shield, and therefore valleylands and woodlands as defined by O. Reg. 359/09 cannot be located on the Project location.

Subsection 3 of Section 26 of the REA Regulation requires the proponent to prepare a report setting out the following:

- 1. A summary of any corrections to the report prepared under subsection 25 (3) and the determinations made as a result of conducting the site investigations under subsection (1).
- 2. Information relating to each natural feature identified in the records review and in the site investigations, including the type, attributes, composition and function of the feature.
- 3. A map showing
 - i. the boundaries mentioned in clause (1) (c)
 - ii. the location and type of each natural feature identified in relation to the project location, and
 - iii. the distance mentioned in clause (1) (d).
- 4. The dates and times of the beginning and completion of the site investigation.
- 5. The duration of the site investigation.
- 6. The weather conditions during the site investigation.
- 7. A summary of methods used to make observations for the purposes of the site investigation.
- 8. The name and qualifications of any person conducting the site investigation.
- 9. Field notes kept by the person conducting the site investigation.

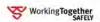
This Natural Heritage Site Investigation Report has been prepared to meet these requirements.

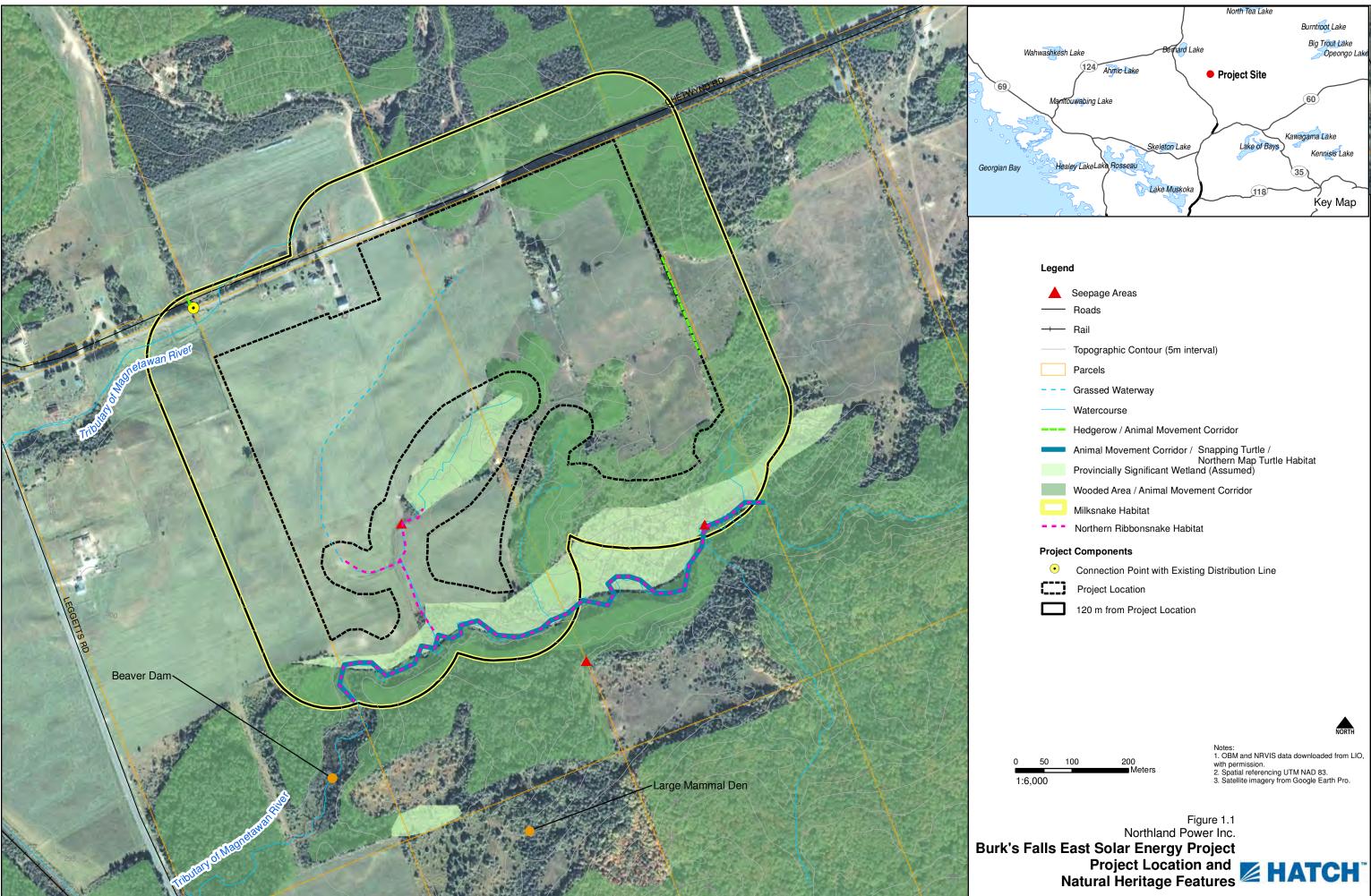
2. Summary of Results of Natural Heritage Records Review

Table 2.1 summarizes the results of the Natural Heritage Records Review Report (Hatch Ltd., 2010a).

Table 2.1 Summary of Records Review Determinations

Determination to be Made	Yes/No	Description
Is the Project in a natural feature?	Yes	A deer wintering area, a type of wildlife
		habitat, is present on the Project location.
Is the Project within 50 m of an ANSI (earth	No	The nearest earth science ANSI is located
science)?		several kilometres from the Project
		location.
Is the Project within 120 m of a natural	Yes	Wetlands and deer wintering area, a type
feature that is not an ANSI (earth science)?		of wildlife habitat, are present on and
		within 120 m of the Project location.





	Seepage Areas
_	Roads
	Rail
	Topographic Contour (5m interval)
	Parcels
-	Grassed Waterway
	Watercourse
	Hedgerow / Animal Movement Corridor
	Animal Movement Corridor / Snapping Turtle /
	Northern Map Turtle Habitat Provincially Significant Wetland (Assumed)
	Wooded Area / Animal Movement Corridor
	Milksnake Habitat
-	Northern Ribbonsnake Habitat
jec	t Components
•	Connection Point with Existing Distribution Line
]	Project Location
	120 m from Project Location



Back



3. Site Investigation Methodology

3.1 Hatch Site Visits

3.1.1 Site Investigation 1

- 3.1.1.1 Date, Time and Duration of Site Investigation
 - Date: June 5, 2010
 - Start Time: 0900 hours
 - Duration: approximately 6 hours

3.1.1.2 Weather Conditions During Site Investigation

- Temperature: 17°C
- Beaufort Wind: 4 to 5
- Cloud Cover: 100%

3.1.1.3 Name and Qualifications of Person Conducting Site Investigation The site investigation was completed by Martine Esraelian.

Martine Esraelian, B.Sc. is an Environmental Scientist specializing in species at risk and terrestrial ecosystems. She has a B.Sc. from Trent University where she specialized in Conservation Biology and Ecological Management and an Ecosystem Management Technician diploma from Sir Sandford Fleming College. During her time at Trent University, she completed a 1-yr internship with the MNR which involved developing a genetic-based protocol for the extraction of DNA from unknown turtle eggshells to assist with species identification. The project entailed extensive molecular genetics research and intensive lab work to develop a protocol able to supplement existing conservation management practices.

She offers expertise across the full breadth of the field from environmental assessments and technical analysis of environmental data to conservation management, corporate and government consulting, and community outreach. Martine has liaised with all levels of government, the community, and a portfolio of clients that includes consulting firms, planners, and high-profile developers. She has both technical and hands-on experience conducting site investigations (terrestrial and aquatic), evaluations of significance, environmental and agricultural impact studies, constraint analyses, water quality and soil assessments, species at risk, wildlife management and fisheries studies to meet regulatory requirements.

Martine has a wide range of field experience related to terrestrial and aquatic ecosystems and species at risk. She has conducted reptile and amphibian surveys, small-mammal trapping, benthic invertebrate monitoring and fisheries inventories (seine netting and electrofishing). She has conducted detailed natural areas inventories which involve species identification of flora and fauna, vegetation community mapping, identifying rare vegetation communities and significant wildlife habitats.





Martine has project management and fieldwork experience for a number of species at risk monitoring projects. Some of the species she has been involved with include: fowler's toad, eastern massasauga rattlesnake, gray ratsnake, queensnake, eastern ribbonsnake, milksnake, blanding's turtle, map turtle, spotted turtle, snapping turtle, Jefferson salamander, northern dusky and mountain alleghany dusky salamander, butternut, flowering dogwood, swamp rose mallow and spoon-leaved moss.

Martine is a certified Butternut Health Assessor (BHA) and also holds a certificate in the Ecological Land Classification (ELC) system.

3.1.2 Site Investigation 2

3.1.2.1 Date, Time and Duration of Site Investigation

- Date: October 7, 2010
- Start Time: 0900 hours
- Duration: approximately 4.5 hours

3.1.2.2 Weather Conditions During Site Investigation

- Temperature: 10°C
- Beaufort Wind: 1 to 3
- Cloud Cover: 0%

3.1.2.3 Name and Qualifications of Person Conducting Site Investigation The site investigation was completed by Sean K. Male.

Sean K. Male, M.Sc. is a Terrestrial Ecologist specializing in assessments of terrestrial habitat, flora and fauna. Sean received his Bachelors of Science (Honours) in Biology from Queen's University, where he completed his Honour's thesis under Dr. Raleigh J. Robertson, studying the impacts of nestbox density in Tree Swallows (*Tachycineta bicolor*) on nest-building behaviour. He then completed a Master's of Science degree in the Watershed Ecosystem Graduate Program at Trent University under Dr. Erica Nol. Sean's thesis focussed on examining the impacts of a Canadian diamond mine on a population of breeding passerines. For his thesis, Sean spent two summers in the Canadian arctic studying populations of Lapland Longspurs (*Calcarius lapponicus*) around the Ekati Diamond Mine, located 300 km northeast of Yellowknife. While at Trent, Sean participated in the Northern Saw-whet Owl (*Aegoius acadicus*) Migration Banding Project at the Oliver Centre. Following his time at Trent, Sean participated in the Landscape Monitoring Program, participating in a study of the impacts of woodlot size on breeding birds.

Sean joined Hatch as a Terrestrial Ecologist in 2006. Since joining Hatch, Sean has participated in several environmental assessments for hydro and wind power developments. He has developed and implemented baseline monitoring and impact assessment programs for both terrestrial wildlife and plant communities, including detailed bird and bat studies for several wind power developments, including the proposed 100-MW Coldwell Wind Power Development near Marathon, Ontario, a proposed 20-MW facility near Port Dover, Ontario, and a proposed 110-MW wind facility in southwestern Ontario. Sean has also conducted terrestrial and wetland vegetation surveys for several





proposed hydropower projects totalling over 40 MW in southern and northern Ontario and has participated in fisheries surveys for several of these projects.

3.1.3 Site Investigation 3

- 3.1.3.1 Date, Time and Duration of Site Investigation
 - Date: November 19, 2010
 - Start Time: 0923 hours
 - Duration: approximately 3 hours
- 3.1.3.2 Weather Conditions During Site Investigation
 - Temperature: -4°C
 - Beaufort Wind: 0
 - Cloud Cover: 10%

3.1.3.3 Name and Qualifications of Person Conducting Site Investigation The site investigation was completed by Sean K. Male. His qualifications are identified within

The site investigation was completed by Sean K. Male. His qualifications are identified Section 3.1.2.3

3.1.4 Survey Methods

The vast majority of the Project location and lands within 120 m were searched by the observer. The majority of these areas were searched on foot in order to document natural features. Areas that were not searched on foot were those portions of the lands within 120 m that were visible from the edge of the Project location, thereby not requiring actual entry onto the area. Only portions of the woodlands (between 90 and 120 m from the Project location) identified within 120 m north of Chetwynd Road were not searched by the observer as access was not obtained from the landowners. However, characteristics of these features were determined from observations of the woodlands < 90 m from the Project location and interpretation of aerial photography such that any natural features potentially occurring within these areas have been accounted for.

Photographs of the site were taken. Observations of wildlife, vegetation, or natural features were noted.

A copy of the field notes kept by the observer is provided in Appendix A.

3.2 Natural Resource Solutions Inc. Site Visit

Natural Resource Solutions Inc. (NRSI) conducted a site investigation in order to determine boundaries and evaluate significance of wetland communities. Names, qualifications and survey methodologies are identified within their report provided in Appendix B.

3.2.1 Date, Time and Duration of Site Investigation

- Date: August 6, 2010
- Start Time: 0830 hours





• Duration: 8 hours

3.2.2 Weather Conditions during Site Investigation

- Temperature: 20°C, rising to a high of 28°C
- Beaufort Wind: 0 to 2 (0 to 11 km/h)
- Cloud Cover: 15 to 40%

4. **Results of Site Investigation**

4.1 General Site Description

The Project location is characterized by its rolling topography and mix of upland and lowland vegetation communities. The Project location consists of a mix of poorly drained and well drained sandy loam and loamy sand soils. The majority of the Project location is used for agricultural purposes including an active livestock (i.e., cattle) operation. The agricultural fields are used as cattle pasture and for the production of hay. The areas that are not in agricultural production are comprised of woodlands. A photograph of the meadow component of Project location is shown in Figure 4.1.

4.2 Vegetation Observations

Natural vegetation communities have been identified on and within 120 m of the Project location and include woodlands and an unevaluated wetland. A discussion of these vegetation communities is provided below. A map of the vegetation communities on and within 120 m of the Project location is provided in Figure 4.2.

The vegetation species observed on and within 120 m of the Project location are listed in Table 4.1







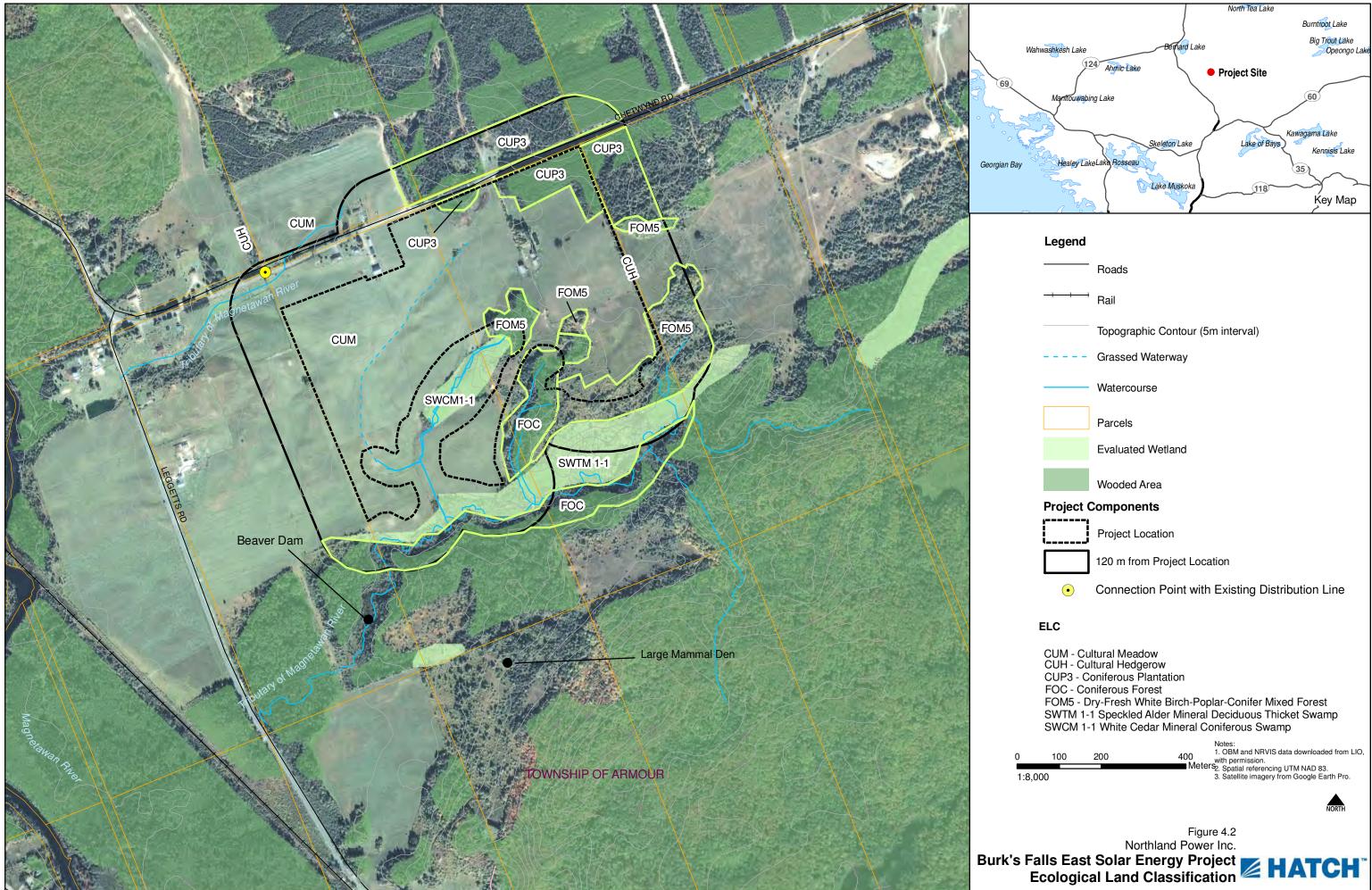
Figure 4.1 Photograph of the Agricultural Fields Along the Northwest Portion of the Project Location





Blank back





P:\NORTHLAND\333751\DATABASES\334844\GIS\BurksFallsE\Burks FallsE_EcologcialLandClassification.mxd

Logona	
	Roads
	Rail
	Topographic Contour (5m interval)
	Grassed Waterway
	Watercourse
	Parcels
	Evaluated Wetland
	Wooded Area
Project (Components
[]	Project Location
	120 m from Project Location
•	Connection Point with Existing Distribution Line

0	100	200	Notes: 400 1. OBM and NRVIS data downloaded from LIO, with permission. Meter S2. Spatial referencing UTM NAD 83.
1:8.0	00		3. Satellite imagery from Google Earth Pro.
1.0,0	00		



Blank back





Туре	Scientific Name	Common Names	Global Rank (GRank)	Provincial (SRank)	
Tree	Abies balsamea	Balsam Fir	G5	S5	
Tree	Betula alleghaniensis	Yellow Birch	G5	S5	
Tree	Betula papyrifera	White Birch	G5	S5	
Tree	Larix laricina	Tamarack	G5	S5	
Tree	Picea glauca	White Spruce	G5	S5	
Tree	Pinus resinosa	Red Pine	G5	S5	
Tree	Populus grandidentata	Largetooth Aspen	G5	S5	
Tree	Populus tremuloides	Trembling Aspen	G5	S5	
Tree	Prunus serotina	Black Cherry	G5	S5	
Tree	Thuja occidentalis	Eastern White Cedar	G5	S5	
Tree	Tsuga canadensis	Eastern Hemlock	G4G5	S5	
Tree	Ulmus americana	White Elm	G5?	S5	
Shrub	Alnus incana ssp. rugosa	Speckled Alder	G5	S5	
Shrub	Cornus canadensis	Bunchberry	G5	S5	
Shrub	Prunus pensylvanica	Pin Cherry	G5	\$5	
Shrub	Ribes cynosbati	Prickly Gooseberry	G5	\$5	
Shrub	Spiraea alba	Narrow-leaved	G5	\$5	
0		Meadowsweet	Co	00	
Shrub	Cornus sp	Dogwood Species			
Shrub	Rosa sp	Rose Species			
Shrub	Rubus sp	Raspberry Species			
Shrub	Salix sp	Willow Species			
Herb	Typha latifolia	Broad-leaved Cattail	G5	S5	
Herb	Achillea millefolium	Common Yarrow	G5T5?	SNA	
Herb	Apocynum androsaemifolium	Spreading Dogbane	G5	S5	
Herb	Aralia nudicaulis	Wild Sarsaparilla	G5	\$5	
Herb	Asclepias syriaca	Common Milkweed	G5	S5	
Herb	Chrysanthemum leucanthemum	Ox-eye Daisy	GNR	SNA	
Herb	Cirsium vulgare	Bull Thistle	GNR	SNA	
	Coptis trifolia ssp.	Goldthread			
Herb	groenlandica	Goldinread	G5	S5	
Herb	Fragaria virginiana	Common Strawberry	G5	S5	
Herb	Galium triflorum	Fragrant Bedstraw	G5	S5	
Herb	Geranium robertianum	Herb Robert	G5	SNA	
Herb	Hieracium aurantiacum	Orange Hawkweed	GNR	SNA	
Herb	Hieracium piloselloides	Glaucous King Devil	GNR	SNA	
Herb	Impatiens capensis	Jewelweed	G5	S5	
Herb	Lemna minor	Lesser Duckweed	G5	S5	
Herb	Lepidium campestre	Field Peppergrass	GNR	SNA	
Herb	Malva neglecta	Cheeses	GNR	SNA	
Herb	Plantago major	Common Plantain	G5	SNA	
Herb	Potentilla recta	Rough-fruited Cinquefoil	GNR	SNA	
Herb	Ranunculus acris	Tall Buttercup	G5	SNA	
Herb	Rumex crispus	Curly Dock	GNR	SNA	

 Table 4.1
 Vegetation Species Observed on the Project Location





Туре	Scientific Name	Common Names	Global Rank (GRank)	Provincial (SRank)	
Herb	Sagittaria latifolia	Common Arrowhead	G5	S5	
Herb	Silene latifolia	Bladder Campion	GNR	SNA	
Herb	Tiarella cordifolia	Foamflower	G5	S5	
Herb	Trientalis borealis	Starflower	G5	S5	
Herb	Trifolium pratense	Red Clover	GNR	SNA	
Herb	Trifolium repens	White Clover	GNR	SNA	
Herb	Lotus corniculatus	Bird's-foot Trefoil	GNR	SNA	
Herb	Aster sp	Aster Species			
Herb	Geum sp	Avens Species			
Herb	Solidago sp	Goldenrod Species			
Herb	Taraxacum sp	Dandelion Species			
Herb	Trillium sp	Trillium Species			
Herb	Urtica sp	Nettle Species			
Herb	Viola sp	Violet Species			
Vine	Clematis virginiana	Virgin's Bower	G5	S5	
Vine	Vicia cracca	Cow Vetch	GNR	SNA	
Woody	Vitis riparia	Riverbank Grape	G5	S5	
Vine					
Graminoid	Phalaris arundinacea	Reed Canary Grass	G5	S5	
Graminoid	Beckmannia syzigachne	American Slough Grass	G5	S4	
Graminoid	Glyceria canadensis	Rattlesnake Manna	G5	S4S5	
	,	Grass			
Graminoid	Glyceria maxima	Tall Manna Grass	GNR	SNA	
Graminoid	Poaceae	Grass Species			
Sedge	Carex bebbii	Bebb's Sedge	G5	S5	
Sedge	Carex crinita	Fringed Sedge	G5	S5	
Sedge	Carex diandra	Lesser Panicled Sedge	G5	S5	
Sedge	Carex intumescens	Bladder Sedge	G5	S5	
Sedge	Carex lacustris	Lakebank Sedge	G5	S5	
Sedge	Carex stipata	Awl-fruited Sedge	G5	S5	
Sedge	Scirpus cyperinus	Wool Grass	G5	S5	
Sedge	Scirpus microcarpus	Small-fruited Bulrush	G5	S5	
Sedge	Cyperaceae spp	Sedge Species			
Rush	Juncus effusus ssp. solutus	Soft Rush	G5	S5	
Rush	Juncus sp.	Rush Species			
Fern	Equisetum arvense	Field Horsetail	G5	S5	
Fern	Gymnocarpium dryopteris	Common Oak Fern	G5	S5	
Fern	Onoclea sensibilis	Sensitive Fern	G5	S5	
Fern	Equisetum sp	Horsetail Species			
Fern	Dryopteridaceae spp	Fern Species			





Тур	e Scientific Name	Common Names	Global Rank	Provincial
A			(GRank)	(SRank)
,	ms/Definitions			
Global				
G5 –	Very common (demonstrably secure	under present conditions)		
GNR -	Denotes that the species does not ha	ve a Global Ranking		
Τ-	Denotes that the rank applies to a su	bspecies or variety.		
Q –	Denotes that the taxonomic status of	the species, subspecies, or v	ariety is questic	onable.
Provinc	cial			
S5 –	Secure (Common, widespread, and a	abundant in the nation or sta	te/province)	
S4 –	Apparently Secure (Uncommon but	not rare; some cause for long	g-term concern	due to
	declines or other factors)			
SNA –	Not Applicable (A conservation statu	is rank is not applicable beca	ause the species	is not a
	suitable target for conservation activi	ties)		
NAR –	Not at Risk			

4.2.1 Woodland Communities

Several woodland communities are present on and within 120 m of the Project location. These locations are shown in Figure 1.1.

A description of these woodland vegetation communities on or within 120 m of the Project location is provided below. Location of forest communities are shown in Figure 4.3.

Dry-Fresh White Birch-Poplar-Conifer Mixed Forest Community (FOM5)

This forest community is found in scattered locations on and within 120 m of the Project location. Most of this forest community is young to middle-aged, representing an early successional woodland community. The tree species observed included trembling aspen, balsam fir, white spruce, white birch, largetooth aspen, American elm and black cherry. Some of the ground cover vegetation observed included foamflower, Canada mayflower, wild sarsaparilla and cheeses. Areas with open canopies and recent disturbance were dominated by trembling aspen. Ground cover vegetation observed within the open areas included a mix of upland and wet meadow species. Some of the upland vegetation observed included common yarrow, red clover, tall buttercup, orange hawkweed, common strawberry, cow vetch, ox-eye daisy, common milkweed, prickly gooseberry, goldenrod sp., raspberry sp., and aster species. The wet meadow vegetation included grass sp., horsetail sp., sedge spp. and fern species. A photograph showing a portion of the mixed forest community is provided in Figure 4.3.







Figure 4.3 View of the Mixed Forest Vegetation Community

Coniferous Forest Communities (FOC)

This vegetation community was found within the woodland along the southern boundary of the Project location and generally followed a portion of the length of the unevaluated wetland and Tributary A. The dominant species included balsam fir and white spruce. White birch and trembling aspen were also observed but to a much lesser extent. The canopy floor was very stony with several large boulders observed. Ground cover vegetation and species richness was very low. The dominant herb species observed was Canada mayflower. A photograph of the coniferous forest community is provided in Figure 4.4.







Figure 4.4 View of the Coniferous Forest Community

Coniferous Plantation (CUP3)

This vegetation community was found on and within 120 m of the northeast corner of the Project location. The dominant species was red pine, with white pine also commonly planted. White Spruce was occasional in the understorey. Forest openings were populated with raspberry, alders, and maple saplings. Ground cover vegetation and species richness was very low. A photograph of this vegetation community is provided in Figure 4.5.

4.2.2 Wetland Communities

The LIO mapping identified an unevaluated wetland that follows the length of a tributary of the Magnetawan River which flows east to west within 120 m south of the Project location. The site visit confirmed the presence of this wetland and determined that it extends beyond the area shown on the LIO mapping. The wetland communities are described further in Appendix B.







Figure 4.5 View of the Coniferous Plantation Community

4.2.3 Other Vegetation Communities

Beyond woodland and wetland communities described above, two other cultural vegetation communities were recorded on and within 120 m of the Project location. These communities are discussed further below.

Cultural Meadow (CUM)

Several large areas of cultural meadow were identified on and within 120 m of the Project location during the site investigation. These areas have been maintained in a cultural meadow state as a result of agricultural use (i.e., lands actively used for production of hay/pasture of livestock).

The communities typically consist of grassland areas of mixed species, interspersed with common weedy vegetation of active farmlands, including such species as clover, asters, milkweed, and yarrow. A view of the cultural meadow community on the Project location is provided in Figure 4.1.

During the 2010 growing season, all fields on the Project location were ploughed. During site investigations conducted in the fall, no vegetation was visible on these fields.

Cultural Hedgerow (CUH)

There are two hedgerow communities present on and within 120 m of the Project location. Hedgerow communities are commonly found in agricultural landscapes separating various fields. There is one hedgerow community located along the eastern boundary of the Project location, and another within 120 m of the northwest corner of the Project location.

The hedgerow community along the eastern boundary consists of a mix of young to mid-aged trees, commonly poplar and pine trees, in the northern portion of the hedgerow to a depth of a single tree,





with scattered saplings and shrubs (such as dogwood) within the southern portion of the hedgerow. A view of a portion of the northern portion of the hedgerow community is provided in Figure 4.6.



Figure 4.6 View of the Hedgerow Community on the Eastern Boundary of the Project Location

The hedgerow community within 120 m of the northwest corner of the Project location is composed of mid-aged to mature trees, in similar composition to the hedgerow described on the eastern boundary of the Project location. This hedgerow is more continuous than that of the eastern boundary of the Project location, and in the southern end consists of trees to a depth of 2 to 3 tree widths (approximately 20 m).

4.3 Wildlife Observations

Wildlife species observed on the Project location during the time of the site investigation are listed in Table 4.2. In addition to the wildlife species observed, it is expected that other wildlife species occur on the Project location.





		Rank		At Risk Status	
Common Name	Scientific Name	Global (GRank)	Provincial (SRank)	COSEWIC	SARO
Mammals					
Moose	Alces alces	G5	S5	-	-
White-tailed Deer	Odocoileus virginianus	G5	S5	-	-
Racoon	Procyon lotor	G5	S5	-	-
Coyote	Canis latrans	G5	S5	-	-
Red fox	Vulpes vulpes	G5	S5	-	-
Eastern Cottontail	Sylvilagus floridanus	G5	S5	-	-
Eastern Chipmunk	Tamias striatus	G5	S5	-	-
Beaver	Castor canadensis	G5	S5	-	-
Birds	·		•		
Canada Goose	Branta candensis	G5	S5	-	-
American Bittern	Botaurus lentiginosus	G4	S4B	-	-
Turkey Vulture	Cathartes aura	G5	S5B	-	-
Ruffed Grouse	Bonasa umbellus	G5	S4	-	-
American Crow	Corvus brachyrhynchos	G5	S5B	-	-
Common Raven	Corvus corax	G5	S5	-	-
Tree Swallow	Tachycineta bicolour	G5	S4B	-	-
Barn Swallow	Hirundo rustica	G5	S4B	-	-
Northern Flicker	Colaptes auratus	G5	S4B	-	-
Hairy Woodpecker	Picoides villosus	G5	S5	-	-
Red-breasted	Sitta candensis	G5	S5	-	-
Nuthatch					
White-breasted	Sitta carolinensis	G5	S5	-	-
Nuthatch					
American Robin	Turdus migratorius	G5	S5B	-	-
Black-capped	Poecile atricapillus	G5	S5	-	-
Chickadee					
Common	Geothlypis trichas	G5	S5B	-	-
Yellowthroat					
American	Carduelis tristis	G5	S5	-	-
Goldfinch					
Bobolink	Dolichonyx oryzivorus	G5	S4B	THR	-
Dark-eyed Junco	Junco hyemalis	G5	S5B	-	-
American Tree	Spizella arborea	G5	S4B	-	-
Sparrow					
Savannah Sparrow	Passerculus sandwichensis	G5	S4B	-	-
Amphibians			_	rr	
Spring Peeper	Pseudacris crucifer	G5	S5	-	-
Leopard Frog	Rana pipiens	G5	S5	-	-
American Toad	Bufo americanus	G5	S5	-	-
Wood Frog	Rana sylvatica	G5	S5	-	-

Table 4.2Wildlife Species Observed on the Project Location





Common Name		Scientific Name	Rank		At Risk Status		
			Global	Provincial	COSEWIC	SARO	
			(GRank)	(SRank)			
Acron	yms/Definition	s					
Globa	d l						
G5 – Very common (demonstrably secure under present conditions)							
G4 - Apparently Secure (Uncommon but not rare)							
Τ –	Denotes that the rank applies to a subspecies or variety.						
Provin	ncial						
S5 –	Secure (Common, widespread, and abundant in the nation or state/province)						
S4 –	Apparently Se	parently Secure (Uncommon but not rare; some cause for long-term concern due to					
	declines or ot	eclines or other factors)					
В	Designation applies to a breeding population						
At Ris	k Status						
COSE	WIC Committ	ee on the Status of Endange	ered Wildlife i	in Canada			
SARO	Species a	Species at Risk in Ontario					
THR	Threaten	ed					

4.3.1 Wildlife Habitat

The Significant Wildlife Habitat Technical Guide (SWHTG) (MNR, 2000) identifies four main types of wildlife habitat:

- habitat for seasonal concentrations of animals
- rare or specialized habitats for wildlife
- habitat for species of conservation concern
- wildlife movement corridors.

Each of these types of wildlife habitat is considered further below and how they were considered during the site investigation. Where possible, these habitat types are considered in relation to the Significant Wildlife Habitat Ecoregion Criteria Schedules (SWHECS) – Addendum to Significant Wildlife Habitat Technical Guide (MNR, 2009). The SWHECS relates ecological land classifications to potential significant wildlife habitat types for Ecoregions 5E, 6E, and 7E. The Project is located within Ecoregion 5E, however draft criteria schedules for this Ecoregion are still being developed and are currently unavailable (MNR, 2009). As a result, criteria schedules for Ecoregion 6E are relied upon where relevant.

4.3.1.1 Habitats of Seasonal Concentrations of Animals

There are many different kinds of seasonal concentration areas, with the likelihood of occurrence of one of these areas depending on the characteristics of the study location. Those that were considered during the site investigations, and the discussion of their potential occurrence on the Project location, are discussed below.

• Winter deer yards – Winter deer yards are sheltered areas where white-tailed deer congregate during the winter months. As white-tailed deer are not adept at moving through deep snow, a key component of a winter deer yard is a core area predominantly composed of coniferous trees with a 60% canopy cover. The ELC codes that may provide wintering deer areas and were



observed on or within 120 m of the Project location are coniferous forest (FOC), mixedwood forest (FOM), coniferous swamp (SWC) and coniferous plantation (CUP3). MNR mapping provided in the Records Review identified portions of these woodlands as a Stratum 2 deer wintering area, however, the Ecoregion Criteria Schedule identifies only Stratum 1 deer wintering habitats as candidate significant habitats. These communities and their potential for provision of Stratum 1 deer wintering habitat are discussed separately below.

- FOM Mixedwood forest communities on and within 120 m of the Project location were considered in relation to provision of winter deer yard habitats. These communities were described as young to middle-aged, and were more dominated by deciduous tree species than coniferous. A core coniferous area was not identified in these areas, and no evidence of deer browse was recorded. As a result these habitat are not considered to provide Stratum 1 deer wintering habitat.
- FOC Coniferous forest communities within 120 m of the Project location are restricted to a small forest patch around a watercourse on and within 120 m of the Project location, and to the forest communities within 120 m of the Project location south of the Tributary of the Magnetawan River. There was no evidence of deer browse within either forest community. Further, the small size of the coniferous forest community on the Project location, and the steep slopes of the coniferous forest community present south of the Tributary of the Magnetawan River, represent conditions that are not ideal for provision of Stratum 1 deer wintering habitat. As a result, these habitats are determined to not meet the requirements of Stratum 1 deer wintering habitat.
- SWC Coniferous forest communities within 120 m of the Project location are restricted to
 a small patch around a watercourse on and within 120 m of the Project location. Conifer
 density within this community was described as low, and would not be considered suitable
 for provision of winter deer habitat. Further, there was no evidence of deer browse within
 the forest community and the small size of the coniferous swamp community represent
 conditions that are not ideal for provision of Stratum 1 deer wintering habitat. As a result,
 this habitat is determined to not meet the requirements of Stratum 1 deer wintering habitat.
- CUP3 Coniferous plantation were identified on and within 120 m of the northeastern corner of the Project location. These areas were not identified as deer wintering habitat by MNR. Further, no evidence of deer browse was noted from within the plantations. As a result, this habitat is determined to not provide Stratum 1 deer wintering habitat.
- Moose late winter habitat Moose late winter habitats are similar to winter deer yards in that they consist of coniferous stands with at least 60% canopy closure, and in which most trees are at least 6 m tall. Ecoregion criteria schedules have not been prepared for moose late winter habitat. Of the woodlands identified on the Project location, suitable late winter habitat for moose was identified solely within the coniferous forest community within 120 m of the Project location south of the Tributary of the Magnetawan River. No evidence of moose wintering was noted from this area, though evidence (lots of browse, accumulations of droppings) were noted from portions of the woodland more than 120 m southwest of the Project location. Therefore, though this habitat type is present in the area, it is not found on or within 120 m of the Project location.





- Colonial bird nesting sites Colonial bird nesting sites are locations where colonial species, such as herons, gulls, terns, and swallows traditionally nest in colonies of varying size. Swallow colonial-nesting bird breeding habitat are found associated with eroding banks, sandy hills, pits, steep slopes, rock faces, or piles within several ELC codes. Of these codes, only cultural meadows (CUM) were recorded on or within 120 m of the Project location, however none of these habitat features were identified in this area. Heron and Egret colonial nest sites are found associated with deciduous and mixedwood swamp or fens, while gull colonial nest sites are found on rocky islands or peninsulas within a lake or large river; such habitats were not identified on or within 120 m of the Project location.
- Waterfowl stopover and staging areas Waterfowl traditionally congregate in larger wetlands and relatively undisturbed shorelines with vegetation, corresponding with several wetland ELC Codes (of which none were observed on or within 120 m of the Project location) during spring and fall migration. Further, during the fall migration, waterfowl may commonly congregate in feeding or roosting ponds. The watercourse within 120 m south of the Project location was determined to not contain suitable habitat for waterfowl stopover or staging given its small size, shallow nature, and absence of emergent vegetation (see Figure 4.7). As no wetland habitats corresponding with the relevant wetland ELC Codes are present on or within 120 m of the Project location.



Figure 4.7 View of the Watercourse Crossing the Project Location



- Waterfowl nesting Waterfowl nesting sites can consist of relatively large, undisturbed upland areas adjacent to ponds or wetlands corresponding with several ELC codes (of which thicket swamp (SWT) was the only one recorded on or within 120 m of the Project location. The thicket swamp was not found to contain suitable large diameter trees capable of supporting cavity nesters. As a result, this habitat type is not found on or within 120 m of the Project location.
- Shorebird and landbird migratory stopover areas Shorebird and landbird migratory stopover areas are found along the shorelines of the Great Lakes and James Bay, as the Project location is located more than 120 m away from these areas, this habitat type cannot occur on the Project location.
- Raptor winter feeding and roosting areas This combined habitat type features suitable raptor roosting sites (FOC, FOM) in proximity to winter feeding areas (CUM). Suitable foraging habitat is currently absent from the Project location following ploughing of the fields after the current growing season. As a result, suitable foraging habitat within 120 m of the Project location is restricted to the fields within 120 m east of the Project location. No evidence of raptors on or within 120 m of the Project location was noted during site investigations in early winter (November 2010). Given the small amount of suitable habitat presently available, the absence of raptors observed in early winter, and the high amount of snowfall within this area that would restrict the ability of upland areas to support raptor over-wintering, such habitat is determined to not be found on or within 120 m of the Project location.
- Wild turkey winter range Similar to winter deer yards, wild turkey rely on coniferous forest stands for winter protection. Ecoregion criteria schedules have not been prepared for wild turkey winter range. As was noted for winter deer yards, coniferous forest content is found in some of the woodland communities within 120 m of the Project location. However, no evidence of wild turkey occurrence was noted during the site investigations, and wild turkey are relatively uncommon within this portion of the province. As a result, this habitat type is not considered to be present on the Project location.
- Turkey vulture summer roosting areas Turkey vulture summer roosting areas traditionally consist of cliff ledges and large snags. Ecoregion criteria schedules have not been prepared for turkey vulture summer roosting areas. No cliff ledges were noted during the site investigation, and there were few large dead or partially dead trees present within the area. Further, any large or dead trees exhibited no evidence of white-washing, which would be expected were the tree supportive of turkey vulture roosting. Though a turkey vulture was recorded during the site investigation, this observation was consistent with turkey vulture foraging on the wing, and no evidence of roosting on or within 120 m of the Project location.
- Reptile hibernacula Reptile hibernacula are commonly found in rock piles and rock crevices, no ELC codes are specified in the Ecoregion Criteria Schedule. A small bedrock outcrop is identified within 120 m north of the Project location opposite Chetwynd Road, however the outcrop was not identified as containing crevices capable of supporting reptile hibernacula. In addition, a small rock retaining wall is present on the Project location (see Figure 4.8), however this feature would not provide access to subterranean site below the frost line. Therefore, there





are no features capable of supporting reptile hibernacula identified on or within 120 m of the Project location during the site investigation.



Figure 4.8 View of the Rock Pile on the Project Location

- Bat hibernacula Bat hibernacula are found in caves or abandoned mines. These features were not identified on or within 120 m of the Project location during the site investigation.
- Bullfrog concentration areas Bullfrog concentration areas are predominantly found in areas of marsh habitat. Suitable marshland habitat was not found on or within 120 m of the Project location, and therefore this habitat type is not present in these areas.

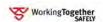
Therefore, no candidate significant seasonal concentration areas are present on or within 120 m of the Project location.

4.3.1.2 Rare Vegetation Communities or Specialized Habitat for Wildlife

Rare vegetation communities include alvars, tall-grass prairies, savannahs, old-growth forest, cliff and talus slopes, and sand barrens. None of these vegetation communities were identified during the site investigation. Vegetation communities that were observed during the site investigation have been previously described in Section 4.1; none of these communities are considered to be rare or uncommon within the local or provincial area.

Specialized wildlife habitats include

• areas that support species that have highly specific habitat requirements





- areas with high species and community diversity
- areas that provide habitat that greatly enhances species' survival.

There are many habitat types that may meet these definitions; those that were considered during the site investigations as they had the potential to be present in the area, and the discussion of their potential occurrence on the Project location, are addressed below.

- Habitat for area-sensitive species The SWHECS identifies the following types of habitat for area sensitive species that can be considered significant:
 - Marsh Bird Breeding Habitat Of the ELC codes that can support this habitat type, none were recorded on or within 120 m of the Project location.
 - Area-Sensitive Bird Breeding Habitat Of the ELC codes that can support this habitat type, only FOC, SWC and FOM were observed on or within 120 m of the Project location. Woodlands must be greater than 30 ha in size, which restricts areas of suitable habitat to the woodland within 120 m of the Project location south of the tributary of the Magnetawan River. Only one of the indicator species, Red-breasted Nuthatch, were recorded during baseline surveys. Further, area of forest within 120 m of the Project location are located less than 100 m from the forest edge, and are therefore considered to be edge habitats and not forest interior habitats capable of supporting area sensitive species. As a result, this habitat type is not found on or within 120 m of the Project location.
 - Open Country Bird Breeding Habitat Cultural meadows, such as those found on or within 120 m of the Project location, may support this habitat type. Of the indicator species, Bobolink were the only species confirmed as nesting on the Project location. As only one of the indicator species was confirmed as breeding, this habitat type is determined to not be found on or within 120 m of the Project location.
 - Shrub/Early Succession Bird Breeding Habitat Suitable habitat corresponding with the ELC codes is not found on or within 120 m of the Project location.
- Foraging areas with abundant mast An abundance of beech and oak trees, species which serve as a primary food source for black bears, was not recorded on or within 120 m of the Project location during the site investigation. Similarly, no large patches of berry producing shrubs, or mountain ash, apple or black cherry trees were recorded. As a result, this specialized habitat is not found.
- Woodlands supporting amphibian breeding ponds Vernal pools were not recorded within the woodlands (FOM, FOC, SWC) that are found on or within 120 m of the Project location. As a result, this habitat type is not present.
- Turtle nesting/over-wintering habitat These habitats are found associated with certain wetland ELC codes, of which none were found on or within 120 m of the Project location. As a result, this habitat type is not found on or within 120 m of the Project location.
- Specialized raptor nesting habitat Raptor nesting habitat is found associated with intermediate-aged to mature woodland communities associated with the following ELC codes (FOM, FOC, SWC and CUP3) that are greater than 120 ha in size. Of the woodland



communities on and within 120 m of the Project location, the only community greater than 10 ha in size is that found south of the Tributary of the Magnetawan River. Portions of this woodland within 120 m of the Project location were searched in November 2010 for evidence of raptor nesting. Suitable habitat for nesting raptors is very limited within this area as most trees are too immature to support raptor nesting. Further, the limited number of suitable nest support trees were not found to contain raptor nests. As a result, this habitat type is not found on or within 120 m of the Project location.

- Mink, otter, marten, and fisher denning sites Denning sites for these members of the weasel family were not recorded on or within 120 m of the Project location during the site investigation.
- Moose calving areas/aquatic feeding areas/mineral licks None of these areas were identified on or within 120 m of the Project location during the site investigation.
- Cliffs and caves These features were not identified on or within 120 m of the Project location during the site investigation.
- Seeps and springs No springs were identified in the vicinity of the Project location during the site investigation. Several seepages areas were identified during the site investigation (see Hatch 2010 b), and are considered further.

As a result seepage areas within 120 m of the Project location are considered to be candidate significant wildlife habitats.

4.3.1.3 Habitat of Species of Conservation Concern

Species of conservation concern that were considered during the site investigation include the following:

- Olive-sided Flycatcher Olive-sided Flycatchers use tall trees or snags in open areas. Though suitable breeding habitat is found, no Olive-sided Flycatchers were recorded during site investigations conducted at a suitable time of year to enable detection. As none were observed on or within 120 m of the Project location and also given that its distinctive call was not recorded, they are determined to not be present on the Project location.
- Common Nighthawk There is very little bare ground present on or within 120 m of the Project location that would serve as suitable breeding habitat for Common Nighthawk. Areas of suitable habitat were walked during the time period suitable for Common Nighthawk nesting and no nighthawks were observed. As a result, it is determined that Common Nighthawk do not occur on or within 120 m of the Project location.
- Canada Warbler Though suitable habitat is found within 120 m of the Project location, none were detected during the site investigations and therefore they are determined to not be found on or within 120 m of the Project location.
- Golden-winged Warbler Neither suitable habitat (cultural thickets or early successional bird breeding habitat), not Golden-winged Warblers were detected during the site investigations on or within 120 m of the Project location.



- Milksnake As Milksnake are habitat generalists, suitable habitat is present on and within 120 m of the Project location. It is assumed that they are present.
- Eastern Ribbonsnake Though use is not confirmed, the watercourses within 120 m of the Project location provides suitable habitat for Eastern Ribbonsnake. Given the relative difficulty of detecting snake species, they are assumed to be present.
- Five-lined Skink Neither five-lined skink, nor suitable habitat (early successional forest with rock outcrops) were recorded during the site investigation, and therefore this species is not expected to occur.
- Western Chorus Frog Neither Western Chorus Frogs, nor suitable breeding habitat (vernal pools) were identified on or within 120 m of the Project location.
- Species of turtles The shallow nature of the waterbody present within 120 m south of the Project location (see Figure 4.7) suggests that it is not conducive to permanent occupancy by turtles. However, this feature may be used by turtles moving from Three Mile Lake to the Magnetawan River, and as a result may represent a movement corridor for Northern Map and Snapping Turtles.

Based on the results of the site investigation, potential habitat for Milksnake, Eastern Ribbonsnake, Northern Map Turtles, and Snapping Turtles will be considered during the evaluation of significance.

4.3.1.4 Animal Movement Corridors

The SWHTG (MNR, 2000) defines animal movement corridors as "elongated, naturally vegetated parts of the landscape used by animals to move from one habitat to another". Animal movement corridors were considered during the site investigation. Such features were found to be present within the Tributary of the Magnetawan River present within 120 m south of the Project location, the hedgerow within 120 m east of the Project location, and the woodlands on and within 120 of the Project location.

These features will be further assessed in the evaluation of significance report.

4.4 Endangered and Threatened Species

Bobolink listed as Threatened on the Species at Risk in Ontario (SARO) list, was recorded on the Project location. Suitable breeding habitat for Bobolink is found on the Project location. Discussion will be held with MNR in order to determine requirements for a permit under the ESA, should one be required.

Species that were identified as having potential for occurrence on the Project location are discussed further below.

- Whip-poor-will Uses open areas for foraging and forested areas for nesting. Suitable foraging habitat was not identified on the Project location, and as result they are not expected to occur.
- Similar to the discussion of turtle species of conservation concern, the shallow nature of the waterbody present within 120 m south of the Project location suggests that it is not conducive to permanent occupancy by Blanding's or Stinkpot turtles. However, this feature may be used by these species as a movement corridor from Three Mile Lake to the Magnetawan.





• Eastern Hog-nosed Snake – Uses sandy, well drained soils and open vegetation cover and is often found near water. There is a minor occurrence of sand immediately adjacent to the Project location on the same property, however there was no evidence of snake activity noted within this feature, and the sands appeared to have been compacted by agricultural operations in this area (see Figure 4.9). There is a larger sand pit located within 120 m north of the Project location opposite Chetwynd Road (see Figure 4.10). Though use by Hog-nosed Snakes is not confirmed, it will be assumed that they may be present within this area and suitable mitigation measures will be implemented to ensure that there is no impact on the species. Discussions will be held with the MNR to ensure that mitigation measures satisfy the requirements of the ESA.



Figure 4.9 View of the Sandy Area Located Immediately Adjacent to the Project Location







Figure 4.10 View of the Potential Eastern Hog-nosed Snake Habitat within 120 m of the Project Location

5. Conclusions

Based on the results of the site investigation identified above, there are some minor corrections to the Records Review Report required. These are identified in Table 5.1.





Natural Heritage Feature	Results of Records Review	Correction Required Following Site Investigation
Wetlands	Wetland habitats were present within 120 m of the Project location.	The amount of wetland habitat available within 120 m of the Project location is greater than identified through the Records Review. Updated mapping of wetland communities is shown in Figure 1.1
Wildlife Habitat	The only specific wildlife habitat feature identified during the Records Review that was present on or within 120 m of the Project location is Stratum 2 Deer Wintering Habitat.	 Specific wildlife habitat features that were identified during the site investigations included habitat for Species of Conservation Concern (Milksnake, Northern Ribbonsnake, Snapping Turtle, Northern Map Turtle) specialized Habitat for Wildlife (Seeps and Springs) animal Movement Corridors. The locations of these features are shown in Figure 1.1. The site investigation determined that there are no Stratum 1 Deer Wintering Areas on or within 120 m of the Project location.

Table 5.1Corrections to Records Review Report

The following natural features are present on and within the vicinity of the Project location and will require an evaluation of significance in order to determine whether an environmental impact study is required:

- wildlife habitat on and adjacent to the Project location including
 - seepage areas
 - habitat for species of conservation concern (Milksnake, Northern Ribbonsnake, Northern Map Turtle, Snapping Turtle)
 - animal movement corridors
- wetland communities within 120 m of the Project location

6. References

Hatch Ltd. 2010a. Burk's Falls East Solar Project – Natural Heritage Records Review. Prepared for Northland Power Inc. on behalf of Northland Power Solar Burk's Falls East L.P.

Hatch Ltd. 2010b. Burk's Falls East Solar Project – Water Body Site Investigation Report. Prepared for Northland Power Inc. on behalf of Northland Power Solar Burk's Falls East L.P.

Ministry of Natural Resources (MNR). 2009. Significant Wildlife Habitat Ecoregion Criteria Schedules – Addendum to Significant Wildlife Habitat Technical Guide. Working Draft.


MNR. 2000. Significant Wildlife Habitat Technical Guide. Fish and Wildlife Branch, Wildlife Section and Science Development and Transfer Branch, Southcentral Sciences Section.





Appendix A


Site Investigation Field Notes





Appendix A

Site Investigation Field Notes



	ll'	1																*****		********	
7////	No., Date O.C. G. T. O.R. Charles your Page	•••		No Dat	 e				•••••					•••••	•••••••			•••••			······
	Project : Burks Fails Fast			Dui	0									•••••			. Рас	je	• • • • • • • • • • • • • • • • • • • •		•••••
IIII	Date: June 5 20/0	Ī	Π	Γ	1	2					Ł	1	y:		T	5			\overline{V}	П	- -
m	Time: 0900-1500 (6.0 hrs)		\dagger							\dagger	1	ΪĬ		ĻĹ	ad	ory.		et df			┽┽
	Time: 0900-1500 (6.0 hrs) % C.C- 100%		Π	Τ				Ĵ	<u>Z</u>	1/				打		F	1-4	1-1	0	17	4
	Temp: 17 °C				0	jah r						0				(fa.	c.o.	20 4	52	sive.
	Beauburd Wind: 4-5				9	r l	1	-	-	T	1	J	7	ΪŤ		Ť		Ť		Ť	
July,			A	nei	a -	st	L,				-111		0		de la	- 11	se			\dagger	╈
H.H.								nv.	11.6	٥v	5 _		i A	14	el	pl					har
							2	Ŀ	¢ و. بر ا		y Ju G		Ì Į) Z	Ĵ,	H,	ς į			
HH-L	Rolling Tupsiaph		$\downarrow\downarrow$			5	2/3		ń.		ļ			Ũ,	12	-0->		2 C 2	25 24 24		207
Here.	- Red clover (D)				$\downarrow \downarrow$	17	1 1	4	40	Ĺ	ſ¢.	4			44	5					
hit.	cow vetch.		┿	╀┨	-17	<u>q [</u>	- fr	цí	ed .	bu	Ца,	1	6	2	╇╌╟						
Цщ-	- Oxidise dairy (A) Mundelion opp (A)		+	╇		_ 7	Ë L	27	$ 0\rangle$	110	<u>_</u> 2	23		8.	<u></u>	58	<u>(</u> (Ð			
╟╫╄	- duntedicon spp (A)		+	+			5	44		4	45	h			 -		┡┞-			\square	_
rt-	Tall Butter up (0)	t	┼┼	╇			71	14	- 7.	22	1	. 1	1.	rd,		<u>با</u>	4				┿┿.
lint'r	houseraid spp (0)		+	+	\rightarrow	┥┥	24	44	44	-4	44	<u> 1</u> e	-	12	1912	44	6	112	یا ہے۔ 2	4	44.
	Z Z		┿╋	╉	┽┼	┥┥	<u>1.8.</u> 17	17.1		1 A	620	27	44	<u> </u>	45	` a	el f	₽Ĥ			++.
mr.	· 2 ainterican elm , a field		++		╉╉			<u>4 6</u>	4	r	5	- <u>(</u> c	- 1	<u> </u>		┥┥	_		+-	┝╌┝	┿┿
n h			╈	╈	╉	bra	<u>dî</u>		40	4	4	<u>/</u>	74		(⊂. . 0			┼┤	_	┝╌┝	┿╋
lĩń	where character			╋╋	┥┥		a (1			av	20			40	in.	╉┥		┝┥			┿┿
Mir	cronning strawberry (R)		$\dagger \dagger$	+			<u>، ار</u>		علج				2	+			-	┢┼	_	┝╌┝╴	┿┿
ШÌ	i, birds Foot drefor 1			\uparrow		1./.	t d U a	7					1	╨				\square		┢╋	+
	X common plandain							Ĺ	17	1 C				.,	$\uparrow \uparrow$		» h	┝─┟		┢	ť
.		2000					1				ÎÌ		Ĩ	Ť		11	ľ		7		什
<u>.</u>							2						$\uparrow \uparrow$			\dagger		17		ĺ	
.W.C.							21												ſ		
Nie_		ic mer	<u>.</u>								Maria	10000		8 		£.,					لملت
																					5 5 . 8
						' .						•				•					
															•		•				
																			• ;*		
																	•				
												•									
														4					•		•

Date .				Page	· · · · · · · · · · · · · · · · · · ·		lo Date .					•••••	••••••	•••••				·····	Pag	 е	••••••• •••••	·····	•••••
\	Forester	1 ane	<u> </u>			Ш		<u>c - 7</u>	e n	E.	4		13	1		7-	FT			Π		Π	
\	Willin it e	e dar		ak Firn				~ I					Π		TT			П		\square		Ħ	\square
·	INIH, LA S	pure (\rightarrow or	rada ma	Flower			2	ب بن	(0)	h	5	<	GA M				\square		П	T	Ħ	
	Balson	From	- qui	Hhleod Zh Meade NI	<u> </u>			1-	e V.y	<u>n</u>	Cr	Ы		Τ	ł	0 7	T	Π	T	Π		Ħ	
	Henly	<u>k</u>	ear	meader	ne 75550			V	ΛÌ	L.C	1	6	Π		Π	Π			T	Π	╈	Ħ	
·	UP / June	Juni						7	EN	1/1		120	2		1		1		1			Ħ	╈
	harry	noodp.	ecker	Néolee J S	pur violet						1	Π	11	Τ		Π	T	7	Ť	Ħ		İΤ	
	boholic	10.						44	540	56	1		ł	au	4	1		П	1	Ħ		Ħ	\uparrow
	Word f														Π			Ħ					
	Materia	Juce Flu	ws theor elaurin	<u>et :1060</u>	Hand						ar		10		25	a	27						1
	poisibl.	a spru	el avar	2 2/7				'NI					ĮΤ	14	5/0	5	nþ	1	10	IJ		\square	╈
	<u>enen</u> a	rea alon	and the owned	4.				5	rh.		1		Π		7	T	T	Ħ	1	Ħ			┢
	Sugilie	s about	d 1341	140 000										Π		\square		Ħ		h	$\uparrow \uparrow$		\uparrow
	Uhi~	bur ch.	(R \	~ F				h	UI I	Å		U	\prod					Ħ		Ħ		\uparrow	╈
	Jensel	venela;	/					11		Π	Γ		Π	Π		\square	Τ	Ħ		h	\dagger		┢
	<u>States</u>	$\langle \mathfrak{D} \rangle^{-1}$								Π	Π	Τ	Ш			Π	Τ	Ħ	\dagger		+	╋	╈
	Seder	(A)								Π	Π	Τ	Π	\square	1	ΠŤ		Ħ	\uparrow	\square	$\uparrow \uparrow$	╈	╈
	Tiensblin	aspen	12) - Car	080 (0)	underston.						Π		Π	Π		Π	1	İΤ	\square		$\uparrow \uparrow$	╈	\uparrow
	avino	Spi			•						Π		Π			Π	Τ	h	$\uparrow \uparrow$	T	$\uparrow \uparrow$	\uparrow	╋
	with icou	13E - 71	<u>1</u>									Τ		Π				Ħ	\uparrow	╈	$\uparrow \uparrow$	╈	\uparrow
	- 200.0										Π		Π	Π			Τ	Γ Γ	Ħ	┢	$\uparrow \uparrow$	╈	\uparrow
2	- 12	C.							Π	Π	Π		Π	TT			\top		Ħ	T	\dagger	╈	T
+	· Q &	while his	ok trout	observed					Π	Π	Π			ΤŤ		T	\square	\square	Ħ	Τ	Ħ	\uparrow	T
<u> </u>	VIDUA	50									Π			$\uparrow \uparrow$		Ť	П		$\uparrow \uparrow$	╈	Ħ		\square
								\prod	Π	\prod	ΠÌ	П			$\uparrow\uparrow$	╞	$\uparrow \uparrow$		$\uparrow \uparrow$	╈	Ħ	\uparrow	\square
<u>ZZ</u>	λ.										-4	i		- <u>4</u>	t		<u></u>		<u></u>		بتباسينا		ا ست.

• • ł

۰

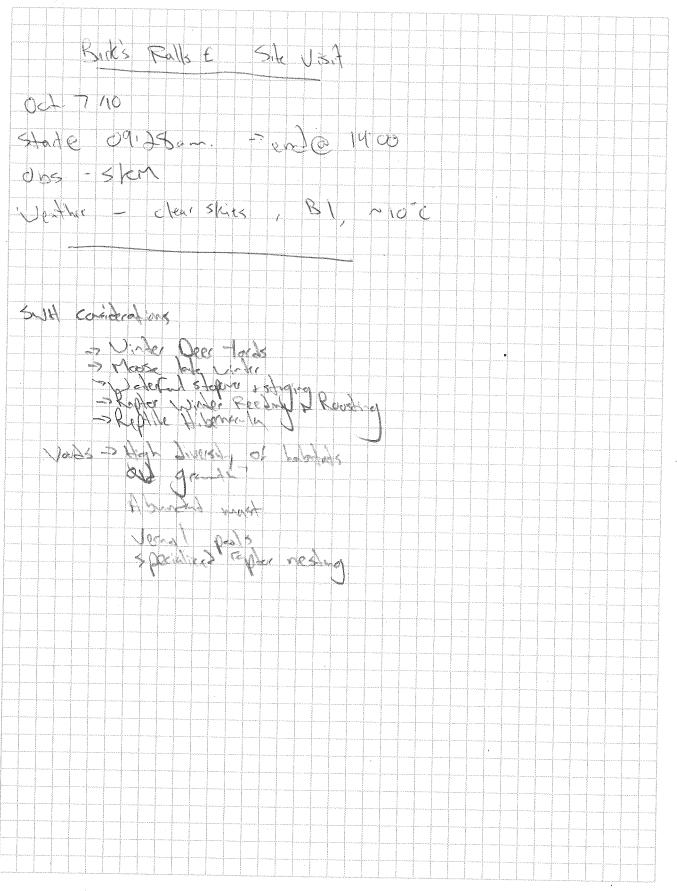
•••••

Date				Page			No Date																		
Conl	de pres	fronte	i,						n d	Ş	1.1	20			6	4.		/							-
	2010			un er					Ĩđ	30			\vec{D}				Ľ	_							
$\frac{r^2}{1000}$	shherry		widere	GIL SPO	158			\downarrow	4	42	bk	1	1		Ņ		\square			_				_	_
	1						 	\square	4	Ju		L			\square				\downarrow		┝╌┝			_	
								\downarrow	 	4	140		2	5	0.5			_	ୣ୲ୄ୲						_
Spin	a G	<u></u>	ļ					┟╷╽	i	JL	4	4		5	Ċ.	<u>ر</u> د			┢╷╽	_				_	
7.10	Alines	nglin (4-4-		\square	p	<u>i</u>		54	ي ہ	44	H	4					╞╌┝	_		4	
Ba.	Canon E	(r, (p))					_			4		╧┻┥	hβ	4~	4	4			4	<u> </u>	\square	4-	ļļ.	_	
1	Le bu			<u> </u>		ļ 		$\downarrow \downarrow$	4	÷ e	Í.	44	- L	de_	4	<u> </u>	4	<u>حل</u> نہ	┢┤	4e	H.	4	┞┼	_	-
<u>a (</u>	uned d	chis.	(A) ·				<u>s</u> ĕ	1	94	<u>, . </u>	4			_	<u> </u>	<u> </u>	┞┼	_			\square	_	\square		
~ Sc 1	NILLE	fern				44	\square	┼┝		<u>e 1</u>	-to-make	<u>(</u> }	Ĉ.	4	4	Ľ		<u>)</u>	\downarrow		\square			_	
(iled.	Nock	$ (\hat{o}) $			Щ_		┼┟	<u>.</u> ф.	4			$ \downarrow$		24	4	4	讣		ah	þļ	<u>_</u>	\square	_	
<u> </u>	<u>djen</u>					_	\square	\downarrow		L H	<u></u>	44	-	4	ļļ	¢Ì	\downarrow		┼┼		ļļ	4	\square	4	-
	11	<u></u>	ļ			↓		\downarrow	nh l		H	7		_	┝┟	÷	+		\downarrow	_	\square	_		_	
<u> </u>	rool gi	<u> </u>				╟╟	\square		-4-4			<u>j</u>	ļ.	ŕ "z	\square	Ţ	Ľ	_	\downarrow			_	\square	_	
<u>Esil a</u>	ucture lice with definition			<u> </u>			$\left \cdot \right $	<u>h</u> a	nn	uty	<u> </u> `		C.	J.		4			+		\square	_	\square	_	-
<u> </u>	(LOW J	lad	<u> </u>				\square	$\downarrow \downarrow$	w a	<u> </u>	4.4	4.	le e	<u>_</u> _	┝╌┡	_	╞┤	_	+		┝	+	┡╋	4	
a allan	orceta.	P (A)	<u> </u>	_			╇	+	Le l	đ	4245	z	<u> </u>		⊢		┝┤	_	+		$\left \right $	_	┞┥	4	
00	enscha.	<u>eed</u>					┝┼	┼┼	<u>4</u> ک	<u>-</u> [e	171	e	4	40	<u> </u> _	<u>4</u> 2	╞┼		$\downarrow \downarrow$	_	┡┤		┝┤	4	-
	<u>1035 ()</u>	[A)					┝	┼┼	1		4	4	┡╇	_	\square	_	┝┤	_	$\left \right $	_	\square	_	┝┥	_	-
							<u>k</u>	1	44	4	4		\square	_		_	╄╋	_	╀╂		┞╌┠	-	┝╌┝	+	
Æa	mane	-			-	2010	$\left \cdot \right $	+	K	in f	$ \dot{a}$	<u>les</u>	14	(<u> </u> _	┞┼	+	┢┼	╞	╇		$\left \right $	-	┝┤	-	-
wil.	SAISA	arille						4	44	-{	Ļ	K	Ø	C	4	-fi	4	4-	4	4	┝┼	+	┝┼	+	-
			_ <u>_</u>			With party for the	╄╋	12	2			o#	┝┝┦	Y.	6	4	ļ-ļ	_	+		┢┥	-	⊢┼	_	•
<u> </u>								t	w	Ke	H	4													•
All and a second s											À.									venselation	-	.	un intereste		

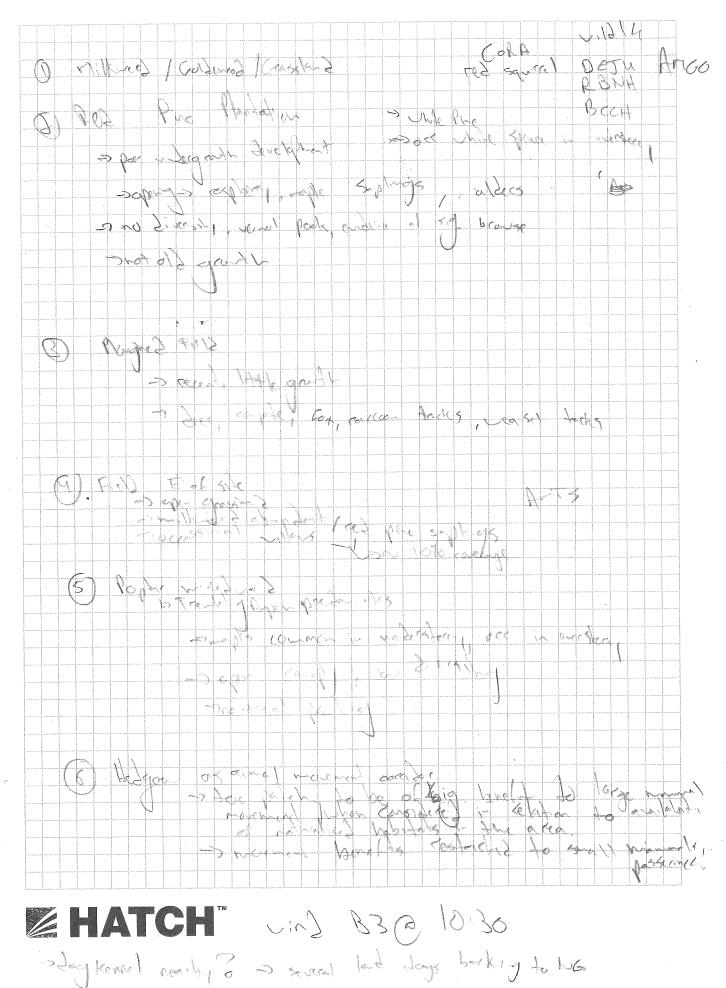
i

No				Page		י אי ב	lo <i></i> Date	••••••		·····			····	••••••		P	age	••••••	
Date .				U U															
	AND A A	C R CA						(0)	14	40	we								
······	- Alen -				~		ĥ	and	2%	200									
	-500-	VII de A		(\sim)		ΠL	4	N_{c}	in	15	g .								
	butte		100-1	<i>ک</i> //-		Π	R	11	6	, cí	0								Π
	1 1	·				ΠΓ	17	1	-					Π		ТТ	Π	ľ	Π
	Stor						in	10	F	15	a p		14	_	Π	Π		Π	Π
	Solda	Trock						$\frac{\cdot}{D}$	4 त	6	Π		TT	П	П	Π	П	TT	
	- Part	Phand							Ľ			and							\square
	<u>D(arry</u>	C. A.C. H.C.	v v ~ u ~				P		12	9		1		٦,	-1-	\square			\square
	E c ol	10-01					1	Je.	A	n	Ł	dia.	D						\square
											4	Πľ	T						
	Maria Commonia	as she	o (Cis							~								\uparrow	\square
	CANTINIOV	YI WERE	en de la serie de	. (JT							
	Spince - Tanau	Salle	71 / 10/10_1	<u>n s </u>					\top										\uparrow
	<u>- janau</u>																		
	103741.38 1	cherry	$\left \left\langle \phi \right\rangle \right\rangle$		1									$\uparrow \uparrow$				$\uparrow \uparrow$	\square
	<u>vea p</u>			real of the	a nith												\dagger		
	- lage pin ch	coruce	CDream)	<u> a a a</u>	1.34 2.11 2.3								\dagger	$\uparrow \uparrow$					
	- Pin C/h	Party -	<u>ia.c.</u>	0.00															
													$\uparrow \uparrow$	\dagger		$\uparrow \uparrow \uparrow$	\dagger		$\uparrow \uparrow$
<u>.</u>																			1
																	\dagger		\square
																			\dagger
				+												┼╌┼╴			$\uparrow \uparrow$
												÷	$\uparrow \uparrow$			\dagger	\dagger		
<u>.</u>			.I				LI	<u> </u>			L				l		<u>_</u>	ll	,i,,.i.
						-1								e		÷		•••	
				an a de la Cruz de Maria de La Composition						(HEALES	and the second second second second second second second second second second second second second second secon	- and a second second second second second second second second second second second second second second second			and an address	Million of Andre			(anatom)
													•						
												ø							
			•																
	•																	•	
													•			•			
																		• •	

BRE no rest observed N-- 19/19 Obs. Skim Dingist of the realty is too important to spport stick nests. Temp -100 light glustry of she on grain when trees 50 Sted 01:33 Grae 12.15 Beccht RUGR Ambo CORA WBNIN Mate Small pand area. near bomber & preps > b) s of dog deer, moose terms. -shote?

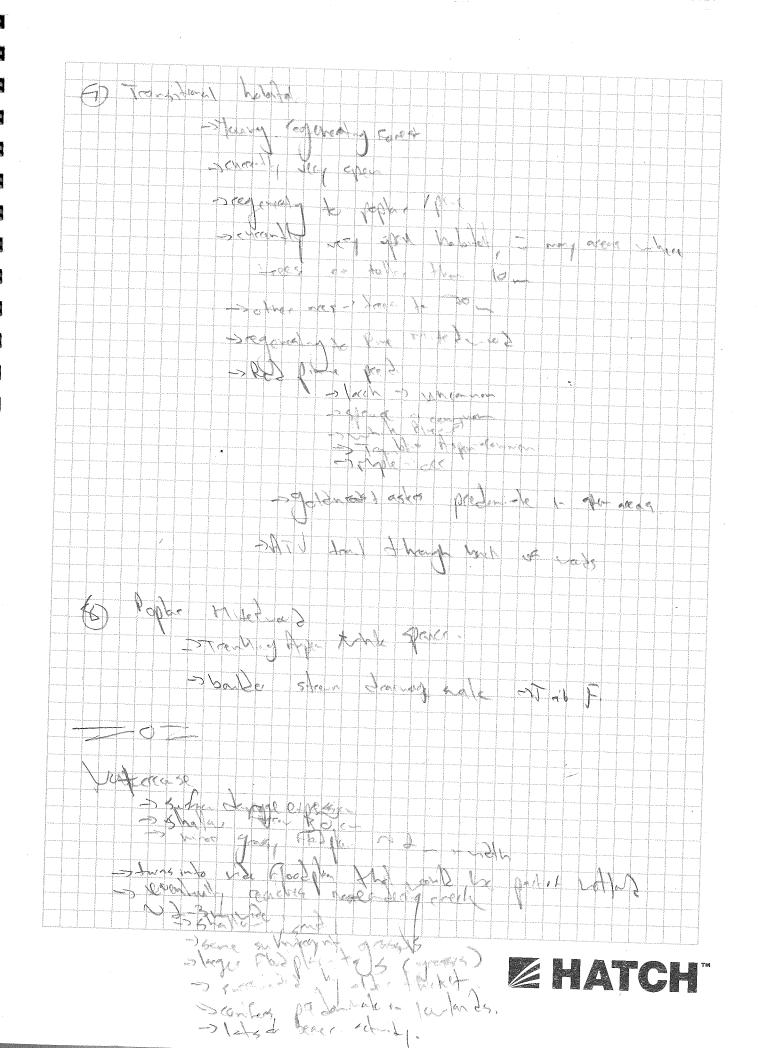



HATCH



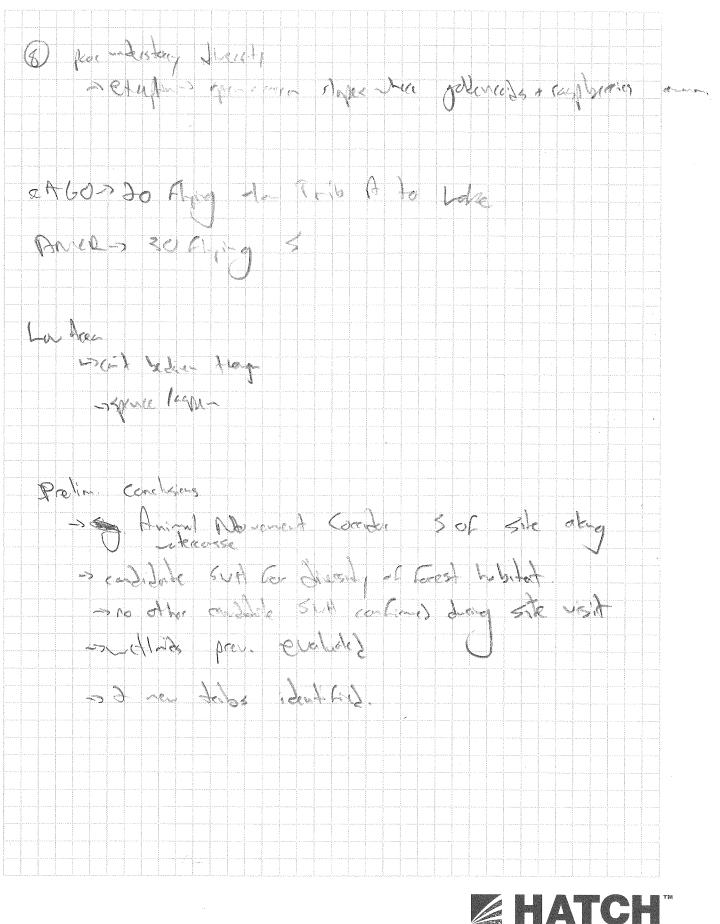
.

.....












Appendix **B**


Natural Resource Solutions Inc. Wetland Evaluations





Appendix **B**

Natural Resource Solutions Inc. Wetland Evaluations





Memo

Project No. 1141

To: Sean Male

From: David Stephenson; Kevin Dance

Date: February 22, 2011

Re: Burk's Falls Solar Project Wetland Evaluations Response to MNR Comments

The wetlands in the vicinity of the proposed Burk's Falls Solar Project lands are unevaluated at this time. The new Natural Heritage Assessment Guide (NHAG) for Renewable Energy Projects (OMNR 2010) allows for the evaluation of these wetlands using Appendix C.

Our assessment of the unevaluated wetland complex, within the catchment area provided on the attached Catchment Area map in accordance with the appropriate sections of the Ontario Wetland Evaluation System for Northern Ontario (MNR 2002), is attached as Table 1. It is our understanding that this table will be used by Hatch to identify potential negative environmental effects and mitigations as required for preparation of an EIS as per the NHAG.

The filed study approach taken by NRSI during the August 6th and 7th, 2010 site visit included:

- Collection and review of background information on wetland-related natural features in the vicinity of the project location.
- Identification of all wetlands, evaluated and non-evaluated, within approximately 750m of the subject wetlands to assess the extent of wetland mapping that would be required to address whether wetlands in the vicinity of the project location would be complexed with other wetlands (i.e. to identify whether a 'string' of unevaluated wetlands occur between the subject wetlands and the nearest evaluated wetland)
- Conduct field surveys of subject wetlands on the project location as well as on neighbouring lands. This included mapping of wetland vegetation communities based on Ontario Wetland Evaluation System (OWES) Northern Manual as well as Ecological Land Classification (ELC), and recording all species of flora and fauna within the wetlands.

Some of the wetlands in the catchment area were not able to be visited in the field on August 6th and 7th, 2010 by NRSI staff, as they were on private property and not visible from public roads. For wetlands which were not accessible during the site visit, information on those wetlands was then based on air photo interpretation. Air photos and MNR NRVIS wetland mapping was used to determine wetland boundaries for wetlands that were inaccessible in the field. This allowed for the size of the wetlands to be determined for use in completing the Appendix C evaluation (see the attached Catchment Area and Wetland Size map).

As part of Appendix C of the NHAG, we have completed an interspersion map covering the wetlands in the catchment area, and have attached the interspersion map with this memo.

I trust that this information is adequate. If any further information or clarification is needed please contact me.

Yours Sincerely, Natural Resource Solutions Inc.

David Stephenson, M.Sc., Senior Biologist

Work Cited

Work Cited:

Natural Heritage Information Centre (NHIC). 2010. Species Search. Ministry of Natural Resources. Available Online: https://www.biodiversityexplorer.mnr.gov.on.ca/nhicWEB/mainSubmit.do

Ontario Ministry of Natural Resources. 2010. Natural heritage assessment guide for renewable energy projects. Ontario Ministry of Natural Resources. Pp86.

Ontario Ministry of Natural Resources (MNR). 2002. Ontario Wetland Evaluation System: Northern Mannual. Ontario Ministry of Natural Resources. 252p.

Appendix C of Natural Heritage Assessment Guide– Completed Analysis

	ergy Projects, Wetland Complex	
Characteristic/		
Ecological		_
_ Function	Evaluation Results	Scoring
Actual	Wetland 1:	
Wetland Size	Tall shrub, swamp #1 (tsS1) =0.81ha	
(ha)	Coniferous, swamp #1 (cS1) = 1.58ha	
	Tall shrub, swamp #2 (tsS2) =1.38ha	
	Wetland 2:	
	Narrow-leaved emergent, marsh #1(neM1) =1.59ha	
	Tall shrub, swamp #3 (tsS3) =1.98ha	
	Wetland 3:	
	Tall shrub, swamp #4 (tsS4) =0.82	
	Wetland 4:	
	Coniferous, swamp #2 (cS2) =1.25ha	
	Narrow-leaved emergent, marsh #2 (neM2) =1.41ha	
	Tall shrub, swamp #5 (tsS5) =3.41ha	
	Narrow-leaved emergent, marsh #3 (neM3) =0.90ha	
	Tall shrub, swamp #6 (tsS6) =6.76ha	
	Narrow-leaved emergent, marsh #4 (neM4) =0.47ha	
	Wetland 5:	
	Coniferous, swamp #3 (cS3) =1.35ha	
	Wetland 6:	
	Narrow-leaved emergent, marsh #6 (neM6) = 4.40ha Wetland 7:	
	Narrow-leaved emergent, marsh #5 (neM5) =0.75ha	
	Coniferous, swamp #7 (cS7) =25.43ha	
	Tall shrub, swamp #7 (tsS7) =1.9ha	
	Tail Shiub, Swamp $\#T(130T) = 1.5$ ha	
	Total : 56.19ha	
Wetland	WETLAND (Fractional Area = area of wetland type/total	9
Туре	1.1.2 TYPE wetland area)	3
Type		
	Fractional	
	Area Score	
	Bog x 3 0.00	
	Fen x 6 0.00	
	Swamp 0.831 x 8 6.648	
	Marsh 0.169 x 15 2.535	
	Wetland type score (maximum	
	15 points) 9	
	Franklau al Anna a GMA (lau d Truca a	
	Fractional Area of Wetland Types:	
	Swamp:	
	Swamp (ha)	
	Total ha = 46.67	

Table 1 Wetland Characteristics and Ecological Functions Assessment for Renewable Energy Projects, Wetland Complex

	FA=46.67/56.19	1
	=0.831	
	Marsh:	
	Marsh (ha)	
	Total ha = 9.52	
	FA =9.52/56.19	
	=0.169	
Site Type	Palustrine: 0.048 *2 =0.096	4
	Riverine: 0.952 *4 =3.808	
Vegetation	Seven wetland areas have information on vegetation communities.	6 (11
Communities	Ten of the wetlands have no detailed vegetation information as only	max)
	available information is from air photos as there was no property access	
	to these private property areas.	
	Areas with known vegetation	
	7= 6 pts	
	Assuming all areas have only 1-3 forms	
	17= 11	
Proximity to	Hydrologically connected by surface water to other wetlands (same	8
other	dominant wetland type), within 0.5 km	
Wetlands		
Interspersion	See Appended Interspersion Map	9
	Total vertical: 24	
	Total vertical: 31 Total horizontal: 27	
	Total =58	
Open Water	Open water occupies 5-25% of the wetland area, occurring in a central	8
Types	area	Ũ
Flood	Details of Flood Attenuation calculations are provided below Table 1	73
Attenuation		
(total)		
Water	Details of water quality improvement calculations are provided below	10 +8
Quality	Table 1	
Improvement		
(Total)		
Shoreline	Step 1:	8
Erosion	If any part of the wetland is riverine or lacustrine (proceed to Step 2)	
Control	= Yes, therefore go to step 2	
	Step 2:	
	Choose the one characteristic that best describes the shoreline	
	vegetation	
One was the state	= Emergent vegetation	0.1
Groundwater	Details of Groundwater Recharge calculations are provided below Table	21
Recharge	1	
(Total)	No more species poted during 2010 summer within the method	0
Species	No rare species noted during 2010 surveys within the wetland.	0
Rarity(Total)	Section	0

	 4.1.2.1 Breeding Habitat for Endangered or Threatened Species = none 4.1.2.2 Traditional Migration or Feeding Areas for an Endangered or Threatened Species = none 4.1.2.3 and 4.1.2.4 Provincially Significant Plant and Animal Species = none 4.1.2.5 Regionally Significant Species = none 4.1.2.6 Locally Significant Species = none 4.1.2.7 Species of Special Status = none 	
Significant Features and Habitats (Total)	Section: 4.2.1 Colonial Waterbirds = none 4.2.2 Winter Cover for Wildlife = none 4.2.3 Waterfowl Staging and/or Molting Area = none 4.2.4 Waterfowl Breeding = none	0
Fish Habitat (Total)	A visual observation survey of aquatic habitat within the wetland area was conducted on June 5, 2010 by Hatch. No specific fish community assessment work was conducted by Hatch. Hatch staff observed Brook Trout in several areas during the field investigation and it was determined that the watercourse within the wetland provides cold water habitat for this species. There were groundwater seepage areas, observed by both NRSI staff on August 6, 2010 and Hatch staff during their June site visit, throughout the wetland which assist in maintenance of base flow and cold water temperatures to maintain aquatic habitat values. Wetland vegetation provides overhanging and in stream cover along the periphery of the watercourse, which would provide habitat for brook trout and other fish species. The watercourse/wetland also is deemed to provide spawning, nursery and residence habitat for the fish community, as well as some migration/movement function as fish travel to and from various habitat areas based on observations by Hatch staff. According to Hatch staff there was no background information regarding fisheries within the wetland was obtained during the Records Review process.	

Flood Attenuation Calculations:

HYDROLOGICAL 3.0 COMPONENT

FLOOD 3.1 ATTENUATION

If the wetland is a complex including isolated wetlands, apportion the 100 points according to area. For example if 10 ha of a 100 ha complex is isolated, the isolated portion receives the maximum proportional score of 10. The remainder of the wetland is then evaluated out of 90.

Step 1: If wetland is entirely <u>Isolated</u>, go directly to Step 5.

If wetland is lacustrine and the ratio of wetland area: lake area is <0.1, <u>or</u> wetland is riverine on the St. Mary's River, go to Step 5

All other wetlands, go through steps 2, 3, 4 and 5.

Step 2: Determination of Upstream Detention Factor (DF)

(a)	Wetland area (ha)		56.19
(b)	Total area (ha) of <u>upstream</u> detention areas		56.19
	(include the wetland itself)		
(c)	Ratio of (a):(b)		1.00
(d)	Upstream detention factor: (c) $x 2 =$	2.00	1.00
	(maximum allowable factor = 1)		
Step 3:	Determination of Peak Flow Attenuation	Factor (AF)	
Step 3: (a)	Determination of Peak Flow Attenuation Wetland area (ha)	Factor (AF)	56.19
-			56.19
(a)	Wetland area (ha)		56.19 468.45
(a)	Wetland area (ha) Size of catchment basin (ha) <u>upstream</u> of w		
(a) (b)	Wetland area (ha) Size of catchment basin (ha) <u>upstream</u> of w (include wetland itself in catchment area)		468.45

Step 4: Determination of Wetland Surface Form Factor (FF)

From the list below, select the surface form which best describes the wetland.

	Factor
Flooded with little or no aquatic vegetation	
Flooded but with submergent, emergent or floating vegetation	X
Flat (lawn) vegetation (typical of fens)	
Hummock-depression microtopography	
Patterned (e.g., string bog, ribbed fen)	
Surface Form Factor	
(FF)	0.2

(Maximum allowable factor = 1)

Flood Attenuation Continued:

Step 5:

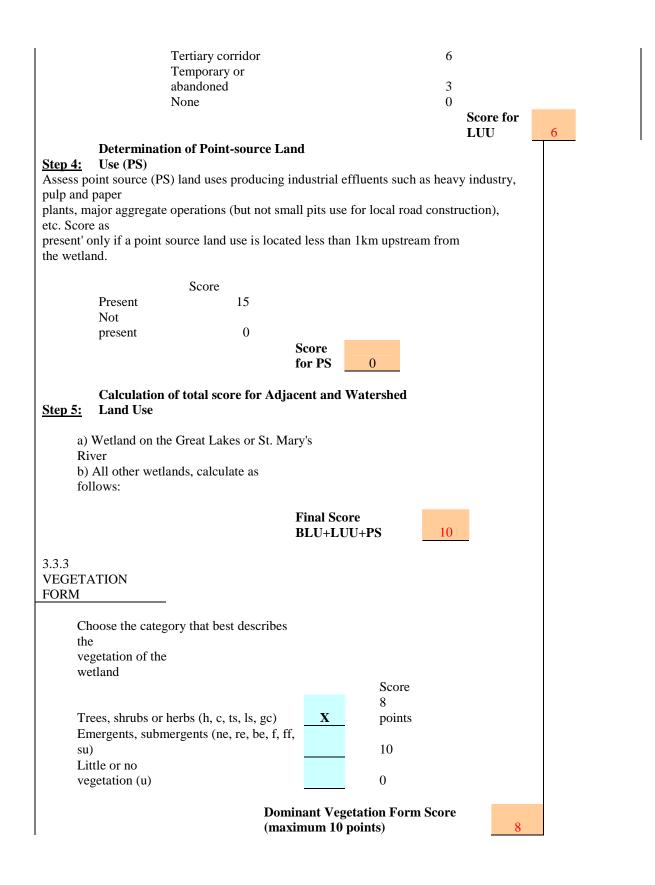
1. Wetla	nd is entirely Isolated	100 points
	nd is lacustrine and the ratio of nd area: lake area is <0.1	0 points
3. Wetla River	nd is riverine along the St. Mary's	0 points
4. For al	l other wetlands*, calculate as follows:	
a)	Upstream Detention Factor (DF) (Step 2)	1.00
b)	Wetland Attenuation Factor (AF) (Step 3)	1.00
c)	Surface Form Factor (FF) (Step 4)	0.20
	$\left[(DF + AF + FF)/3 \right] x$	
	100*	73.33333
*Unless	wetland is a complex including isolated portions see a	bove
		G (· 100

Total Flood Attenuation Score (maximum 100 points)

73.000

Water Quality Improvement Calculations:

	I WATER QUALITY IMPROV IMPROVEMENT FACTOR	<u>EMENT</u>				
<u>5.5.1 WATERSHED</u>	IMI KOVEMENT TACTOR					
	hed Improvement Score is based u A = area of site type/total area of t		ional area (FA)	of eacl	h site type	
Site Type		Improv	ement Factor (1	F)		
Isolated		FA		0.5	= 0.00	
Riverine		FA	0.0.7.	x 1	= 0.95	-
Palustrine with no inf	low	FA	0.040	0.7	= 0.03	_
Palustrine with inflow	/S	FA		x 1	= 0.00	
Lacustrine on lake she		FA		0.2	= 0.00	-
Lacustrine at lake infl	ow or outflow	FA		x 1	= 0.00	
			ent Score (IF x		0.00	
	(maximum	-				29.40
	ADJACENT AND	/				
3.3.2	WATERSHED LAND USE					
EVALUATION		_				
Step 1:	Determination of Maximum Initial Score					
Step 1.	Initial Score					
	Wetland on the Great La	akes or St. M	ary's River (Go	to		
	Step 5a)					
	All other wetlands (Go	through steps	2, 3,4 and			
	5b)					
	Determination of Broad Upslo	ope Land Use	e			
Step 2:	(BLU)					
	land uses within the previous 5 ye l vegetation cover in an extensive		ire, or other act	vities		
	Choose one		Score			
	>50% of catchment					
	basin		20			
	20-50% of catchment					
	basin		14			
	<20% of catchment					
	basin		4			
			Scoi BLU	e for	4	
Step 3:	Determination of Linear Upsl (LUU)	ope Land Us	es			
Assess linear upslope	uses (LUU) e.g., roads, railways,		ors, pipelines, e	tc., cros	ssing the	
upslope catchment wi	thin 200m of the wetland boundar	у.				
	Choose the highest					
	only		Score			
	Major corridor*		15			
	Secondary		15			
1						
	corridor		11			



Ground Water Discharge Calculations:

3.6 GROUNDWATER DISCHARGE

(Circle the characteristics that best describe the wetland being evaluated and then sum the scores)

i						
Category		Ca	atchment Interaction			
Wetland type	Bog = 0		Swamp/Marsh $= 2$	2	Fen = 5	
Basin topography	Flat/Rolling = 5	5	Hilly = 2		Major relief break = 5	
Weland area: Upslope catchment area	Large (>50%) = 0		Moderate (6-50%) = 2	2	Small (<5%) = 5	
			Minor =			
Lagg Development	None found $= 0$	0	2		Extensive $= 5$	
Seeps at wetland edge	None found = 0		1-3 seeps = 5	5	4 or more seeps = 10	
Iron precipitates evident at	None = 0	0	1-3 deposits = 2		4 or more	
edge	None =	U			deposits $= 5$	
Surface marl deposits	0	0	1-3 deposits = 2		>3 = 5	
Wetland pH	Low < 4.2 = 0	0	Moderate 4.2-5.7 = 5		High >5.7 = 10	
Catchment soil coverage	Patchy = 0		Thin (<20cm) = 2		Thick = 5	5
Catchment soil permeability	Low = 0		Moderate = 2	2	High = 5	
Totals		5		11		5

(Scores are cumulative maximum score 30 points)

Groundwater Discharge Score (maximum 30 points)

Catchment Area and Wetland Size (ha) Map

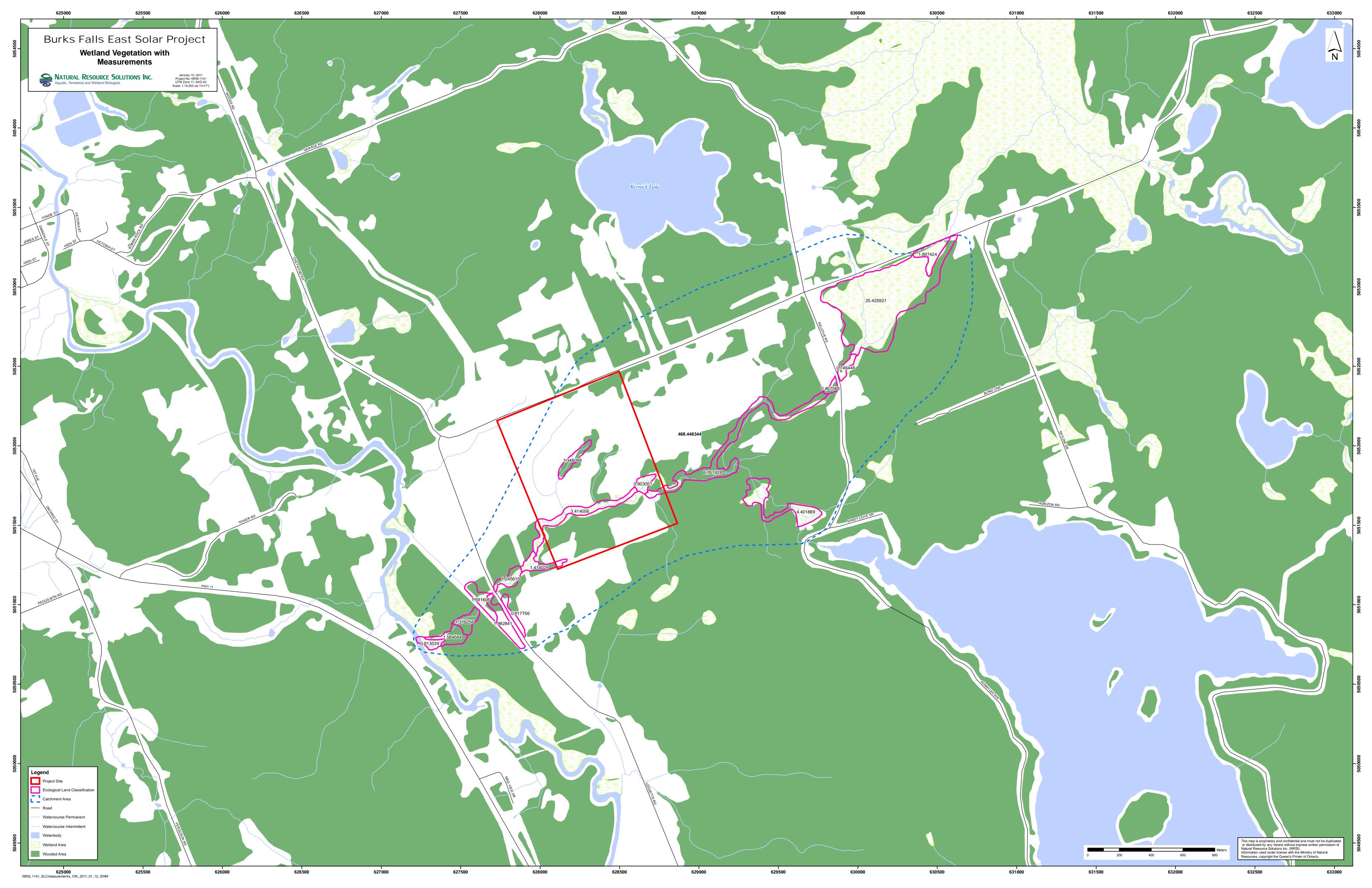
Interspersion Map

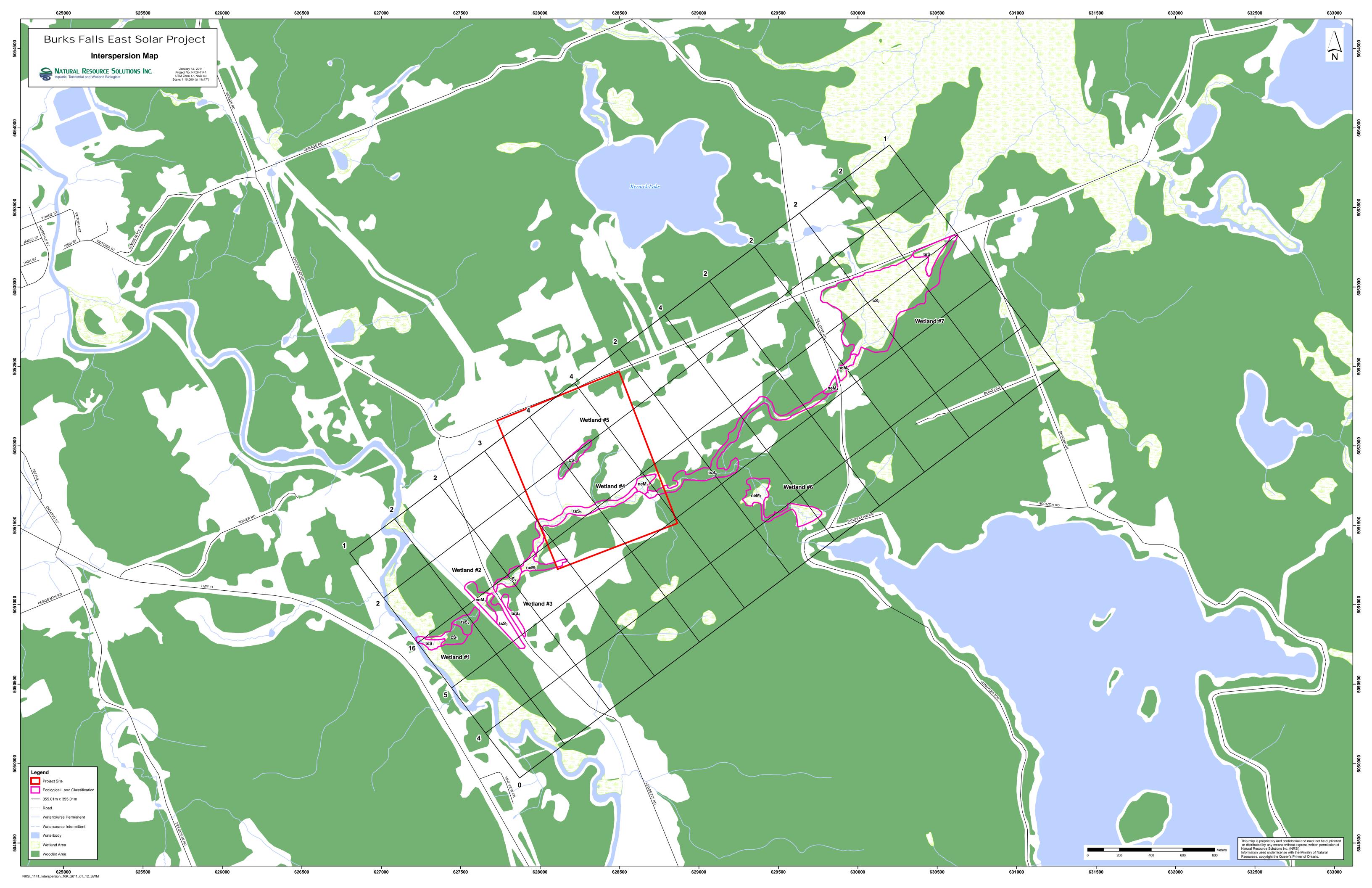
Project Team

Project Team:

Member	Qualifications	Role
David Stephenson, MSc	Certified Wetland Evaluator Certified ELC Certified Arborist	 Project Management Field Survey Data Analysis, Evaluation, Reporting Natural Heritage Assessment Guide Appendix C – for revised catchment area (air photo interpretation, interspersion mapping, and evaluation)
Kevin Dance, MES.	Certified ELC	 Field Survey Data Analysis Evaluation Natural Heritage Assessment Guide Appendix C – for revised catchment area (evaluation)
Ken Burrell, BES	Field Biologist	Field Survey
Cheryl-Anne Payette B.Sc, FWT	Field Biologist	Data AnalysisEvaluation
Caleb Coughlin, FWT	Field Biologist	Field Survey
Shawn MacDonald, B.A.	GIS Mapping	Mapping

Field Data Forms





Wetland Type: S=swamp; M=marsh; B=bog; F=fen	rubs; ts=tall shrubs; Is=low -floating plants; ff=free-	SAR observations must also include a specific IJTM location	Rare Species (Local, Regional, Provincial): Am, Toad	12 12 12 12 12 12 12 12 12 12 12 12 12 1		ff ff ff ff ff ff ff ff ff ff ff ff ff	re providence cattail	be	ne Sedge sp.	aster sp, canada may lower, banch berry prewed water	navious leaved meadowsweet, binck Maker Lerry	6U, SD.	c,dh,ds	e some = Tamarak, black some	rch red maple	Forms % (Circle those >25%) Species (dominant species, secondary species, F		: S7 ELC Code: SWHH2	nt Form: C	Map Code: CS 2. Wind Speed & Direction: Q Cloud %: /5 N	Field #: C Weather: Precipitation: C Temp (°C): / 9 F	Date: Aug. 6/10 Time (24h): 905	SB	Project Name: Burk's Falls Project #: [/4/ P	Wetland Vegetation Communities	Aquatic, Terrestrial and Wetland Biologists	
Wetland Type: S=swamp; M=marsh; B=bog; F=fen Site Type: I =lacustrine: P=palustrine: R=riverine: IS=isolated	Forms: h=deciduous trees; c=coniferous trees; dh, dc, ds=dead trees/shrubs; ts=tall shrubs; ls=low shrubs; gc=ground cover; ne=narrow emergents; be=broad emergents; f=floating plants; ff=free- floating plants; su=submerged plants; m=mosses	SAR observations must also include a specific IJTM location	Rare Species (Local, Regional, Wildlife Notes: Provincial):		3		re broad-leaved ratherity hard stemmed but rush sizes weel grass	be giant burreed, water arum	Re sease p march conqueters, march stijehrswort	SP., rough leaved seldenced,	S narrow leaved meadowsurest	is sheckled Alder	dc,dh,ds	0		Forms % (Circle those >25%) Species (dominant species, secondary species, present species)	Photos:	205 ELC Code: SWTHI-1	Wetland Type: S Site Type: R Dominant Form: 45	Map Code: +5 S 2 Wind Speed & Direction: O Cloud %: 40	Field #: D Weather: Precipitation: O Temp (°C): /5 ^{cc}	Date: Aug.7/10 Time (24h): 830	Observer(s): KSD KGB	Project Name: Runk's Falls Project #: 1141	Wetland Vegetation Communities	Aquatic, Terrestrial and Wetland Biologists	

Site Type: L=lacustrine; P=palustrine; R=riverine; IS=isolated	Site T
floating plants; su=submerged plants; m=mosses	floatin
Forms: h=deciduous trees; c=coniferous trees; dh, dc, ds=dead trees/shrubs; ts=tall shrubs; ls=low shrubs; gc=ground cover; ne=narrow emergents; be=broad emergents; f=floating plants; ff=free-	Forms
SAR observations must also include a specific UTM focation.	SAR
lecond fice	
ARRO	
COYE	
Rare Species (Local, Regional, Provincial): ひーーチン ひーー	R
inosi Sp.	В
	us
ponduced so.	1. 1
10 acr on rush , wee grass	#
broad leaved anoulead	2 I.
hopsedge, rice out grass sease sease sp. r	ne l
Sinversioned , Slack respersion province any	N
	<u>s</u>
Speckled Alder	ts
dc,dh,ds	dc,dr
Forms % (Circle those ≥25%) Species (dominant species, secondary species, present species)	Form
otos:	Photos:
% Open Water: 10% ELC Code: NAHN3	% Op
Wetland Type: A Site Type: R Dominant Form: NC	Wetla
Map Code: Wind Speed & Direction: Cloud %:	Map (
sld #:	Field #:
te: $A_{rus}, 7/0$ Time (24h): $9/2$	Date:
Observer(s): KSD, KGB	Obse
Project Name: Rurk's Falls Project #: 1/41	Proje
Wetland Vegetation Communities	Wet
Aquatic, Terrestrial and Wetland Biologists	cir
)

	Site Type: L=lacustrine; P=palustrine; R=riverine; IS=isolated	Wetland Type: S=swarr Site Type: L=lacustrine;
bs; ts=t all shrubs; Is =lov ating plants: ff=free-	SAR observations must also include a specific UTM location. Forms: h=deciduous trees; c=coniferous trees; dh, dc, ds=dead trees/shrubs; ts=tall shrubs; ls=low shrubs: ac=around cover: ne=narrow emergents: be=broad emergents: f=floating plants: ff=free-	SAR observations m Forms: h=deciduous tre shrubs: ac=around cove
otes:	cal, Regional, Wildlife Notes: ial):	Rare Species (Local, Regional, Provincial):
		B
		su
N N N N N	SUCH CRITINILY ARISESTEMENTONING NAVING	H BIDGO COUCH
	211-1	1
		ne prats re-
		ts
		dc.dh.ds
econdary species, s)	e <u>>25%</u>) Species (dominant species, secondary species, e	Forms % (Circle those ≥25%)
		Photos:
	00 ELC Code: HASHI-1	% Open Water: /
n: (e	시 Site Type: 《오 Dominant Form:	pe:
Cloud %:	Wind Speed & Direction:	Map Code: HCH4
Temp (°C);	Weather: Precipitation:	Field #:
	Time (24h): 938	Date: Aug. 7/10
	KGR	Observer(s): KSD .
1)	K's Falls Project #: // "	Project Name: Burk's Falls
	Wetland Vegetation Communities	Wetland Vegeta
	NATURAL RESOURCE SOLUTIONS INC. Aquatic, Terrestrial and Wetland Biologists	Aquatic, Terre

-riverine; IS=isolated	Site Type: L=lacustrine; P=palustrine; R=riverine; IS=isolated	riverine; IS=isolated	Site Type: L=lacustrine; P=palustrine; R=riverine; IS=isolated
bog; F=fen	Wetland Type: S=swamp; M=marsh; B=bog; F=fen	og; F=fen	Wetland Type: S=swamp; M=marsh; B=bog; F=fen
trees; dh, dc, ds=dead trees/s ergents; be=broad emergents; f :mosses	Forms: h=deciduous trees; c=coniferous trees; dh, dc, ds=dead trees/shrubs; ts=tall shrubs; ls=low shrubs; gc=ground cover; ne=narrow emergents; be=broad emergents; f=floating plants; ff=free- floating plants; su=submerged plants; m=mosses	Forms: h=deciduous trees; c=coniferous trees; dh, dc, ds=dead trees/shrubs; ts=tall shrubs; ls=low shrubs; gc=ground cover; ne=narrow emergents; be=broad emergents; f=floating plants; ff=free-floating plants; su=submerged plants; m=mosses	Forms: h=deciduous trees; c=coniferous trees; d shrubs; gc=ground cover; ne=narrow emergents; floating plants; su=submerged plants; m=mosses
de a specific UTM location	SAR observations must also include a specific UTM location.	le a specific UTM location.	SAR observations must also include a specific UTM location.
Creek Chub		SAVS	
ebony jewe wing		white Maniral E. Chipmank Common wood symph	-Dseepage compiny from hills
Wildlife Notes: brook trout increek	Rare Species (Local, Regional, Provincial):	Wildlife Notes: abbase white BARS	Rare Species (Local, Regional, Provincial):
	Ξ		3
	su I		f
weelsing	re bark-stenned bulrush; "	woodgrass	hard stemmed bulves in,
	be	sedse, hop sedge),	n <u>e Sedge sp (finged sedge, h</u> be -
lance leaved solaten road, red clover,	go sensitive form, lance leaves	horsetail, arrewleaved tearthumb, isoland	9 Sensitive fern, field Lorsetin
	ts speckled Alder		135 5
	c,dh,ds	With Colom	dc.dh.ds E. W.h. Coday
	C white source		white birch, Trending
species (dominant species, secondary species, present species)	orms % (Circle those >25%)	Species (dominant species, secondary species, present species)	orms % (Circle those >25%)
	Photos:		Photos:
ELC Code: SWITH 1-1	Water: 15 20	ELC Code: HALAS	% Open Water: 37 ELC (
Site Type: R Dominant Form:		Type: 🖗 Dominant Form: ハマ	pe:
Wind Speed & Direction: /	Map Code: +SS Wind	Cloud %:	Map Code: 아준머, Wind
Weather: Precipitation: 🔿		Weather: Precipitation: \heartsuit Temp (°C): $\Im \mathscr{Z}^{\circ}$	
Time (24h): 915	2	Time (24h): 915	3.6/10
Salay Park Project #:	Dbserver(s): KSD KGB	Selar Park Project #: /141	Dbserver(s): KSD KGR
nunities	Wetland Vegetation Communities	unities	ו Comm
CE SOLUTIONS INC	Aquatic, Terrestrial and Wetland Biologists	NATURAL RESOURCE SOLUTIONS INC.	Aquatic, Terrestrial and Wetland Biologists

North I. とどう

CINCE STORES

SAK observations must also include a specific 0 in location. Forms: h=deciduous trees; c=coniferous trees; dh, dc, ds=dead trees/shrubs; ts=tall shrubs; ls=low Forms: h=deciduous trees; c=coniferous trees; dh, dc, ds=dead trees/shrubs; ts=tall shrubs; ls=low shrubs; gc=ground cover; ne=narrow emergents; be=broad emergents; f=floating plants; ff=free- floating plants; su=submerged plants; m=mosses			Rare Species (Local, Regional, Provincial): Wildlife Notes: Rare Species (Local, Regional, Provincial): Wildlife Notes: Vildlife Notes: Provincial): UOFL TuVu SccH CaRA CaRA	fe broad-leaved cattail	ne tringed sedge, so thed jenewed, solve sp. " ne tringed sedge, solve sp. town madning gess be	gc that nodes wass, finethy, bracken fin, build being plinter gc 10 reasons induced mode supert	c,dh,ds dc,dh,ds dc,dh,ds ts speck	Forms % (Circle those ≥25%) Species (dominant species, secondary species, present species) Forms % (Circle those ≥25%) Species (dominant species, secondary species, present species) h	Photos:	: MYSIE ELC Code: SWTHI-I % Open Water: None ELC Code: NAN	Map Code: +S+ Wind Speed & Direction: Cloud 70: Map Code: +S+ Wind Speed & Direction: Code: Wetland Type: Site Type: Dominant Form: +S Wetland Type: Site Type: Dominant Form: >	Weather: Precipitation: C Temp (°C): / Field #: K Weather: Precipitation: C Temp	9.6//0 Time (24h): \$30 Date: A	Project Name: Barks Falls Project #: I/YI Project Name: Barks Falls Project #: I/YI Observer(s): KGR Observer(s): KGR VGR VGR	nunities	Aquatic, Terrestrial and Wetland Biologists
	trees/shrubs; ts=tall shru gents; f=floating plants; ff	cation.	vildlife Notes:		and profit	five from Showyco		ecies, secondary sp nt species)			iant Form: っと	Te		t#: //4/		INC.

alder micket

NATURAL RESOURCE Aquatic, Terrestrial and Wetland Biolo Ind Vegetation Communiti Ind Vegetation Communities Name: Ref 2 Fails Vame: Ref 2 Fails Index Fails Vame: Ref 2 Fails Vame: Ref 2 Fails Vame: Ref 2 Fails Vame: Ref 2 Fails Vame: Vind Spee de: North Site Type: Vind Spee Water: ELC Code	gists les Project #: // Ч/ Precipitation: O Temp (°C): 28+ d & Direction: / Cloud %: 40 Dominant Form: nc	Approximation Approximation<	NATURAL RESOURCE SOLUTIONS INC. Aquatic, Terrestrial and Wetland Biologists Ind Vegetation Communities Name: Project #: Vame: Time (24h): Ind (24h): Weather: Project #: Weather: Type: Site Type: Dominant Form: Water: ELC Code:	C, Temp (°C): Cloud %:
<u>∦</u> EL e those ≥25%)	C Code: ндни 3 Species (dominant species, secondary species, present species)	% Open water. Photos: Forms % (Circle those ≥25%) h	the second second second second second second second second second second second second second second second se	es, secondary species, pecies)
n c <u>white spruce</u> , tamarak dc, dh, ds ts sporkled Alder		cdc,dh,dsts		
ge sensitive for measured jor pro Be Atringed sedge , hop sed Se , meade be	neadow lorgetail, knowly blue genss	9c he f		
r su m Rare Species (Local, Regional, Provincial):	Wildlife Notes:	su m Rare Species (Local, Regional, Provincial):		Wildlife Notes:
		SAR observations must also	SAR observations must also include a specific UTM location.	tion.
SAR observations must also include a specific or in location. Forms: h=deciduous trees; c=coniferous trees; dh, dc, ds=dead trees/shrubs; ts=tall shrubs; ls=low shrubs; gc=ground cover; ne=narrow emergents; be=broad emergents; f=floating plants; ff=free- shrubs; gc=ground cover; ne=narrow emergents; be=broad emergents; f=floating plants; ff=free-	, dc, ds=dead trees/shrubs; ts=tall shrubs; ls=lov e=broad emergents; f=floating plants; ff=free-		Forms: h=deciduous trees; c=coniferous trees; dh, dc, ds=dead trees/shrubs; ts=tall shrubs; ls=low shrubs; gc=ground cover; ne=narrow emergents; be=broad emergents; f=floating plants; ff=free-floating plants; su=submerged plants; m=mosses	es/shrubs; ts=tall shrubs; Is=low nts; f=floating plants; ff=free-
Wottand Type: Seewamp: Memarsh: Behod: Fefer	3	Wetland Type: S=swamp; M=marsh; B=bog; F=fen	ırsh; B=bog; F=fen	
wending Type: o-swarith, in-Indian, a bog, - ton	n-invlator	Site Type: L=lacustrine; P=palustrine; R=riverine; IS=isolated	tring Reriverine IS-isolated	