

# **Glendale Solar Project**

Natural Heritage Site Investigations Report October 5, 2011





Northland Power Inc. on behalf of Northland Power Solar Glendale L.P. Toronto, Ontario

Natural Heritage Site Investigation Report

**Glendale Solar Project** 

H334844-0000-07-124-0205 Rev. 1 October 5, 2011

#### Disclaimer

This report has been prepared by or on behalf of Northland Power Inc. for submission to the Ontario Ministry of the Environment as part of the Renewable Energy Approval process. The content of this report is not intended for the use of, nor is it intended to be relied upon by, any other person. Neither Northland Power Inc. nor any of its directors, officers, employees, agents or consultants has any liability whatsoever for any loss, damage or injury suffered by any third party arising out of, or in connection with, their use of this report.



Project Report

October 5, 2011

# Northland Power Inc. Glendale Solar Project

# Natural Heritage Site Investigation Report

# **Table of Contents**

1.	Introduction	5
	1.1 Project Description	5
	1.2 Legislative Requirements	
n	Summary of Results of Records Review	c
2.	Summary of Results of Records Review	0
3.	Site Investigation Methodology	9
	3.1 Hatch Site Visits	
	3.1.1 Site Investigation 1	
	3.1.1.1 Date, Time, and Duration of Site Investigation	
	3.1.1.2 Weather Conditions During Site Investigation	
	3.1.2 Site Investigation 2	
	3.1.2.1 Date, Time, and Duration of Site Investigation	9
	3.1.2.2 Weather Conditions During Site Investigation	9
	3.1.3 Site Investigation 3	9
	3.1.3.1 Date, Time, and Duration of Site Investigation	9
	3.1.3.2 Weather Conditions During Site Investigation	9
	3.1.4 Site Investigation 4 1	0
	3.1.4.1 Date, Time, and Duration of Site Investigation1	0
	3.1.4.2 Weather Conditions During Site Investigation1	0
	3.1.5 Site Investigation 5 1	0
	3.1.5.1 Date, Time, and Duration of Site Investigation1	0
	3.1.5.2 Weather Conditions During Site Investigation1	0
	3.1.6 Site Investigation 6 1	0
	3.1.6.1 Date, Time, and Duration of Site Investigation1	
	3.1.6.2 Weather Conditions During Site Investigation1	0
	3.1.7 Site Investigation 7 1	
	3.1.8 Weather Conditions during Site Investigation1	
	3.1.9 Name and Qualifications of Person Conducting Site Investigation	1
	3.1.10 Survey Methods	2
	3.2 Natural Resource Solutions Inc. Site Investigation1	2
	3.2.1 Date, Time, and Duration of Site Investigation	
	3.2.2 Weather Conditions During Site Investigation	
	3.3 Ministry of Natural Resources/Hatch Site Visit	
	3.3.1 Date, Time and Duration of Site Investigation	
	$J_{J}$ $J_{J$	4



# 

#### Glendale Solar Project Natural Heritage Site Investigation Report

	3.3.2	Weat	ther Conditions during Site Investigation	13
4.	Results of S	ite Inv	vestigation	
		tation	Observations	
	4.1.1	Cultu	Iral Vegetation Communities	
	4.1.2	Woo	dland Communities	
	4.1.3		and Communities	
	4.2 Wild		oservations	
	4.2.1	Wild	life Habitat	
	4.2	.1.1	Habitats of Seasonal Concentrations	
	4.2	.1.2	Rare Vegetation Communities or Specialized Habitat for Wildlife	
	4.2	.1.3	Habitat of Species of Conservation Concern	
	4.2	.1.4	Animal Movement Corridors	
5.	Conclusion	s		
6.	References	•••••		31
	pendix A pendix B	Natu	nvestigation Field Notes ral Resource Solutions Inc.	
		weti	ands Site Investigation	





# List of Tables

Table 2.1	Summary of Records Review Determinations	6
Table 4.1	Vascular Plant Species Observed on the Project Location1	
Table 4.2	List of Wildlife Species Observed on the Project Location	
	During the Site Investigations2	2

# List of Figures

Figure 1.1	Project Components and Natural Heritage Features	. 7
Figure 4.1	View of the South Portion of the Project Location	
Figure 4.2	View of the Woodland Located Along the Southeast Boundary of the Project Location	
Figure 4.3	View of the Woodland Community Along the Northeast Boundary	
	of the Project Location	19
Figure 4.4	View of a typical waste pile present within 120 m of the Project location	20
Figure 4.5	View of a Meadow Marsh Community within 120 m of the Project Location	21
Figure 4.6	View of the Mixedwood Swamp Community within 120 m of the Project Location	22





Blank back



## 1. Introduction

#### 1.1 Project Description

Northland Power Solar Glendale L.P. (hereinafter referred to as "Northland") is proposing to develop a 10-MW solar photovoltaic project titled the Glendale Solar Project (hereinafter referred to as the "Project"). The Project will be located on approximately 45 hectares (ha) of land, in the Township of South Glengarry, within the United Counties of Stormont, Dundas and Glengarry (Figure 1.1).

#### **1.2 Legislative Requirements**

Ontario Regulation (O. Reg.) 359/09 – *Renewable Energy Approvals Under Part V.0.1 of the Act,* (herein referred to as the REA Regulation) made under the *Environmental Protection Act* identifies the Renewable Energy Approval (REA) requirements for renewable energy projects in Ontario. Section 4 of the REA Regulation, ground mounted solar facilities with a name plate capacity greater than 10 kilowatts (kW) are classified as Class 3 solar facilities and do require a REA.

Section 26 of the REA Regulation requires proponents of Class 3 solar projects to undertake a natural heritage site investigation for the purpose of determining

- a) whether the results of the analysis summarized in the Natural Heritage Records Review report prepared under subsection 25 (3) are correct or require correction, and identifying any required corrections
- b) whether any additional natural features exist, other than those that were identified in the Natural Heritage Records Review report prepared under subsection 25 (3)
- c) the boundaries, located within 120 m of the project location, of any natural feature that was identified in the records review or the site investigation
- d) the distance from the project location to the boundaries determined under clause (c).

Natural Features are defined in Section 1.1 of the REA Regulation to be all or part of

- a) an area of natural and scientific interest (ANSI) (earth science)
- b) an ANSI (life science)
- c) a coastal wetland
- d) a northern wetland
- e) a southern wetland
- f) a valleyland
- g) a wildlife habitat, or
- h) a woodland.



Subsection 3 of Section 26 of the REA Regulation requires the proponent to prepare a report setting out the following:

- 1. A summary of any corrections to the report prepared under subsection 25 (3) and the determinations made as a result of conducting the site investigations under subsection (1).
- 2. Information relating to each natural feature identified in the records review and in the site investigations, including the type, attributes, composition and function of the feature.
- 3. A map showing,
  - i. the boundaries mentioned in clause (1) (c)
  - ii. the location and type of each natural feature identified in relation to the project location
  - iii. the distance mentioned in clause (1) (d).
- 4. The dates and times of the beginning and completion of the site investigation.
- 5. The duration of the site investigation.
- 6. The weather conditions during the site investigation.
- 7. A summary of methods used to make observations for the purposes of the site investigation.
- 8. The name and qualifications of any person conducting the site investigation.
- 9. Field notes kept by the person conducting the site investigation.

This Natural Heritage Site Investigation Report has been prepared to meet these requirements.

## 2. Summary of Results of Records Review

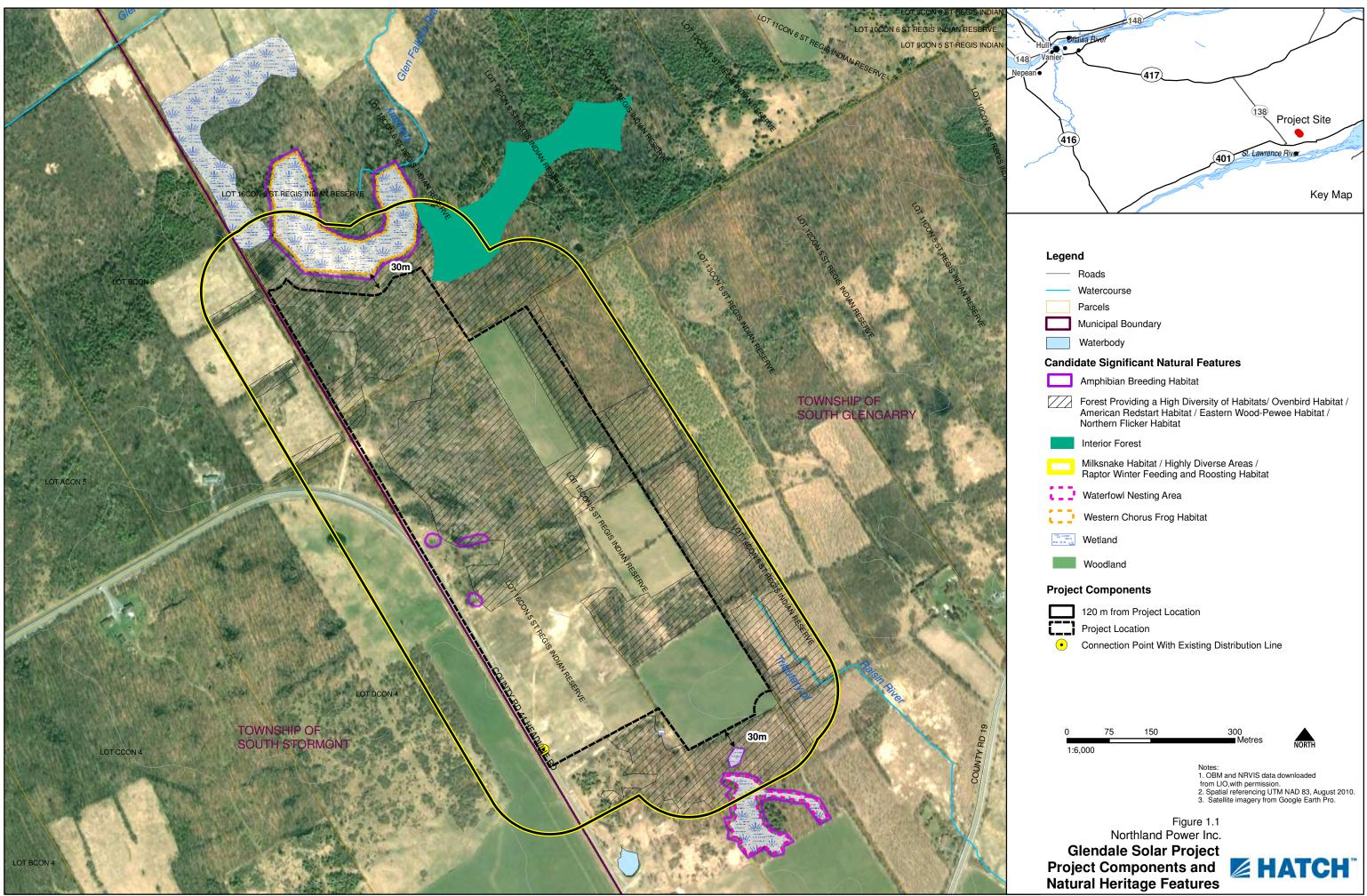
Table 2.1 summarizes the results of the records review (Hatch, 2010).

#### Table 2.1Summary of Records Review Determinations

Determination to be Made	Yes/No	Description
Is the Project in a natural feature?	Yes	There are woodlands identified on the
		Project location.
Is the Project within 50 m of an ANSI	No	The nearest earth science ANSI is located
(earth science)?		several kilometres from the Project
		location.
Is the Project within 120 m of a natural	Yes	There are woodlands identified within
feature that is not an ANSI (earth		120 m of the Project location.
science)?		

Therefore, based on the Records Review, Project components will be located in or within 120 m of a woodland.





P:\\NiaDATA2\Projects\NORTHLAND\333751\DATABASES\334844\GIS\Glendale\Glendale\_landinvestigation1.mxd Last updated Wednesday, July 06, 2011



back



# 3. Site Investigation Methodology

Several site investigations were conducted on the project property. The site visits are described below.

#### 3.1 Hatch Site Visits

#### 3.1.1 Site Investigation 1

- 3.1.1.1 Date, Time, and Duration of Site Investigation
  - Date: June 21, 2010
  - Start Time: 1930
  - Duration: approximately 0.5 hours

#### 3.1.1.2 Weather Conditions During Site Investigation

- Temperature: 18°C
- Beaufort Wind: 1
- Cloud Cover: 30%

#### 3.1.2 Site Investigation 2

- 3.1.2.1 Date, Time, and Duration of Site Investigation
  - Date: June 22, 2010
  - Start Time: 0830
  - Duration: approximately 11 hours
- 3.1.2.2 Weather Conditions During Site Investigation
  - Temperature: 22°C
  - Beaufort Wind: 1
  - Cloud Cover: 50%

#### 3.1.3 Site Investigation 3

- 3.1.3.1 Date, Time, and Duration of Site Investigation
  - Date: September 24, 2010
  - Start Time: 1000
  - Duration: 8.5 hours
- 3.1.3.2 Weather Conditions During Site Investigation
  - Temperature: 15°C
  - Beaufort Wind: 3





• Cloud Cover: 30%

#### 3.1.4 Site Investigation 4

- 3.1.4.1 Date, Time, and Duration of Site Investigation
  - Date: September 25, 2010
  - Start Time: 0900
  - Duration: 10 hours
- 3.1.4.2 Weather Conditions During Site Investigation
  - Temperature: 14°C
  - Beaufort Wind: 4
  - Cloud Cover: 100%

#### 3.1.5 Site Investigation 5

- 3.1.5.1 Date, Time, and Duration of Site Investigation
  - Date: September 26, 2010
  - Start Time: 0900
  - Duration: 10 hours
- 3.1.5.2 Weather Conditions During Site Investigation
  - Temperature: 11°C
  - Beaufort Wind: 2
  - Cloud Cover: 100%

#### 3.1.6 Site Investigation 6

- 3.1.6.1 Date, Time, and Duration of Site Investigation
  - Date: September 27, 2010
  - Start Time: 0800
  - Duration: 9 hours

#### 3.1.6.2 Weather Conditions During Site Investigation

- Temperature: 13°C
- Beaufort Wind: 1
- Cloud Cover: 100%

#### 3.1.7 Site Investigation 7

• Date: June 2, 2011





- Start Time: 15:30 hours
- End Time: 17:30 hours
- Duration: 2 hours

#### 3.1.8 Weather Conditions during Site Investigation

- Temperature: 19°C
- Beaufort Wind: 4

#### 3.1.9 Name and Qualifications of Person Conducting Site Investigation

All site investigations were completed by Martine Esraelian. Paul Ashley was involved in the site investigation completed on June 2, 2011.

Martine Esraelian, B.Sc. is an Environmental Scientist specializing in species at risk and terrestrial ecosystems. She has a B.Sc. from Trent University where she specialized in Conservation Biology and Ecological Management and an Ecosystem Management Technician diploma from Sir Sandford Fleming College. During her time at Trent University, she completed a 1-yr internship with the MNR which involved developing a genetic-based protocol for the extraction of DNA from unknown turtle eggshells to assist with species identification. The project entailed extensive molecular genetics research and intensive lab work to develop a protocol able to supplement existing conservation management practices.

She offers expertise across the full breadth of the field from environmental assessments and technical analysis of environmental data to conservation management, corporate and government consulting, and community outreach. Martine has liaised with all levels of government, the community, and a portfolio of clients that includes consulting firms, planners, and high-profile developers. She has both technical and hands-on experience conducting site investigations (terrestrial and aquatic), evaluations of significance, environmental and agricultural impact studies, constraint analyses, water quality and soil assessments, species at risk, wildlife management and fisheries studies to meet regulatory requirements.

Martine has a wide range of field experience related to terrestrial and aquatic ecosystems and species at risk. She has conducted reptile and amphibian surveys, small-mammal trapping, benthic invertebrate monitoring and fisheries inventories (seine netting and electrofishing). She has conducted detailed natural areas inventories which involve species identification of flora and fauna, vegetation community mapping, identifying rare vegetation communities and significant wildlife habitats.

Martine has project management and fieldwork experience for a number of species at risk monitoring projects. Some of the species she has been involved with include: fowler's toad, eastern massasauga rattlesnake, eastern ratsnake, queensnake, eastern ribbonsnake, milksnake, blanding's turtle, map turtle, spotted turtle, snapping turtle, Jefferson salamander, northern dusky and mountain alleghany dusky salamander, butternut, flowering dogwood, swamp rose mallow and spoon-leaved moss.

Martine is a certified Butternut Health Assessor and also holds a certificate in the Ecological Land Classification (ELC) system.





Paul Ashley, MSc., is a senior ecologist with Hatch Ltd. Paul has wide-ranging experience working in terrestrial and wetland landscapes. He has led many management and rehabilitation projects related to forests, savannahs, wetlands and riparian corridors. While doing so he has worked with representatives from all tiers of government, non government organizations, universities and the private sector. Paul joined Hatch Ltd in 2010 and is actively involved in the Renewable Energy Approval process.

#### 3.1.10 Survey Methods

The entire site was searched by the observer on foot in order to document natural features. Photographs of the site were taken. Any observations of wildlife, vegetation, or natural features were noted.

Vegetation communities were generally described according to the Ecological Land Classification.

A copy of the field notes kept by the observer is provided in Appendix A.

#### 3.2 Natural Resource Solutions Inc. Site Investigation

Natural Resource Solutions Inc. (NRSI) conducted a site investigation in order to determine boundaries and evaluate significance of wetland communities. Names, qualifications and survey methodologies are identified within their report provided in Appendix B.

#### 3.2.1 Date, Time, and Duration of Site Investigation

- Date: August 12, 2010
- Start Time: 08:38 hours
- Duration: 8 hours

#### 3.2.2 Weather Conditions During Site Investigation

- Temperature: 18
- Beaufort Wind: 3
- Cloud Cover: 60%

### 3.3 Ministry of Natural Resources/Hatch Site Visit

This site visit was conducted in order to confirm the boundaries of the wetland communities identified by during earlier site visits. S. Thompson, District Ecologist (MNR Kemptville District) led the site investigation. Others in attendance included P. Ashley and M. Esraelian (Hatch) and H. Zurbrigg (MNR Kemptville District).

Field notes from this site investigation were kept by MNR.

#### 3.3.1 Date, Time and Duration of Site Investigation

- Date: June 2, 2011
- Start Time: 13:00 hours
- End Time: 15:30 hours





• Duration: 2.5 hours

#### 3.3.2 Weather Conditions during Site Investigation

- Temperature: 16°C
- Beaufort Wind: 4

## 4. **Results of Site Investigation**

Portions of the Project location are comprised of active agricultural lands used for the production of hay or corn. A photograph of these areas of the Project location is provided in Figure 4.1.



Figure 4.1 View of the South Portion of the Project Location

The areas that are not in agricultural production are comprised of natural features such as woodlands, wetlands and cultural vegetation communities (i.e., hedgerows). A discussion of these natural features, including vegetation communities and wildlife species observed on the Project location are described in detail below.



### 4.1 Vegetation Observations

The natural features identified on and in the vicinity of the Project location are generally described following the Ecological Land Classification (ELC) System, and where possible at the community series, ecosite and type levels. Cultural and natural vegetation communities have been identified on and within the vicinity of the Project location and include plantations, woodlands and wetlands. The vegetation species observed on and in the vicinity of the Project location are listed in Table 4.1.

MNR records identified three vegetation species of conservation concern with potential for occurrence on the Project location. These species are addressed separately below:

- Brainerd's Hawthorn (*Crataegus brainerdii*)/Caughuawaga Hawthorn (*Craetagus suborbiculata*) Several hawthorns were identified during the site investigation. Hawthorns were identified to the species level based on floristic indicators. These hawthorn species of conservation concern were not identified during the site investigation.
- Halbered-leaved Tearthumb (*Polygonum arifolium*) Suitable habitat for Halbered-leaved Tearthumb is found on the Project location within the low-lying woodland communities as this species is an associate of marsh and swamplands, particularly tidal marshes. Suitable areas of habitat were searched via area searches. All site investigations were completed during the known flowering period for Halbered-leaved Tearthumb. Halbered-leaved Tearthumb were not identified during the site investigations. Though this species is a relatively small herbaceous species (generally 15 to 150 cm in length), it is a relatively distinct species that would have been readily identifiable were it noted as present. Therefore, based on the absence of observations during any site investigation, it is determined that this species does not presently occur on or within 120 m of the Project location.


Туре	Scientific Name	Common Names	Global (GRank)	Provincial (SRank)
Tree	Acer rubrum	Red Maple	G5	S5
Tree	Acer saccharinum	Silver Maple	G5	S5
Tree	Acer saccharum ssp. saccharum	Sugar Maple	G5T5	<b>S</b> 5
Tree	Betula papyrifera	White Birch	G5	S5
Tree	Carya cordiformis	Bitternut Hickory	G5	S5
Tree	Carya ovata	Shagbark Hickory	G5	S5
Tree	Fagus grandifolia	American Beech	G5	S4
Tree	Fraxinus americana	White Ash	G5	S5
Tree	Fraxinus nigra	Black Ash	G5	S5
Tree	Fraxinus pennsylvanica	Green Ash / Red Ash	G5	S5
Tree	Ostrya virginiana	Ironwood	G5	S5
Tree	Picea glauca	White Spruce	G5	S5
Tree	Populus balsamifera	Balsam Poplar	G5	S5
Tree	Populus tremuloides	Trembling Aspen	G5	S5
Tree	Prunus serotina	Black Cherry	G5	S5
Tree	Quercus macrocarpa	Bur Oak	G5	S5
Tree	Tilia americana	Basswood	G5	S5

Table 4.1 Vascular Plant Species Observed on the Project Location





Туре	Scientific Name	Common Names	Global (GRank)	Provincial (SRank)	
Tree	Ulmus americana	White Elm	G5?	S5	
Tree	Ulmus thomasii	Rock Elm	G5	S4?	
Shrub	Cornus stolonifera	Red-osier Dogwood	G5	S5	
Shrub	Malus pumila	Common Apple	G5	SNA	
Shrub	Potentilla fruticosa ssp. floribunda	Shrubby Cinquefoil	G5T5	S5	
Shrub	Rhamnus cathartica	Common Buckthorn	GNR	SNA	
Shrub	Rhus typhina	Staghorn Sumac	G5	S5	
Shrub	Ribes cynosbati	Prickly Gooseberry	G5	\$5	
Shrub	Rubus odoratus	Purple Flowering	G5	\$5 \$5	
Sindo		Raspberry	0,0	00	
Shrub	Sambucus canadensis	Common Elderberry	G5T5	S5	
Shrub	Spiraea alba	Narrow-leaved	G5	\$5	
2	ophaca alba	Meadowsweet		00	
Shrub	Zanthoxylum americanum	Prickly-ash	G5	S5	
Shrub	Cornus sp	Dogwood Species		00	
Shrub	Crataegus sp	Hawthorn Species			
Shrub	Rubus sp	Rubus Species			
Shrub	Salix sp	Willow Species			
Herb	Typha latifolia	Broad-leaved Cattail	G5	S5	
Herb	Anemone acutiloba	Sharp-lobed Hepatica	G5	\$5 \$5	
Herb	Aralia nudicaulis	Wild Sarsaparilla	G5	S5	
Herb	Arctium minus ssp. minus	Common Burdock	GNRTNR	SNA	
Herb	Asclepias incarnata ssp. incarnata	Swamp Milkweed	G5	\$5	
Herb	Asclepias syriaca	Common Milkweed	G5	S5	
Herb	Aster macrophyllus	Large-leaved Aster	G5	\$5 \$5	
Herb	Caulophyllum thalictroides	Blue Cohosh	G5	\$5 \$5	
Herb	Chrysanthemum leucanthemum	Ox-eye Daisy	GNR	SNA	
Herb	Epipactis helleborine	Helleborine	GNR	SNA	
Herb	Erigeron annuus	Daisy Fleabane	G5	\$5	
Herb	Fragaria virginiana ssp. virginiana	Common Strawberry	G5	\$5	
Herb	Galium triflorum	Fragrant Bedstraw	G5	S5	
Herb	Galium trifidum	Small Bedstraw	G5	S5	
Herb	Geranium maculatum	Wild Geranium	G5	S5	
Herb	Lotus corniculatus	Bird's-foot Trefoil	GNR	SNA	
Herb	Maianthemum canadense	Canada Mayflower	G5	S5	
Herb	Maianthemum racemosum	False Solomon's Seal	G5	S5	
Herb	Medicago lupulina	Black Medick	GNR	SNA	
Herb	Pastinaca sativa	Wild Parsnip	G4G5	S5	
Herb	Penstemon digitalis	Foxglove Beard-tongue	G5	S4S5	
Herb	Podophyllum peltatum	Mayapple	G5	\$5	
Herb	Potentilla recta	Rough-fruited Cinquefoil	GNR	SNA	
Herb	Prenanthes alba	White Lettuce	G5	S5	
Herb	Ranunculus acris	Tall Buttercup	G5	SNA	





Туре	Scientific Name	Common Names	Global (GRank)	Provincial (SRank)	
Herb	Rudbeckia hirta	Black-eyed Susan	G5	\$5	
Herb	Sanguinaria canadensis	Bloodroot	G5	S5	
Herb	Sonchus oleraceus	Common Sow-thistle	GNR	SNA	
Herb	Streptopus roseus	Rose Twisted Stalk	G5	S5	
Herb	Trifolium pratense	Red Clover	GNR	SNA	
Herb	Trifolium repens	White Clover	GNR	SNA	
Herb	Trillium sp	Trillium Species			
Herb	Typha angustifolia	Narrow-leaved Cattail	G5	SNA	
Herb	Typha latifolia	Broad-leaf Cattail	G5	S5	
Herb	Verbascum thapsus	Common Mullein	GNR	SNA	
Herb	Viola canadensis	Canada Violet	G5	S5	
Herb	Aster sp	Aster Species			
Herb	Solidago sp	Goldenrod Species			
Herb	Taraxacum sp	Dandelion Species			
Herb	Viola sp	Violet Species			
Vine	Vicia cracca	Cow Vetch	GNR	SNA	
Woody Vine	Parthenocissus quinquefolia	Virginia Creeper	G5	S4?	
Woody Vine	Solanum dulcamara	Bittersweet Nightshade	GNR	SNA	
Woody Vine	Vitis riparia	Riverbank Grape	G5	S5	
Graminoid	Phalaris arundinacea	Reed Canary Grass	G5	S5	
Graminoid	Poaceae Family	Grass Species			
Sedge	Carex lasiocarpa	Slender Sedge	G5	S5	
Sedge	Carex Iupulina	Common Hop Sedge	G5	S5	
Sedge	Carex stipata	Awl-fruited Sedge	G5	S5	
Sedge	Carex viridula	Greenish Sedge	G5	<b>S</b> 5	
Sedge	Carex vulpinoidea	Fox Sedge	G5	S5	
Sedge	Eleocharis sp	Spike-rush Species			
Sedge	Scirpus microcarpus	Small-fruited Bulrush	G5	S5	
Sedge	Scirpus validus	Softstem Bulrush	G?	S5	
Sedge	Cyperaceae Family	Sedge Species			
Fern	Deparia acrostichoides	Silvery Spleenwort	G5	S4	
Fern	Onoclea sensibilis	Sensitive Fern	G5	S5	
Fern	Polystichum acrostichoides	Christmas Fern	G5	S5	
Fern	Dryopteridaceae Family	Fern Species			

#### Acronyms/Definitions

Global

- G5 Very common (demonstrably secure under present conditions)
- GNR Denotes that the species does not have a Global Ranking
- T Denotes that the rank applies to a subspecies or variety.

Provincial

- S5 **Secure** (Common, widespread, and abundant in the nation or state/province)
- S4 **Apparently Secure** (Uncommon but not rare; some cause for long-term concern due to declines or other factors)
- SNA **Not Applicable** (A conservation status rank is not applicable because the species is not a suitable target for conservation activities)
- NAR Not at Risk





#### 4.1.1 Cultural Vegetation Communities

Cultural vegetation communities are described in the ELC system as areas formed as a result of anthropogenic and cultural disturbances. These communities are typically dominated by non-native species. The following cultural communities, although not formally classified in the ELC system, are considered culturally influenced and therefore are included in this category.

#### Cultural Hedgerows (CUH)

Cultural hedgerow communities are described as linear corridors dominated by shrub and tree species and are common in rural landscapes. These communities are often found along property lines, roadsides and within agricultural fields to separate one piece of land from another. Hedgerow communities not only serve a purpose for farmers (e.g., shelterbelts), but provide wildlife habitat for a variety of species.

There is one hedgerow community located on the Project location, within the southeast portion of the Project location. The tree species observed included rock elm and bur oak. The locations of the hedgerow community are shown in Figure 1.1.

#### 4.1.2 Woodland Communities

The woodlands located on and within 120 m of the Project location were determined to be contiguous (see Figure 1.1 for new boundaries). This represents a change in the boundary of the woodlands from those identified in the records review.

The woodlands were characterized in the ELC system as deciduous forest communities (FOD). The woodland is discussed in relation to various portions of the community.

On and near the southeastern corner of the Project location, the woodland is described as a young to mid-aged forest, dominated by deciduous tree species. The tree species observed within this portion of the woodland include ironwood, American beech, and sugar maple as the dominant species, with green ash, black ash, bur oak, rock elm, white elm, and basswood associates. The shrub species observed included common elderberry, prickly gooseberry, purple flowering raspberry, prickly-ash, dogwood sp., raspberry sp., and hawthorn species. Groundcover vegetation included tall buttercup, ox-eye daisy, common strawberry, Virginia creeper, riverbank grape, bittersweet nightshade, fragrant bedstraw, common burdock, black medick, goldenrod sp., aster sp., grass sp., and sedge species. A photograph of this woodland is provided in Figure 4.2.



# 

Glendale Solar Project Natural Heritage Site Investigation Report



Figure 4.2 View of the Woodland Located Along the Southeast Boundary of the Project Location

The woodland on and within 120 m of the northern half of the Project location is described as a mid-aged deciduous forest. The tree species observed included trembling aspen, American beech, sugar maple, red maple, ironwood, bitternut hickory, shagbark hickory, American elm, white ash, green ash, bur oak and basswood. Shrubs such as common apple, staghorn sumac, prickly-ash, common buckthorn, purple flowering raspberry and prickly gooseberry were observed. Groundcover vegetation within closed canopy areas included blue cohosh, red baneberry, bloodroot, false solomon's seal, wild sarsaparilla, Canada violet, rose-twisted stalk, round lobed hepatica, helleborine, large-leaved aster, fragrant bedstraw, Canada mayflower, mayapple, trillium sp., and fern species. In areas of open canopy, the dominant groundcover vegetation within the woodlands and open field meadows included a mix of grasses, herbs and vines such as ox-eye daisy, cow vetch, red clover, white clover, bird's foot trefoil, black-eyed susan, riverbank grape, Virginia creeper, goldenrod sp., nettle sp., and aster species. There were several large boulders and leaf litter was abundant. Several area of open water were noted within the woodland community, however during the MNR led site investigation it was determined that these areas did not meet the definition of a wetland as prescribed in the Ontario Wetland Evaluation System. This woodland community is fairly disturbed, with regular tree removal noted and several regularly used trails established through the woodland community.







Figure 4.3 View of the Woodland Community Along the Northeast Boundary of the Project Location

Within 120 m of the northwestern corner of the Project location, near the unopened road allowance which occurs on the Boundary of the Townships of South Glengarry and South Stormont, the woodland is patchy, with open areas prevalent. Open areas are often related to the presence of large trails maintained by the landowner for the purpose of accessing the back portion of this property for hunting/logging. In addition to the network of trails found within this area, other evidence of disturbance is prevalent in this area including dead and diseased trees, high abundance of non-native species, and piles of waste (see Figure 4.4.).







Figure 4.4 View of a Typical Waste Pile Present within 120 m of the Project Location

#### 4.1.3 Wetland Communities

There are two unevaluated wetland communities that were identified within 120 m of the Project location during the time of the site investigations. The first of these communities, located within 120 m north of the Project location is comprised of a reed-canary grass meadow marsh community (see Figure 4.5), while the second located within 120 m south of the Project location is comprised of a mixedwood swamp community (see Figure 4.6).







Figure 4.5 View of a Meadow Marsh Community within 120 m of the Project Location







Figure 4.6 View of the Mixedwood Swamp Community within 120 m of the Project Location

### 4.2 Wildlife Observations

The following table provides a list of wildlife species that were observed on the Project location during the time of the site investigations.

Common	Scientific Name	Rank		Area-	Declining
Name		Global (GRank)	Provincial (SRank)	Sensitive Species	Species
Mammals					
Eastern	Tamias striatus	G5	S5	-	-
Chipmunk					
Coyote	Canis latrans	G5	S5	-	-
White-tailed	Odocoileus	G5	S5	-	-
Deer	virginianus				
Birds					
Canada Goose	Branta candensis	G5	S5	-	-
Wood Duck	Aix sponsa	G5	S5	-	-
Red-tailed	Buteo jamaicensis	G5	S5	-	-

Table 4.2List of Wildlife Species Observed on the Project LocationDuring the Site Investigations





Common	Scientific Name	Rank		Area-	Declining
Name		Global (GRank)	Provincial (SRank)	Sensitive Species	Species
Hawk				-	
Great Blue	Ardea herodius	G5	S5B	-	-
Heron					
Wild Turkey	Meleagris gallopavo	G5	S5	-	-
American	Corvus	G5	S5B	-	-
Crow	brachyrhynchos				
Blue Jay	Cyanocitta cristata	G5	S5	-	-
Northern	Colaptes auratus	G5	S4B	-	Yes
Flicker					
Ruby-throated Hummingbird	Archilochus colubris	G5	S5B	-	-
American Robin	Turdus migratorius	G5	S5B	-	-
Cedar Waxwing	Bombycilla cedrorum	G5	S5B	-	-
Black-capped Chickadee	Poecile atricapillus	G5	S5	-	-
Easter Wood-	Contopus virens	G5	S4B	-	Yes
Pewee					
Cuckoo sp.	Coccyzus sp.	-	-	-	-
Common	Geothlypis trichas	G5	S5B	-	-
Yellowthroat					
American	Setophaga ruticilla	G5	S5B	Yes	-
Redstart					
Ovenbird	Seiurus auracapilla	G5	S4B	Yes	-
American	Carduelis tristis	G5	S5B	-	-
Goldfinch					
Common Grackle	Quiscalis quiscula	G5	S5	-	-
European	Sturnus vulgaris	G5	SNA	-	-
Starling					
White-throated	Zonotrichia albicollis	G5	S5B	-	-
Sparrow					
Amphibians					1
Gray Treefrog	Hyla versicolor	G5	S5	-	-
Wood Frog	Rana sylvatica	G5	S5	-	-
Green Frog	Rana clamitans	G5	S5	-	-
Reptiles	T T				1
Gartersnake	Thamnophis sirtalis	G5	S5	-	-
Insects					1
Cherry-faced	Sympetrum internum	G5	S5	-	-
Meadowhawk		6-			
White-faced	Sympetrum obtrusum	G5	S5	-	-
Meadowhawk	· · · · · ·	6-	6-		
White Admiral	Limenitis arthemis	G5	S5	-	-
Viceroy	Limenitis archippus	G5	S5	-	-
Monarch	Danaus plexippus	G5	S2N,S4B	-	-





Common			Rank	Area-	Declining	
Name	Scientific Name	Global	Provincial	Sensitive	Species	
		(GRank)	(SRank)	Species		
Fragile Forktail	Ischnura posita	G5	S4	-	-	
Cabbage White	Pieris rapae	G5	SNA	-	-	
Acronyms/Defin	itions					
Global						
G5 – Very com	<b>mon</b> (demonstrably secu	ire under preser	nt conditions)			
T – Denotes t	hat the rank applies to a	subspecies or v	ariety.			
Provincial						
S5 – Secure (C	Common, widespread, an	d abundant in tl	he nation or stat	e/province)		
••	ly Secure (Uncommon b	ut not rare; som	e cause for long	-term concern	due to	
	or other factors)					
	d (Imperiled because of r					
(often 20 or fewer), steep declines, or other factors making it very vulnerable to extirpation)						
N - Non-breeding						
B - Breeding						
SNA – Not Appl	icable (A conservation st	atus rank is not	applicable beca	use the specie	s is not a	
suitable ta	suitable target for conservation activities)					
NAR – Not at Ris	šk					

#### 4.2.1 Wildlife Habitat

The Significant Wildlife Habitat Technical Guide (SWHTG) (MNR, 2000) identifies four main types of wildlife habitat that can be classified as significant:

- habitat for seasonal concentrations of animals
- rare or specialized habitats for wildlife
- habitat for species of conservation concern
- wildlife movement corridors.

Each of these types of wildlife habitat is considered further below and how they were considered during the site investigations.

#### 4.2.1.1 Habitats of Seasonal Concentrations

There are many different kinds of seasonal concentration areas, with the likelihood of occurrence of one of these areas depending on the characteristics of the study location. Those that were considered during the site investigations, and the discussion of their potential occurrence on the Project location, are discussed below.

• Winter deer yards – Winter deer yards are sheltered areas where white-tailed deer congregate during the winter months. As white-tailed deer are not adept at moving through deep snow, a key component of a winter deer yard is a core area predominantly composed of coniferous trees with a 60% canopy cover. Habitat of this type within 120 m of the Project location was considered during the site investigations in relation to the wooded areas on and within 120 m of the Project location. A coniferous component was noted associated with the swamp community within 120 m south of the Project location, however the woodland is predominantly deciduous and there would therefore be little canopy cover to support a winter deer yard.



- Moose late winter habitat The study area is outside of the range of persistent moose population, and therefore this habitat type cannot be found on or within 120 m of the Project location.
- Colonial bird nesting sites Colonial bird nesting sites are locations where colonial species, such as herons, gulls, terns, and swallows traditionally nest in colonies of varying size. Colonial birds were not recorded during the site investigation. Though a deciduous swamp was noted within 120 m of the Project location, no heronry, which are an obvious and distinctive feature, were observed within the wetland community. Areas of marshland that would provide suitable habitat for Black Tern were not noted within the wetland communities given that there were few areas of open water identified within the wetland communities indicating that they do not provide habitat characteristics capable of supporting Black Tern colonies. Given the absence of major watercourses on or within 120 m of the Project location, and therefore there are no suitable rocky areas and peninsulas that would provide gull and tern breeding colony locations. Finally, exposed earth embankments, rock faces, or other such similar features that would provide potential swallow colonial breeding locations were not found on or within 120 m of the Project location. As a result, colonial bird nesting sites are not identified on or within 120 m of the Project location.
- Waterfowl stopover and staging areas Waterfowl traditionally congregate in larger wetlands or complexes of smaller wetlands, and relatively undisturbed shorelines with vegetation during spring and fall migration. Further, during the fall migration, waterfowl may commonly congregate in feeding or roosting ponds. No large wetlands or relatively undisturbed shorelines with vegetation were identified on or within 120 m of the Project location. Similarly, though there are two small wetlands identified within 120 m of the Project location that are part of a much larger wetland complex, the wetlands within 120 m of the Project location were determined to not provide sufficient open water to support large numbers of migrant waterfowl.
- Waterfowl nesting Waterfowl nesting sites can consist of relatively large, undisturbed upland areas with abundant ponds and wetlands, while other species nest within tree cavities in swamps or on the shorelines of waterbodies. There are no upland areas present adjacent to the meadow marsh wetland community present within 120 m of the Project location. The wetland community within 120 m south of the Project location does meet the criteria for waterfowl nesting habitat, and wood ducks were observed within this feature. Therefore, waterfowl nesting is carried forward to the evaluation of significance.
- Shorebird migratory stopover areas Shorebird migratory stopover areas are found along the shorelines of the Great Lakes and James Bay, as the Project location is located more than 120 m away from these areas, this habitat type cannot occur on the Project location.
- Landbird migratory stopover areas Landbird stopover areas are found within 5 km of the shorelines of the Great Lakes and contain a variety of habitat types from open fields to large woodlands. As the Project location is located greater than 120 m away from these areas, this habitat type cannot occur on the Project location.
- Raptor winter feeding and roosting areas This combined habitat type features suitable raptor roosting sites in proximity to winter feeding areas. Woodland and adjacent upland habitats are



present on and within 120 m of the Project location. As suitable habitat is found, these sites will be carried forward to the evaluation of significance.

- Wild turkey winter range Similar to winter deer yards, wild turkey rely on coniferous forest stands for winter protection. As was previously discussed, though a coniferous component was noted within the woodland within 120 m south of the Project location, the woodland is predominantly deciduous and there would therefore be little canopy cover to support wild turkey winter range .
- Turkey vulture summer roosting areas Turkey Vulture summer roosting areas traditionally consist of cliff ledges and large snags. No cliff ledges were noted during the site investigations, and there were few large dead or partially dead trees present within the area. Further, there was no evidence of white-washed trees on or within 120 m of the Project location, and Turkey Vultures were not recorded during the site investigation. As a result, this habitat type is not identified on or within 120 m of the Project location.
- Reptile hibernacula Reptile hibernacula are commonly found in animal burrows and rock crevices. No animal burrows were recorded during the site investigation. Scattered rocks were recorded within the woodlands on the Project location, however as these rocks were not noted in any aggregations, no crevices capable of providing hibernacula functions were noted. A rock pile was noted within the woodland within 120 m south of the Project location, however the rock pile was determined to be too small to provide sufficient protection from winter frost. Therefore, this habitat type is not identified on or within 120 m of the Project location
- Bat hibernacula Bat hibernacula are found in caves, abandoned mines, areas with karst topography and deep rock crevices. These features were not identified during the site investigation. Further, there are no records of abandoned mines from on or within 120 m of the Project location. The Project location is at the edge of an area of potential karst habitat, but no confirmed areas of karst are know from the immediate area (Brunton and Dodge, 2008). Further, no evidence of karst features (exposed bedrock) was identified during the site investigation.
- Bullfrog concentration areas Bullfrog concentration areas are predominantly found in areas of marsh habitat. Suitable marsh habitats contain deep pools that would indicate a potential for bullfrog concentration. The marshland community within 120 m of the northern extent of the Project location was found to contain open water during the wetland site investigation, however open water communities were uncommon and no deep water areas were identified. As a result, bullfrog concentration areas were not observed on or within 120 m of the Project location.
- Migratory butterfly stopover areas These habitats are found within 5 km of the Great Lakes; as the Project area is located outside of this zone, such habitat features are not found.

Therefore, raptor winter feeding and roosting areas and waterfowl nesting habitat are candidate significant habitats of seasonal concentration of animals identified on or within 120 m of the Project location.

#### 4.2.1.2 Rare Vegetation Communities or Specialized Habitat for Wildlife

Rare vegetation communities include alvars, tall-grass prairies, savannahs, rare forest types, talus slopes, rock barrens, sand barrens and Great Lakes dunes. None of these vegetation communities



were identified during the site investigations. Vegetation communities that were observed during the site investigations have been previously described in Section 4.1; none of these communities are considered to be rare or uncommon within the local or provincial area. Butternuts were observed on the Project location and are discussed further in Section 4.3.

Specialized wildlife habitats include

- areas that support species that have highly specific habitat requirements
- areas with high species and community diversity
- areas that provide habitat that greatly enhances species survival.

There are many habitat types that may meet these definitions; those that were considered during the site investigations as they had the potential to be present in the area, and the discussion of their potential occurrence on the Project location, are addressed below:

- Habitat for area-sensitive species Appendix C of the SWHTG lists area-sensitive species. Of
  these species, two, Ovenbird and American Redstart, were recorded during the site
  investigations. The Redstart was recorded within the woodland community on the Project
  location, though suitable habitat is present within the larger woodland community. The
  Ovenbird was observed calling from the woodland south of the Project location, though suitable
  habitat is also present within the woodlands on the Project location. As a result, habitat for these
  species is carried forward to the evaluation of significance. None of the other area-sensitive
  species identified from the Records Review were recorded during area searches of available
  habitats completed in association with the site investigations.
- Forests providing a high diversity of habitats Characteristics of forest communities on and within 120 m of the Project location are discussed further below. Based on these characteristics, it is determined that the woodlands provides a high diversity of habitats given that it encompasses the watercourse, a variety of age classes were noted, and several tree species were recorded during the site investigation.
  - Woodland vegetation communities are described as deciduous forest communities.
     Dominant tree species included include ironwood, beech, maples, ash, and elm. Several shrub species in various portions of the woodland.
  - Woodlands on and within 120 m of the Project location were identified as young to midaged.
  - Given the age of the woodland, young to mid-aged, cavity trees were not recorded on or within 120 m of the Project location.
  - The woodland encompasses a watercourse and wetland communities.
  - Evidence of past and present forest management within the woodland was noted..
- Old-growth or mature forest stands As discussed above, forest communities on and within 120 m of the Project location are described as young to mid-aged forest communities. Further to this point, no characteristics of old growth forests were recorded (i.e., very tall trees, uneven



canopy, abundant fallen logs). Therefore, these communities were not considered to be old-growth or mature forest stands.

- Foraging areas with abundant mast This habitat type is found within Ecoregion 6E only in relation to foraging areas with abundant mast present on the Bruce Peninsula (EcoDistrict 6E-14). As the Project location is more than 120 m from this area, within EcoDistrict 6E-11 (MNR, 2009). As a result, this habitat type is not found on the Project location.
- Woodlands supporting amphibian breeding ponds As previously discussed, wetland communities were identified within 120 m of the Project location. In addition, several pools of water were observed within the woodlands on the Project location. At the time of the MNR site investigation in June 2011, numerous tadpoles were observed within these features. Therefore, this habitat type is determined to be a candidate significant wildlife habitat present on and within 120 m of the Project location.
- Turtle nesting habitat Turtle nesting sites are associated with areas of meadow marsh, shallow marsh, shallow water areas, bogs and fens (MNR, 2009). Such habitats were identified on the Project location, however none of these communities contained either large amounts of open water that would indicate potential for occupancy by turtles, or are connected to a watercourse that would indicate a potential for seasonal occurrences. Further, no soft substrates, such as sand or fine gravel which are preferred nesting surfaces, were identified. As a result, it is determined that turtle nesting habitat was not identified on or within 120 m of the Project location during the site investigation.
- Specialized raptor nesting habitat A Red-tailed Hawk was observed during the site investigations; however, its behaviour did not indicate the presence of a nearby nest (i.e., no alarm behaviour). Given the absence of mature forest communities on or within 120 m of the Project location, suitable nesting opportunities for raptor species are limited, and nesting locations (stick nests or white-washed trees were observed that would indicate the presence of a raptor nest) were not identified during the site investigations. As a result, this habitat is not identified on or within 120 m of the Project location.
- Mink, otter, marten, and fisher denning sites Denning sites for these members of the weasel family are not considered to be significant wildlife habitat within Ecoregion 6E, which overlaps the Project location (MNR, 2009).
- Moose calving areas/aquatic feeding areas/mineral licks Persistent moose populations are not found in this portion of the province, and therefore such habitat features cannot occur.
- Highly diverse areas The habitats present on and within 120 m of the Project location were considered in respect of diversity. Characteristics of the areas are described further below in relation to highly diverse areas. Based on the presence of rare species, and diversity noted within the woodlands and wetlands, these features are considered to be candidate highly diverse areas.
  - Natural community diversity Woodlands, wetlands, hedgerows and agricultural fields were recorded on and within 120 m of the Project location. As previously noted, the



woodlands were identified as containing high diversity, while marsh and swamp wetland communities were noted.

- Species diversity Though a complete species inventory of the various communities was not completed, given that many of the communities extend several hundred meters beyond 120 m from the Project location, a relatively diverse list of species was noted within the communities on and within 120 m of the Project location. Table 4.1 provides the list of vegetation species observed, while several wildlife species were also documented during area searches of the Project location and lands within 120 m.
- Presence of rare species Butternut, a species identified as Threatened within Ontario, was noted during the site investigations. In addition, two species of conservation concern were identified within the woodlands.
- Size of site The Project location consists of a 45-ha parcel of land, with characteristics typical of those found within the surrounding regional area.
- Cliffs and caves These features were not identified on or within 120 m of the Project location during the site investigations.
- Seeps and springs No seeps or springs were identified in the vicinity of the Project location during the site investigations (see Hatch Ltd., 2010b).

Therefore, rare vegetation communities were not identified on or within 120 m of the Project location. However, several specialized habitats for wildlife were identified on and within 120 m of the Project location:

- woodlands supporting amphibian breeding ponds
- forest providing a high diversity of habitats
- highly diverse areas
- American Redstart habitat
- Ovenbird habitat.

#### 4.2.1.3 Habitat of Species of Conservation Concern

Species of conservation concern that were considered during the site investigations include the following:

- American Kestrel/Black-billed Cuckoo/Belted Kingfisher/Eastern Kingbird/Brown Thrasher/Eastern Towhee/Field Sparrow/Vesper Sparrow/Savannah Sparrow/Eastern Meadowlark/Baltimore Oriole

   Though suitable habitat exists within 120 m of the Project location, none of these species were observed visually or heard calling/singing during the site investigations. As surveys were conducted during suitable periods for detection, these species are determined to not be present.
- Eastern Wood-Pewee Eastern Wood-pewee were recorded along the edge of the woodland community near the middle of the Project location. As a result, habitat for this species will be considered during the evaluation of significance.



- Northern Flicker Northern Flicker were recorded along the edge of the woodland community near County Road 44. As a result, habitat for this species will be considered during the evaluation of significance.
- Bank Swallow Suitable nesting habitat (banks along shorelines and in artificial sites such as sand and gravel pits) were not observed on or within 120 m of the Project location.
- Canada Warbler Suitable habitat for Canada Warbler (wet, mixedwood forest with a welldeveloped shrub layer, predominantly occurring on the Canadian Shield in eastern Ontario) were not recorded during the site investigation. Further, Canada Warblers were not recorded calling during the site investigations conducted in suitable times of year for detection. As a result, suitable candidate significant wildlife habitat is not found on or within 120 m of the Project location.
- Common Nighthawk Suitable habitat (logged, burnt over areas or forest clearings), or areas of exposed soils are not common on or within 120 m of the Project location. Where such habitats were found, these areas were transacted by the observed. No Common Nighthawk were recorded. Further, no Common Nighthawk were noted during the crepuscular survey completed for the Project. As a result, suitable habitat for Common Nighthawk is not found on or within 120 m of the Project location
- Five-lined Skink Suitable habitat (rocky outcrops in association with early successional forest) was not found on or within 120 m of the Project location, and Five-lined Skink were not recorded during the site investigations. Therefore, this species is determined to not be present on or within 120 m of the Project location.
- Milksnake As Milksnake are habitat generalists, suitable habitat is present on and within 120 m of the Project location. Though not recorded during the site investigations, it is assumed that they are present.
- Eastern Ribbonsnake Suitable habitat for Eastern Ribbonsnake is found within the wetlands present within 120 m of the Project location. Wetland communities were extensively searched during site investigations. Eastern Ribbonsnake were considered during these site investigations, though none were observed within suitable habitats. As a result, it is determined that they are not likely to be present on or within 120 m of the Project location.
- Northern Map/Spotted/Snapping Turtle As was previously discussed in Section 4.2.1.2 in relation to turtle nesting habitat, wetland communities within 120 m of the Project location were not conducive to occupancy by turtles. Further, despite extensive searching of the wetland communities, no turtles were noted. Therefore, habitat for turtle species is not found on or within 120 m of the Project location.
- Western Chorus Frogs were not observed during the site investigation but have been identified as having potential for occurrence within the wetland community within 120 m north of the Project location. As a result, habitat for Western Chorus Frog is found within 120 m north of the Project location.





Therefore, candidate significant wildlife habitat for Milksnake, Western Chorus Frog, Northern Flicker, and Eastern Wood-pewee is determined to be present on or within 120 m of the Project location.

#### 4.2.1.4 Animal Movement Corridors

The SWHTG (MNR, 2000) defines animal movement corridors as "elongated, naturally vegetated parts of the landscape used by animals to move from one habitat to another". Animal movement corridors were considered during the site investigation. Such features were found to be present within the woodlands and hedgerows on and within 120 m of the Project location.

These features will be further assessed in the evaluation of significance report.

## 5. Conclusions

Based on the results of the site investigation identified above, there are corrections required to the Records Review Report as areas of wetland that were previously unidentified were recorded on site (see Figure 1.1).

The following natural features are present on and within the vicinity of the Project location and will require an evaluation of significance in order to determine whether an environmental impact study is required:

- wildlife habitat of the Project area, specifically
  - woodlands supporting amphibian breeding ponds on the Project location
  - American Redstart habitat
  - Ovenbird habitat
  - Forest providing a high diversity of habitats
  - Highly diverse areas
  - Raptor winter feeding and roosting areas.
  - habitat for species of conservation concern (Milksnake, Northern Flicker, Eastern Woodpewee, and Western Chorus Frog) on and within 120 m of the Project location
  - woodlands on and within 120 m of the Project location as animal movement corridors
- woodlands on and surrounding the Project location
- wetland communities on the Project location.

### 6. References

Hatch Ltd. 2010a. Glendale Solar Project – Natural Heritage Records Review. Prepared for Northland Power Inc. on behalf of Northland Power Solar Glendale L.P. August 2010.






Hatch Ltd. 2010b. Glendale Solar Project – Water Body Site Investigation Report. Prepared for Northland Power Inc. on behalf of Northland Power Solar Glendale L.P. August 2010.






# Appendix A

Site Investigation Field Notes



Northland reactions Reserved Served Served Reaction Reaction and the served Reaction Reaction Reactio	Burner Contractor - Pro Leto



No.		
that we we want	Hard Soft	No Page D of G
Buttempt	1234	Land and while and a second second second
town than sp.	A	pidyaun
Bristly Black Currant	0	abut ath and paur
Ashsp		724 BAT- 049 - "Prism" Smaps
Bur Dala	R	tauthorn 1
PricklyAth Forn sp	A	the sewaped 111
Bandbarry Maple Sp.		witcach 1
Virginia Tresper		4234
Ziverbank ziepe While Asy	A	
grossiderny sp. Strowberry sp		Block Arch R R Regolarry
Heal-All Buckthain	0	Baldennia.
Company Apple	00	
ALLY SP Busshield		
Elm Leiland Agrimmy		
borneblen		and and the second se

NProject à 6 lendale plury Dateocation Boundary Red Page	No
- Date June 21,2010 Time 1930-2000	
	1 And in Mos-Spic
800 - 30%	
Beginfort Wind Scale !!	
. Temp: 1800	
Bobelink	- 1000 huge pres with sping there sopration
- American Roben	
Red-tailed hawl (pair)	<u>─</u> <u></u>
· · · · · · · · · · · · · · · · · · ·	
	real daver
	While closed
	While clored
- Jate: Jule 22, 2010	- Com Marcin
- Time: 0830 - 1930 (11.0 his)	
<u>~%cd:50%</u>	Company tank the the
Beaufort wind Scale in 1	and day Hock Faul
Temp: 22°C	
deer hacks	
deer rarran (les pary)	
	V. Sector Contraction of the Con

No			
Date	No Date		
	East Wo		- · · · · · · · · · · · · · · · · · · ·
Sonall. Fruited builish			
Soch-Hermed bulguen		fall be	
wild paisnip		X-end dicus	
- frairant beathraw			
- aul-huiled redre		Suppercu SP	
Wine Sedge	romnen s	tre woers	
Fox ccdps	Red or since	nash	
Spile rush	LILL dr		
dripy flightno	Thurbal		
soldencod sy	1/VI SI CI CO	ar-ceoer	
- WILDINSP		d sp. / AN	
siden red je	b the sp		
trembling arben raplinges narrow leaved mandowrite et	L Kos e e	linh IIII	
anoni-leaved madowrite et			
	100 wood		
baham poplar coplings	haw the a	a MAN SIAND	
	While old	1 diac	
	wild sere and		
	r annah	eltopolica	
		on concerto	
	hetter envel	et nicht flad b	
	- Adding	- Jada	
	black ne	2 d. A.	
	Secreto		
	L bound - Quit	ted manuelar	
	foxslove b	peard ponque	
	V. V.		and the second secon

· .

	77																								
	1.8				Page				 e							 ,				F	Page			· · · · · · · ·	···· <sup>*</sup>
	m	21st soils	. *					<b>D</b> 0.		181		a.e.			÷							-			
	car	haso -	phickod	4			П	Τ		Ĩ														_	
A STATE OF STATE	ba	wood							sai	ne	- 11	2693	20	, ,	1P	Ľ			P	Ĩ	Ĩ	~	e.	(2) 	2
	<u></u>	thorn	Capen ( we)	(0)				-	da					m	$\downarrow$	ι,	4						$\downarrow$		
and the state	- coomon	1 kow coc	(open	ncies)				Ţ	oci	4	4	, i l			$\downarrow$			$\downarrow\downarrow$		$\square$		$\square$	$\downarrow$		·
1777-1777	·1	nrole fl	mering	cap be	(					1	ļļ			-								╘	╇		
and and and and		tojuon	50,					F	656	<u> </u>	·n	<u>0 - /-</u>	4		d.	ŝ				$\square$		┝╌┝	$\downarrow$		<b></b>
vi rezzante										Ro	4.4	e	L	$\sim$	╇	Ĺ				┝			$\downarrow$		$\square$
	ŕ	Buttern	A 18	05224	22					Ba	مىرك	مالا	9		$\downarrow$	_		$\downarrow$		┝┼		┝╌╟╴	$\downarrow$		
	4		· · · · · · · · · · · · · · · · · · ·	499392	a					ĸ	de	bł	C	æ	4	- â/	4	$\square$		┞┦		┝╌┝	┥┥	_	
Contraction of the second		Sugar	paple							Å.	44	_0	4		╄╋			╇		$\left  \right $		┝┼	╇		
	<b>7</b>	Sugar black thate le	to-					<u> </u>	1	4	44	~ <u>~</u> /		_(	<u>, j</u>	_		╄		╞	_	$\left  - \right $	+	_	
	ζυ	thate le	the				Щ	0X	47	<u>P</u> A	ma	<u>a a</u>	-		4	da	A.	┿╋	(h	هي ا	fe.	02	4	_	
	A						4	1	┝╌┠╍	- 12	٢٥٢	4-	el	m	┽┼	╇		+	_	┢┼	_	┝┼	┥┥	_	
	ň								┝╌┝─	ĻΙ	Juk		le	┝╌┝╴	╇╋	_	┝╌┼╴	+	+	┼┼			┥┥	_	
	<u>/</u>	· · · · · ·							$\left  \right $	ļļ	Buh	ye,	14	6	h	_ <u>/</u> _	4	et	200	┢┤	4	₹_{	┥┥		$\vdash$
State of the second	^									┝┼╴	╋	╋╋	╉	┝┼╴	┼┽	_	┝┼	┼┼	-	┝┤	╋	$\left  \right $	╉	-	$\left  \right $
	1					<u> </u>			$\left  \cdot \right _{T}$	┝┼	┼┼	┽╋	+-	┝╌┝	╋		┢─┢╴		_	+		$\left  \cdot \right $	╉┥		
Ţ										$\left  \right $	╋	╉	_	┝╌┝╴	╉╋		┝┼╴	╂╢		┼┼	╋	┢╂			<u></u> }∙
SALE OF	<u>r</u>									$\vdash$	┿╋	╋╋	╋	┝┼╴	┼╌┼	╉	┝╌┝╴	┿┥		┿┥		┢╍┢	┽┥		$\vdash$
	ř						4			┢┼	+	╺┼╌┼		┝╌┼╴	╉╋	+	┝╋	+	+	╆┥		┢╌╋	╉		$ \rightarrow $
					· ·					┢┼	╉	╋		┢╋	╋		┢╌┢╴	++	╈	+	╈	$\square$	╉┫	$\neg$	$\rightarrow$
	<b>*</b>									┢╴┢	╈	++	╋	┢╋	╈		┝┝	╋	-	$\square$	$\neg$	$\square$	╉┥		
		+								$\left  \right $	++	╉╋	╈	┢╌┢╴	+		$\mathbb{H}$	╈	$\neg$	$\uparrow \uparrow$	$\uparrow$	$\parallel$	╈	+-	
1000 - 1000 - 1000			+								╈	╈	╈	┢╋	╈		┢┼┢			T	╈	$\uparrow \uparrow$	+		
11	<u></u>	<b></b>		i	_L	1. <u>, , , , , , , , , , , , , , , , , , ,</u>	<u> </u>			<u></u>		<u>l</u> l		<u>.                                    </u>	l	ł	1	l				<u></u>	لسلب	<b>I</b>	
8 U														- <i>201</i> -2				10000				0.540			

F	age	Page
Rocie elm	anada vide	
Cech maple dojno d	Ford hourse	1. ralk
doima	there leged	hipatica
Anna Anole	Stekse solopeden	
	wid concept i	Kla IIIIIII
	Halleborne	
		1 ader
	Harat Beels	hand 1
	production man	Clower .
Foreit	minute lappice	
	churching kne	
Laure Rock anteropy		
Reference (0)	Trillright For (	
-ambling Miden	nanap le -	
Fransly Mper American Beech		┤┠┧┧╎╽╽╷╷╷╷
Surar Marole		<u><u></u><u></u><u></u><u></u><u></u><u></u><u></u><u></u><u></u><u></u><u></u><u></u><u></u><u></u><u></u><u></u><u></u><u></u><u></u></u>
Surai Maple		<u><u></u><u></u></u>
1 conword		<u>┥┼┿╀┾┼┼┼┽┽┽┽┽┤</u>
		<u>┥┥┥┥┥┥┥┥╷╷╷╷╷╷</u>
Shapbank hickory Bitterand hickory Bod for ear Ash Basswood		<u><u></u><u></u><u></u><u></u><u></u><u></u><u></u><u></u><u></u><u></u><u></u><u></u><u></u><u></u><u></u><u></u><u></u><u></u><u></u></u>
Red/men Ash		<u><u></u><u></u></u>
Basswood		┫╋╋╋╋╋
blue cohosh GA		┨┨┨┨┨┨
While chaneberg ? blood no 1		<mark>┥<mark>┫╋╋╋╋╋╋╋╋╋╋╋╋╋╋╋╋╋╋╋╋╋╋╋╋╋╋╋╋╋╋╋╋╋╋╋</mark></mark>
hlund and I		

. . .

No	
DatePagePagePagePage	·····
Schul Alea Carole Icate TETTILLE	
Scrub Areq_ course cast I law- yorg appar	
Basswood vivelburk glape willow sp.	
- Sugar Maple Soudianod (p. (A) Edga	
the scanes level occurrent of the second states	
stacharn annac. oxicus dauge len participation of the second	
Binterne purpt France icy	
White Arm?	
Bur Oak Yusing sigger all after the	
TIDENT PLACE (D) black eye Justan Act so (giren )	4
while buch puckly as the space back de the figure	<u>~</u>
common apple (A) nettice / planet planet	
all (buc (M)	
anaxica elm	
- sharbly anguado a common purch har a common purch har a common purch har a common de la common	
	<b>╶┼┽┽┼┼</b> ┼
a card card card card card	
	╺┽┥┾┿┿┽
Compron contant Adda	·~/////
Benerick	╺╪┥╴┋╴┋╸
	┥
Supregard regeration	
5 there is survey and the second source of the second seco	
he had been here here here here here here here h	
D	

17			· · · · · · · · · · · · · · · · · · ·	
	NoPagePage.	No Date	Page	•
				т <sup>-`</sup>
	Back with area			<u> </u>
				j.,
	Blackage (A)			Ļ
onnarta da				L
And de Anna	Swamp milkneed			Ļ
unida contecha Secondaria	Swamp milkweed			Ļ
and the second secon	Willow			Ļ
	red origin			
na n	- spen wither area observed - Evidence of beaver achvily green for			
	Evidence of beaver activity			
	over for			Ŀ
				Γ.
and a second				Γ
				T.
				T.
	···			T
				ľ
				Ť
				Ť
				Ť
				Ť
1 th			<u>. F. Jundes has been been been been been been been bee</u>	
$\sim$		V PARTY AND A PARTY OF A		



## Appendix **B**

Natural Resource Solutions Inc. Wetlands Site Investigation





# Memo

Project No. 1145

To: Sean Male

From: David Stephenson

Date: July 7, 2011

#### Re: Glendale Solar Project Wetland Evaluation

The wetlands in the vicinity of the proposed Glendale Solar Project lands are unevaluated at this time. The new Natural Heritage Assessment Guide (NHAG) for Renewable Energy Projects (OMNR 2010) allows for the evaluation of these wetlands using Appendix C.

Our assessment of the unevaluated wetland complex, within the catchment area provided on the attached Catchment Area map in accordance with the appropriate sections of the Ontario Wetland Evaluation System for Southern Ontario (MNR 2002), is attached as Table 1. It is our understanding that this table will be used by Hatch to identify potential negative environmental effects and mitigations as required for preparation of an EIS as per the NHAG.

The field study approach taken by NRSI during the August 12, 2010 site visit included:

- Collection and review of background information on wetland-related natural features in the vicinity of the project location.
- Identification of all wetlands, evaluated and non-evaluated, within approximately 750m of the subject wetlands to assess the extent of wetland mapping that would be required to address whether wetlands in the vicinity of the project location would be complexed with other wetlands (i.e. to identify whether a 'string' of unevaluated wetlands occur between the subject wetlands and the nearest evaluated wetland).
- Conducted field surveys of subject wetlands on the project location as well as on neighbouring lands. This included mapping of wetland vegetation communities based on Ontario Wetland Evaluation System (OWES) Northern Manual as well as Ecological Land Classification (ELC), and recording all species of flora and fauna within the wetlands.

The field work focused on the wetlands within the project area. Most of the scores within Table 1 are drawn from the field work completed from the communities within the project area.

As part of Appendix C of the NHAG, we have completed an interspersion map covering the wetlands in the catchment area, and have attached the interspersion map with this memo.

It is assumed that this wetland complex would be provincially significant if a formal wetland evaluation was completed. The complex contains many individual wetlands that are part of a larger habitat network and corridor of natural communities. It is highly likely that significant species are found in this area because of its size and diversity of habitats.

I trust that this information is adequate. If any further information or clarification is needed please contact me.

Yours Sincerely, Natural Resource Solutions Inc.

- teleph-

David Stephenson, M.Sc., Senior Biologist

#### Work Cited:

- Ontario Ministry of Natural Resources. 2010. Natural Heritage Assessment Guide for Renewable Energy Projects. Ontario Ministry of Natural Resources.
- Ontario Ministry of Natural Resources. 2002. Ontario Wetland Evaluation System: Southern Manual. Third Edition, revised December 2002.

Appendix C Natural Heritage Assessment Guide Completed Analysis

Characteristic/		
Ecological		<b>•</b> •
Function	Evaluation Results	Scoring
Actual Wetland Size	Wetland 1:	
	= 8.48ha	
(ha)	Marsh, tall shrub swamp (M1, tsS1)	
	Wetland 2:	
	= 9.98ha	
	Coniferous swamp (cS11) Wetland 3:	
	= 1.77ha	
	Marsh (M2)	
	Wetland 4:	
	= 13.75ha	
	Coniferous swamp (cS12)	
	Wetland 5:	
	= 80.79ha	
	Marsh, tall shrub swamp, coniferous swamp (M3, M26, M4,	
	M5, M6, M9, M10, tsS2, tsS3, tsS4, tsS5, cS13)	
	Wetland 6:	
	= 3.28ha	
	Deciduous swamp (hS26)	
	Wetland 7:	
	= 1.12ha	
	Tall shrub swamp (tsS6)	
	Wetland 8:	
	= 0.37ha	
	Marsh (M26)	
	Wetland 9:	
	= 23.91ha Marsh, deciduous swamp (M7, hS27)	
	Wetland 10:	
	= 1.47ha	
	Marsh (M8)	
	Wetland 11:	
	= 4.26ha	
	Coniferous swamp (cS14)	
	Wetland 12:	
	= 0.1ha	
	Deciduous swamp (hS28)	
	Wetland 13:	
	= 1.26ha	
	Deciduous swamp (hS29)	
	Wetland 14:	
	= 0.23ha	
	Deciduous swamp (hS30)	

Table 1. Wetland Characteristics and Ecological Functions Assessment forRenewable Energy Projects

Wetland 15:	
= 1.8ha	
Deciduous swamp (hS31)	
Wetland 16:	
= 0.64ha	
Deciduous swamp (hS32)	
Wetland 17:	
= 1.01ha	
Deciduous swamp (hS33)	
Wetland 18:	
= 3.04ha	
Coniferous swamp (cS15)	
Wetland 19:	
= 3.0ha	
Deciduous swamp (hS34) Wetland 20:	
= 0.83ha	
= 0.05ha Marsh (M13)	
Wetland 21:	
= 0.34ha	
Marsh (M11)	
Wetland 22:	
= 0.3ha	
Marsh (M12)	
Wetland 23:	
= 42.85ha	
Marsh, coniferous swamp, deciduous swamp (M14, cS16,	
cS17, hS35, hS36, hS37)	
Wetland 24:	
= 22.85ha	
Marsh, coniferous swamp, deciduous swamp (M15, M16,	
cS18, hS38)	
Wetland 25:	
= 61.12ha	
Marsh, tall shrub swamp, coniferous swamp, deciduous	
swamp (M17, M19, M20, tsS8, cS19, cS20, cS21, cS22,	
cS23, hS39, hS40, hS42)	
Wetland 26:	
= 2.21ha	
Marsh (M18)	
Wetland 27: = 3.49ha	
Tall shrub swamp (tsS7)	
Wetland 28:	
= 14.67ha	
Tall shrub swamp, deciduous swamp (tsS9, hS41)	
Wetland 29:	
= 10.31ha	
Marsh, coniferous swamp, deciduous swamp (M21, M23,	
cS25, hS43)	

	Wetland 30:	
	= 3.63	
	Deciduous swamp (hS44)	
	Wetland 31:	
	= 0.92ha	
	Deciduous swamp (hS45)	
	Wetland 32:	
	= 2.28ha	
	Deciduous swamp (hS46)	
	Wetland 33:	
	= 0.73ha	
	Marsh (M22)	
	Wetland 34:	
	= 1.51ha	
	Deciduous swamp (hS47)	
	Wetland 35:	
	= 8ha	
	Marsh, deciduous swamp (M24, hS48, hS49)	
	Wetland 36:	
	= 6.9ha	
	Marsh, tall shrub swamp, coniferous swamp (M25, tsS10,	
	cS24, cS25)	
	Wetland 37:	
	= 7.05ha	
	Deciduous swamp (hS50)	
	Wetland 38:	
	=3.1ha	
	Deciduous swamp (hS51)	
	Total : 353.35ha	
Wetland	Calculations are provided below.	9.33
Туре		
	Fractional Area of Wetland Types:	
	Swamp:	
	Swamp (ha)	
	Total ha = 286.81	
	FA=286.81/353.35	
	=0.81	
	-0.01	
	Marsh:	
	Marsh (ha)	
	Total ha = $66.53$	
	- TOTAL HA = 00.00	
	FA =66.53/353.35	
Olto Tom	=0.19	
Site Type	Palustrine: 1.0*2 =2	2
Vegetation		
Communities	Number of communities with 1-3 forms: 38 = 21.5 pts	22

Proximity to other Wetlands	Hydrologically connected by surface water to other wetlands (same dominant wetland type), within 0.5 km	8
Interspersion	See Appended Interspersion Map. Total vertical: 36 Total horizontal: 46 Total = 82	15
Open Water Types	Open water occupies 5-25% of the wetland area, occurring in ponds of various sizes; vegetation occurs in dense patches or diffuse open stands. (Type 3).	14
Flood Attenuation (total)	Details of Flood Attenuation calculations are provided below.	100
Water Quality Improvement (Total)	Details of water quality improvement calculations are provided below.	2.37
Shoreline Erosion Control	Wetland is entirely palustrine.	0
Groundwater Recharge (Total)	Details of Groundwater Recharge calculations are provided below.	2
Species Rarity(Total)	No rare species noted during 2010 surveys within the wetland. <u>Section</u> 4.1.2.1 Breeding Habitat for Endangered or Threatened Species = none 4.1.2.2 Traditional Migration or Feeding Areas for an Endangered or Threatened Species = none 4.1.2.3 and 4.1.2.4 Provincially Significant Plant and Animal Species = none 4.1.2.5 Regionally Significant Species = none 4.1.2.6 Locally Significant Species = none 4.1.2.7 Species of Special Status = none	0
Significant Features and Habitats (Total)	Section: 4.2.1 Colonial Waterbirds = none 4.2.2 Winter Cover for Wildlife = none 4.2.3 Waterfowl Staging and/or Molting Area = none 4.2.4 Waterfowl Breeding = none	0
Fish Habitat (Total)	An unnamed tributary of the Glen Falloch Drain runs from the wetland at the northern end of the Project location. The Glen Falloch Drain itself also runs through a portion of the wetland complex, west of the Project location. The tributary of the Glen Falloch Drain is identified by the Raisin Region Conservation Authority (RRCA) as a Class C Drain under the Fisheries and Oceans Drain Classification System. Class C drains are permanent, warm water drains with no sensitive species or communities present. RRCA noted that this drain may provide baitfish habitat.	

	A visual aquatic habitat survey of the tributaries was conducted on June 22, 2010. The portion of the tributary running from the wetland does not appear capable of providing direct fish habitat since there was no defined channel, although there was evidence of annual surface flow due to the presence of meadow marsh vegetation within a shallow swale-like area leading from the wetland. Based on aerial photograph review, further downstream portions of the tributary channel do appear more well-defined and, therefore, may support baitfish communities. The portion of the tributary leading directly from the wetland would indirectly support downstream fish communities by buffering surface runoff, regulating hydrology and water quality and providing allochthonous inputs (organic matter).	
--	--	--

### Wetland Type Calculations:

1.1.2	WETLAND TYP	Έ	(Fractional Area = area	of wetlan	d type/total we	etland area)
		Fractio Area	onal			Score
	Bog			Х	3	0.00
	Fen			Х	6	0.00
	Swamp	0.81		Х	8	6.48
	Marsh	0.19		Х	15	2.85
					<i>,</i>	<b>.</b>
			Wet	land typ	e score (maxi	mum 15 points)

9.33

#### **Flood Attenuation Calculations:**

For example if 10 h	omplex including isolated wetlands, apportion the 100 points a a of a 100 ha complex is isolated, the isolated portion receives f 10. The remainder of the wetland is then evaluated out of 90	the maximum				
Step 1:	Determination of Maximum Score					
	Wetland is located on one of the defined 5 large lake (Go to Step 4) Wetland is entirely isolated (i.e. not part of a comple	U U				
X		All other wetland types (Go through Steps 2,3 and 4B)				
Step 2:	Determination of Upstream Detention Factor (DF)					
(a)	Wetland area (ha)	353.35				
(b)	Total area (ha) of upstream detention areas (include the wetland itself) Ratio of	353.35				
(c)	(a):(b) Upstream detention factor: (c) x 2	1.00				
(d)	= 2.00 (maximum allowable factor = 1)	1.00				

Step 3:		Determination of Wetland Attenuation Fa	ctor (AF)		
(a)		Wetland area (ha)		353.35	
(b)			e of catchment basin (ha) upstream of wetland		
		(include wetland itself in catchment			
		area)		2898.54	
		Ratio of		0.10	
(c)		(a):(b)		0.12	
(d)		Wetland attenuation factor: (c) x 10	1.2	1.00	
(u)		(maximum allowable factor =	1.2	1.00	
		(maximum anowable factor $=$ 1)			
		1)			
		Calculation of final			
Step 4:		score			
-					
(a)		Wetlands on large lakes or major rivers		0	
		Wetland entirely			
(b)		isolated		0	
(b)		All other wetlandscalculate as follows:			
(0)		* Complex Formula - Isolated			
	(c	portion	0.0	1	
	`	Initial Score	·	100 *	
		Upstream detention factor (DF) (Step 2)		1.00	
		Wetland attenuation factor (AF) (Step 3)		1.00	
		Final score: $[(DF + AF)/2]$ x Initial score		1.00	
		=		100.00	
		* Final			
	(c	score:=	100.0		
		*Unless wetland is a complex with isolate	ed portions (see		
		above).			
		Flood Attenuation	Score (movimu	m 100	
		points)		111 100	100
		points)			100
		16			
		10			

#### Water Quality Improvement Calculations:

Step 1:	Determination of maxim score	num initial
X	Wetland on one of the 5 d 5a) All other wetlands (Go th 5b)	lefined large lakes or 5 major rivers (Go to Step rough Steps 2, 3, 4, and
Step 2:	(WIF)	shed improvement factor on the fractional area (FA) of each site of the wetland.
(FA= area of	site type/total area of wetland)	Fractional Area
FA of palustr FA of lacustr		$\begin{array}{c ccccccccccccccccccccccccccccccccccc$
Step 3:	Determination of catchment (LUF) (Choose the first category the	land use factor at fits upstream landuse in the catchment.)
1)	Over 50% agricultural and/or urban Between 30 and 50% agricu	1.0
2)	x urban Over 50% forested or other n	0.8

#### Determination of pollutant uptake factor

(PUT)

#### Step 4:

Calculation of PUT is based on the fractional area (FA) of each vegetation type that makes up the total area of the wetland. Base assessment on the dominant vegetation form for each community except where dead trees or shrubs dominate. In that case base assessment on the dominant live vegetation. (FA = area of vegetation type/total area of wetland)

	Fractional					
FA of wetland with live trees, shrubs,	Area					
herbs or mosses (c,h,ts,ls,gc,m)	0.52	х	0.75	=	0.39	
FA of wetland with emergent, submergent						
or floating vegetation (re,be,ne,su,f,ff)	0.48	х	1	=	0.48	
FA of wetland with little or no vegetation (u)		x	0.5	=	0.00	
	Sur	n (Pl	U <b>T canı</b>	not e	xceed	
	1.0)	1				0.87

#### **Ground Water Discharge Calculations:**

#### GROUNDWATER 3.2.3 DISCHARGE

(Circle the characteristics that best describe the wetland being evaluated and then sum the scores. If the sum exceeds 30 points assign the maximum score of 30.)

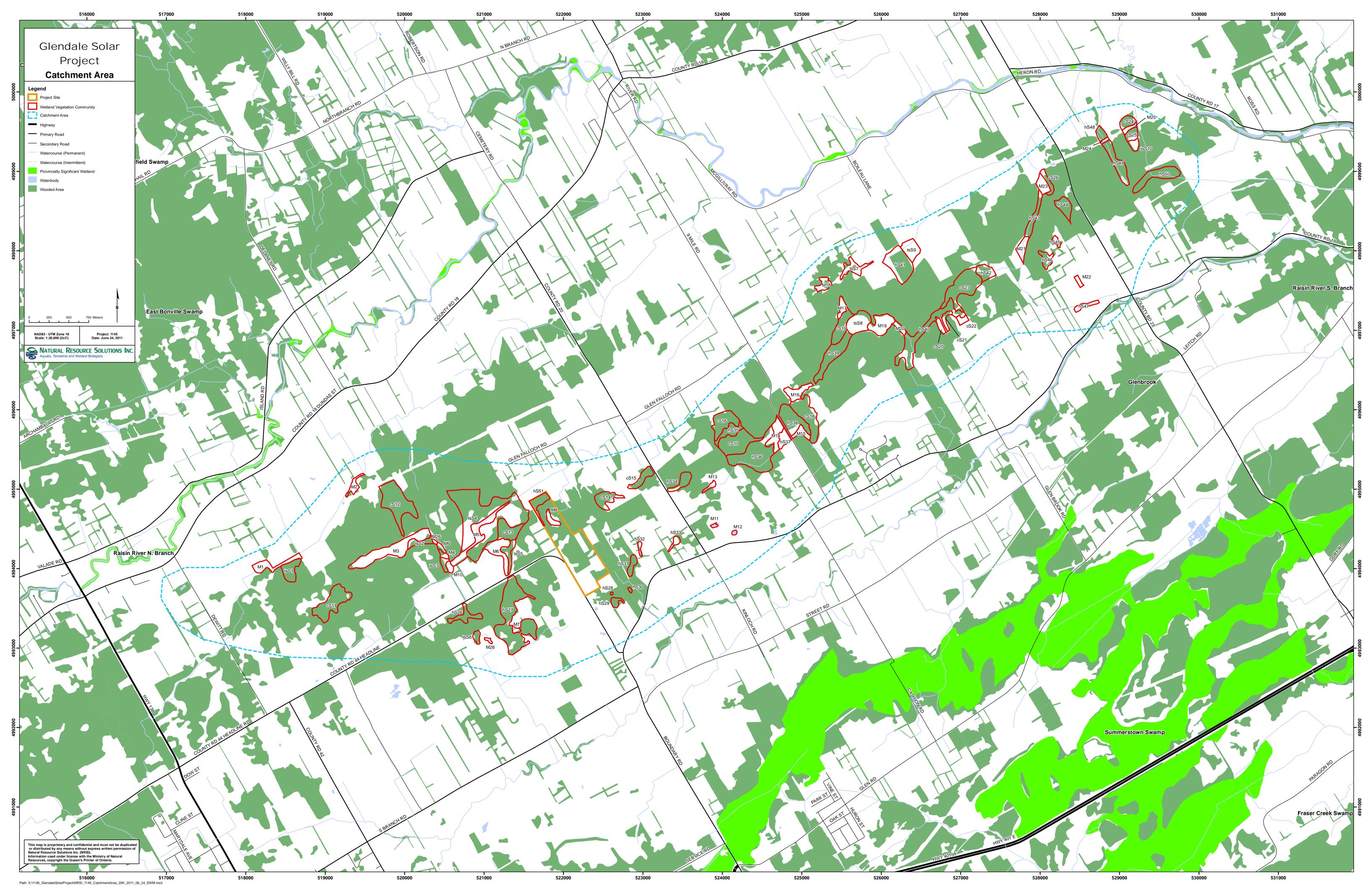
Wetland Characteristics	Potential for Discharge					
Characteristics	None to Little		Some		High	
			2) Swamp/Marsh =		3) Fen =	
Wetland type	1) Bog = $0$	0	2	2	5	
Topography	1) Flat/rolling = $0$		2) Hilly = 2	0	3) Steep = 5	
Wetland	Large (>50%) = 0	0	Moderate (5-50%)	0	Small "5%) = 5	
Area: Upslope Catchment Area		0	= 2	0		
		0			3) Extensive	
Lagg Development	1) None found $= 0$	0	2) Minor = 2	0	= 5	
Seeps	1) None = 0	0	2) = or < 3 seeps = 2	0	3) > 3 seeps = 5	
Surface marl deposits	1) None $= 0$	0	2) = or $< 3$ sites = 2		3) > 3 sites = 5	
Iron precipitates	1) None = 0	0	2) = or < 3 sites = 2	0	3) > 3 sites = 5	
Located within 1 km	N/A = 0	0	N/A = 0	0	Yes = 10	
of a major aquifer				0		
Totals		0		2		0

(Scores are cumulative maximum score 30 points)

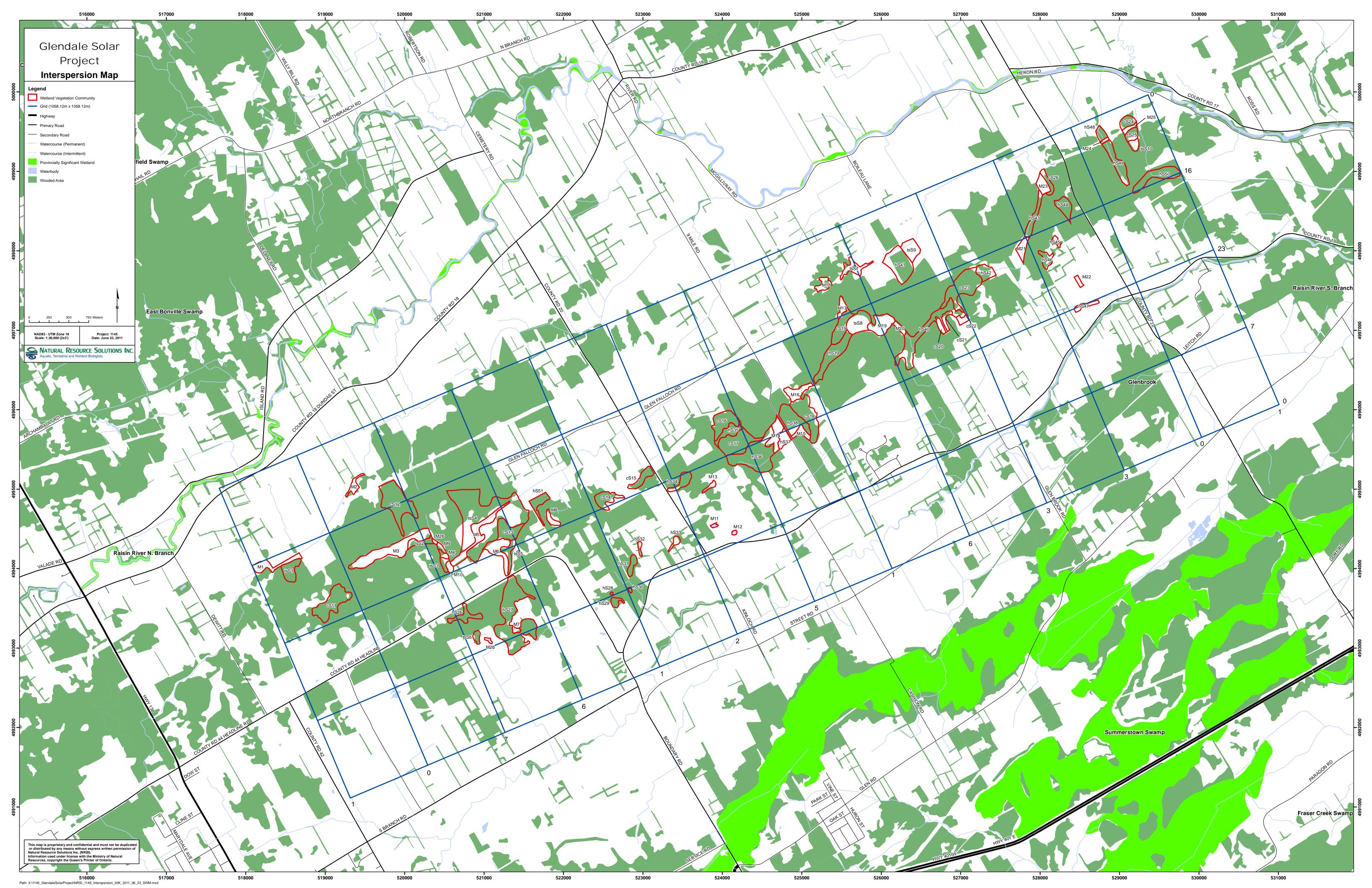
Groundwater Discharge Score (maximum 30 points)

2

Catchment Area Map



Interspersion Map



**Project Team** 

#### Project Team:

Member	Qualifications	Role
David Stephenson, MSc	Certified Wetland Evaluator Certified ELC Certified Arborist	<ul> <li>Project Management</li> <li>Field Survey</li> <li>Data Analysis, Evaluation, Reporting</li> <li>Natural Heritage Assessment Guide Appendix C – for revised catchment area (air photo interpretation, interspersion mapping, and evaluation)</li> </ul>
Kevin Dance, M.Sc.	Certified ELC	<ul><li>Field Survey</li><li>Data Analysis</li><li>Evaluation</li></ul>
Matt Ross, B.Sc FWT	Field Biologist	Field Survey
Cheryl-Anne Payette, B.Sc FWT	Field Biologist	<ul><li>Data Analysis</li><li>Evaluation</li></ul>
Shawn MacDonald, BSc	GIS Mapping	Mapping

**Field Data Forms** 

L	-
	5
Ĩ	-
Г	C

## NATURAL RESOURCE SOLUTIONS INC.

Aquatic, Terrestrial and Wetland Biologists

## Wetland Vegetation Communities

Project Name: Glendale	Project #: 1145
Observer(s): KSD. MR	
Date: Au 12,2010	Time (24h):8:38
Field #: a c	Weather: Precipitation: Ø Temp (°C): 8
Map Code: 9C MB	Wind Speed & Direction: Cloud %:
Wetland Type: M	Site Type: P Dominant Form: gC
% Open Water: 🔗	ELC Code: MAMM2
Photos:	I a second a second
Forms % (Circle those ≥25%)	Species (dominant species, secondary species, present species)
h	
dc,dh,ds ts	
ls willowsp	- ourole loose strife
ge golden red Sp.	Queen anne's lace, gratametica.
ne	JJ L
be \	
	Ital, hand stemed burnsh
ff	TICK I MANG STEMACE CON OS
f	
su	
m	
Rare Species (Local, Regi	ional, Wildlife Notes:
Provincial):	
	vone.
none	
SAR observations must also	include a specific UTM location.
	iferous trees; dh, dc, ds=dead trees/shrubs; ts=tall shrubs; Is=low
shrubs; <b>gc</b> =ground cover; <b>ne</b> =narr floating plants; <b>su</b> =submerged plan	ow emergents; <b>be=</b> broad emergents; <b>f</b> =floating plants; <b>ff</b> =free-
Wetland Type: S=swamp; M=mar	
wedding type. 0-swamp, wennar	sh; B=bog; F=fen

5	NATURAL	RESOURCE	SOLUTIONS	INC.
	Aquatic, Terrestri	al and Wetland Bio	logists	

Wetland Vegetation Co	mmunities
Project Name: Glendale	Project #: 1145
Observer(s): KSD, MR	
	Time (24h):
	Weather: Precipitation: Ø Temp (°C): [8
	Wind Speed & Direction: 3 Cloud %: 60
	Site Type: P Dominant Form: re
% Open Water: 🔿	ELC Code: MASMI-2
Photos:	
Farmer 9/ (Classic three >259/)	Species (dominant species, secondary species,
Forms % (Circle those 25%)	present species)
C TENNDING ASPEND,	Silvermade, elm Sp.
dc,dh,ds	
ts willowssa	
B red osien download	norious-leaved meadowsing
gc moush bedistran	
TRE Seder SP. Durde has	sestife, the pre-wead, honoset, spikerushsp.
0	plantain, unterplantain, water hemlock
	17-lenved cattery, black hullrush
ff	
f	
su	
m	
Rare Species (Local, Regio	nal, Wildlife Notes:
Provincial):	Deer-tk Cherry fueed meadowhawk wh-faced meadowhawk
	Cherry fuced medical
	wh-Faced meadow have a
	COYE EWRE
	CEDW EWAL
SAR observations must also i	nclude a specific UTM location.
Forms: h=deciduous trees; c=conife	erous trees; <b>dh, dc, ds</b> =dead trees/shrubs; <b>ts=</b> tall shrubs; <b>ls=</b> low
	w emergents; <b>be</b> =broad emergents; f=floating plants; ff=free-
floating plants; su=submerged plant	
Wetland Type: S=swamp; M=mars	
Site Type: L=lacustrine; P=palustrin	ie, R=riverine, IS=isolated

	-
5	5

## NATURAL RESOURCE SOLUTIONS INC.

Aquatic, Terrestrial and Wetland Biologists

#### Wetland Vegetation Communities

Project Name: Glendale	Project #: 1(45 /
Observer(s): KSD MR	
Date: Aug 12/10	Time (24h): 838
Field #: 8	Weather: Precipitation: Ø Temp (°C): 18
	Wind Speed & Direction: 3 / Cloud %: 60
	Site Type: P Dominant Førm: h
% Open Water: N/A	ELC Code:
Photos:	
Forma 9/ (Circle three >259/)	Species (dominant species, secondary species,
Forms % (Circle those >25%)	Mark > T. Aspen & Bitternet Hickory
C White Spruce White	
dc,dh,ds	
ts	
Is Alternate Dogwood	
ge Virginia Creyper, Rei	Rassbury False Solomon's Seal Spos. Forn
ne	
be	
re	
ff/	/
f	
su	
m	
Para Species (Legal Paris	wildlife Notes:
Rare Species (Local, Regio Provincial):	nal, Wildlife Notes: いののく Frog
Fiovincial).	
SAR observations must also in	nclude a specific UTM location.
	erous trees; dh, dc, ds=dead trees/shrubs; ts=tall shrubs; ls=low
	w emergents; be=broad emergents; f=floating plants; ff=free-
floating plants; su=submerged plant	
Wetland Type: S≑swamp; M=marsh	n; B=bog; F=fen
Site Type: L=lacustrine; P=palustrin	e; R=riverine; IS=isolated



# NATURAL RESOURCE SOLUTIONS INC. Aquatic, Terrestrial and Wetland Biologists

#### Wetland Vegetation Communities

oject Name: Glendale	Project #: 1145
bserver(s): KSD, MR	
ate: Aug 12/10	Time (24h): 839
eld #: 9	Weather: Precipitation: & Temp (°C):
ap Code:	Wind Speed & Direction: 3 Cloud %: 6 o
etland Type: N/A	Site Type: $P$ Dominant Form: $h$ /
Open Water: MA	ELC Code:
hotos:	
orms % (Circle those >25%)	Species (dominant species, secondary species, present species)
Green Til 7 The Days	word - Handline sugar I have
c,dh,ds	
Choke Cherry Stan	hura Sumae, Atternaty Dogwood
c Wild Siraubity St	min Mille, white bar berry Prickly Goosebo
e	
e	
U	
1	
Rare Species (Local, Regio Provincial): Butter out	nal, Wildlife Notes:
AR observations must also i	nclude a specific UTM location.
orms: h=deciduous trees; c=conife	erous trees; <b>dh, dc, ds=</b> dead trees/shrubs; <b>ts</b> =tall shrubs; <b>ls</b> =low w emergents; <b>be</b> =broad emergents; <b>f</b> =floating plants; ff=free-
/etland Type: S=swamp; M=marsh	h; B=bog; F≃fen

te Type: L=lacustrine; P=palustrine; R=riverine; IS=isolated

	~	~
-	-	2
C		5

## NATURAL RESOURCE SOLUTIONS INC.

Aquatic, Terrestrial and Wetland Biologists

## Wetland Vegetation Communities

Project Name: Glend	ale Project #: 1145
Observer(s): KSD, MR	
Date: Aug. 2/10	Time (24h): 838
Field #: /	Weather: Precipitation: Ø Temp (°C): 18
Map Code: acH	Wind Speed & Direction: 3 Cloud %. 60
Wetland Type: M	Site Type: P Dominant Form: AC
% Open Water: none	ELC Code: MAMM2-5
Photos:	
Forms % (Circle those ≥25%	
	Sreen Ash
ne <u>edse sp.</u> be fe ff su m	cancela gellennod
Rare Species (Local, Reg Provincial):	AMGO
SAR observations must also	o include a specific UTM location.
	niferous trees; <b>dh, dc, ds</b> =dead trees/shrubs; <b>ts</b> =tall shrubs; <b>ls</b> =low rrow emergents; <b>be</b> =broad emergents; <b>f</b> =floating plants; <b>ff</b> =free- ants; <b>m</b> =mosses
Wetland Type: S=swamp; M=ma	arsh; <b>B</b> =bog; F=fen
Site Type: L=lacustrine; P=palus	trine; R=riverine; IS=isolated



Solutions Inc.

#### Wetland Vegetation Communities

Project Name: Glendale	Project #: //45
Observer(s): KSD . MR	
Date: Aug, 12/10	Time (24h): 838
Field #: 2 d	Weather: Precipitation:
Map Code: h S	Wind Speed & Direction: 3 Cloud %: 60
Wetland Type: .5	Site Type: 👂 Dominant Form: 🍾
% Open Water:	ELC Code: SWDM4-5
Photos:	
Forms % (Circle those <u>&gt;25%)</u>	Species (dominant species, secondary species, present species)
6) Trembling of spen, gre	en Ash, bitternut, butternut
gc <u>gvass</u> <u>p</u> , wild ne be re_brleaved catte ff f su	L-osierdegwood, chokecherry Larsley, purple loostrife, boneset il, black bulrush
m	
Rare Species (Local, Regio Provincial): Butternut — 7 identif	Entry whitaced weadowlawic
SAR observations must also in	nclude a specific UTM location.
Forms: h=deciduous trees; c=conife	erous trees; <b>dh, dc, ds</b> =dead trees/shrubs; <b>ts</b> =tall shrubs; <b>ls</b> =low w emergents; <b>be</b> =broad emergents; <b>f</b> =floating plants; <b>ff</b> =free-
Wetland Type: S=swamp; M=marsl	
Site Type: L=lacustrine: P=palustrin	e; R=riverine; IS=isolated

Aquatic, Terrestrial and	SOURCE SOLUTIONS INC. Wetland Biologists	Aquatic, Terrestrial ar	ESOURCE SOLUTIONS INC. nd Wetland Biologists
Wetland Vegetation C	ommunities	Wetland Vegetation	Communities
Project Name: Glendal			
Project Name: Stenjul	Project #: (145	Project Name: Glende	roject #: /
Observer(s): KSD, MR		Observer(s): KSD, M	
Date: Aug, 12/10	Time (24h): \$3\$	Date: Aug, 12/10	Time (24h):838Weather:Precipitation:
Field #: 26	Weather: Precipitation: 6 Temp (°C); 8		
Map Code:	Wind Speed & Direction: 3 Cloud %: 60		
Wetland Type: M	Site Type: P Dominant Form: 9C	Wetland Type: M	
% Open Water: none	ELC Code: MAMM 2	% Open Water: None	ELC Code: MAMM 1-2
Photos:		Photos:	
	Species (dominant species, secondary species,	Forme 9/ (Circle these > 25	Species (dominant species, s
Forms % (Circle those 25%)	present species)	Forms % (Circle those >25	5%) present spec
n		- 11	
dc,dh,ds		dc,dh,ds	
ts		ts	
Is willow so.		ls	
gc) soldenrod so.	Queen-annes-lace, great anyclica, prictly !	et-nce ge	
ne purple loostrit	Ce	ING I SULFE LASLA SU	),
	X	be harrow leaved	olantain
be la la land Cal	tail, havd stemmed bulrush	(Re) broad-leaved	Cathail
ff	torry , hava startice builtish	ff	
f		f	
su		su	
m		m	
Rare Species (Local, Regi	ional, A	Rare Species (Local, R	egional, Wildlife
Provincial):	JUL JA	Provincial):	Deer-tk
	EAKI Red admiral		Rarroon tk
	EARL Cubbage white		Rarroom TIC
hove	ant & Swallowinit	none	leepard freg
	COGP DIME.		
SAR observations must also	include a specific UTM location.	SAR observations must a	so include a specific UTM location.
	iferous trees; dh, dc, ds=dead trees/shrubs; ts=tall shrubs; ls=lo	w Forms: h=deciduous trees; c=	coniferous trees; <b>dh, dc, ds=</b> dead trees/shr
	ow emergents; <b>be</b> =broad emergents; <b>f</b> =floating plants; <b>ff</b> =free-		narrow emergents; be=broad emergents; f=f
floating plants; su≍submerged pla	nts; m=mosses	floating plants; <b>su</b> =submerged	plants; m=mosses
Wetland Type: S=swamp; M=mar Site Type: L=lacustrine; P=palustr		Wetland Type: S=swamp; M=r Site Type: L=lacustrine; P=pale	

sts es Project #: // 45

Observer(s): KSD, MR	
	Time (24h): <i>영</i> 3 중
	Weather: Precipitation: $\bigcirc$ Temp (°C): / 8
	Wind Speed & Direction: 3 Cloud %: 60
Wetland Type: M	Site Type: 🏳 Dominant Form: 🔿 🖉
% Open Water: none	ELC Code: MAMM1-2
Photos:	
Forms % (Circle those ≥25%)	Species (dominant species, secondary species, present species)
h c	
dc,dh,ds	
ts	
ls	
he spikerush sp.	
he he may leaved of	entain
be harrow leaved pli Re) broad-leaved rate	1401
ff	1 1-st 1
f	
su	
m	
Rare Species (Local, Region	nal, Wildlife Notes:
Provincial):	Deer-tk Rarroom tk leogard Fres
	C com tk
none	Kalloon
norie	leepard tray
SAR observations must also ir	nclude a specific UTM location.
	rous trees; <b>dh, dc, ds=</b> dead trees/shrubs; <b>ts=</b> tall shrubs; <b>Is=</b> low v emergents; <b>be=</b> broad emergents; f=floating plants; ff=free- s; m=mosses
Wetland Type: S=swamp; M=marsh	D have E-fee
wettand Type: 5-swamp, wi-maising	; B=bog; F=ten

RATURAL RESO	URCE SOLUTIONS INC.
Wetland Vegetation Co	
Project Name: Glendale	
Observer(s): KCD MP	Project #: //4 5
FILIN	Time (24h):
10-10-	
T	
	Site Type: D Dominant From
	ELC Code: MAMMI-3
Photos:	PARM/1-3
Forms % (Circle those ≥25%)	Species (dominant species, secondary species, present species)
h green ash, blac	k Ash
c	
dc,dh,ds	
ts alternate-leaved do	Sulded
s hannyberry	Indianal II and
a loc me ween, spot	ted jewelwced, bune set
ne) reed runary p	
be bread-tenved rath	at giant burreed
f leser duckweed	, hand stemmed bulrush, soft stemmed bulrus
	( lemina minor )
SU	
n	
Rare Species (Local, Region	
Provincial):	Menanch Benver- aldetrees cuidow
	Monarch Benver- oldstrees cutdow
	Monarch Benver- otherforces compu While faced Mondowhank in open andorate Fragice for than
	tragice ter than
AR observations must also inc	
	bus trees; <b>dh, dc, ds=</b> dead trees/shrubs; <b>ts=</b> tall shrubs; <b>is=</b> low
hrubs; gc=ground cover; ne=narrow e oating plants; su=submerged plants;	emergents; be=broad emergents; f=floating plants; ff=free-
Vetland Type: S=swamp; M=marsh;	B=bog; F=fen
ite Type: L=lacustrine; P=palustrine;	