

McCann Solar Project

Draft Natural Heritage Site Investigations Report April 11, 2011





Northland Power Inc. on behalf of Northland Power Solar McCann L.P. Toronto, Ontario

DRAFT Natural Heritage Site Investigations Report

McCann Solar Project

H334844-0000-07-124-0133 Rev. 0 April 11, 2011

Disclaimer

This report has been prepared solely for the use of Northland Power Inc., who is submitting this document to the Ministry of the Environment as part of the Renewable Energy Approval process. This document is in DRAFT form and subject to further revision. The content of this document is not intended for the use of, nor is it intended to be relied upon by any person, firm or corporation.



Project Report

April 11, 2011

Northland Power Inc. McCann Solar Project

DRAFT Natural Heritage Site Investigations Report

Table of Contents

1.	Introduction	3
	1.1 Project Description	3
	1.2 Legislative Requirements	
0		
2.	Summary of Results of Records Review	4
3.	Site Investigation Methodology	7
	3.1 Hatch Site Visits	7
	3.1.1 Site Investigation 1	
	3.1.1.1 Date, Time, and Duration of Site Investigation	
	3.1.1.2 Weather Conditions During Site Investigation	
	3.1.1.3 Name and Qualifications of Person Conducting Site Investigation	
	3.1.2 Site Investigation 2	
	3.1.2.1 Date, Time, and Duration of Site Investigation	
	3.1.2.2 Weather Conditions During Site Investigation	
	3.1.2.3 Name and Qualifications of Person Conducting Site Investigation	
	3.2 Natural Resource Solutions Inc. Site Investigation	
	3.2.1 Date, Time, and Duration of Site Investigation	
	3.2.2 Weather Conditions during Site Investigation	
4.	Results of Site Investigation	
	4.1 Vegetation Observations	9
	4.2 Wildlife Observations	4
	4.2.1 Wildlife Habitat1	
	4.2.1.1 Habitats of Seasonal Concentrations of Animals1	
	4.2.1.2 Rare Vegetation Communities or Specialized Habitat for Wildlife	
	4.2.1.3 Habitat of Species of Conservation Concern	
	4.2.1.4 Animal Movement Corridors	4
5.	Conclusions24	4
6.	References	5
An	pendix A Site Investigation Field Notes	
	pendix A Natural Resource Solutions Inc.	
лþ	Wetland Evaluations	
	WELIAHU EVALUALIUNS	





List of Tables

Table 2.1	Summary of Records Review Determinations	4
Table 4.1	Wildlife Species Observed on the McCann Property1	5

List of Figures

Figure 1.1	Project Location and Natural Heritage Features	5
Figure 4.1	Typical View of the Pasturelands of the Project Location	10
Figure 4.2	Hedgerows of the Project Location	11
Figure 4.3	Woodland on the Project Location	12
Figure 4.4	Open Scrubland within 120 m of the Project Location	13
Figure 4.5	Marshland Southeast of the Project Location	14
Figure 4.6	Midland Painted Turtle on McCann Road Southeast of the Project Location	17
Figure 4.7	Rock Pile on the Project Location	20



1. Introduction

1.1 Project Description

Northland Power Solar McCann L.P. (hereinafter referred to as "Northland") is proposing to develop a 10-megawatt (MW) solar photovoltaic project in the Township of Rideau Lakes, titled McCann Solar Project (hereinafter referred to as the "Project"). The Project will be located on approximately 40 hectares (ha) of land, located just south of Big Rideau Lake in the Township of Rideau Lakes, within the United Counties of Leeds and Grenville (Figure 1.1).

1.2 Legislative Requirements

Ontario Regulation (O. Reg.) 359/09 – *Renewable Energy Approvals Under Part V.0.1 of the Act,* (herein referred to as the REA Regulation) made under the *Environmental Protection Act* identifies the Renewable Energy Approval (REA) requirements for renewable energy projects in Ontario. Per Section 4 of the REA Regulation, ground mounted solar facilities with a name plate capacity greater than 10 kilowatts (kW) are classified as Class 3 solar facilities and require a REA.

Section 26 of the REA Regulation requires proponents of Class 3 solar projects to undertake a natural heritage site investigation for the purpose of determining

- a) whether the results of the analysis summarized in the Natural Heritage Records Review report prepared under subsection 25 (3) are correct or require correction, and identifying any required corrections
- b) whether any additional natural features exist, other than those that were identified in the [natural heritage records review] report prepared under subsection 25 (3)
- c) the boundaries, located within 120 m of the project location, of any natural feature that was identified in the records review or the site investigation
- d) the distance from the project location to the boundaries determined under clause (c).

Natural Features are defined in Section 1.1 of the REA Regulation to be all or part of

- a) an area of natural and scientific interest (ANSI) (earth science)
- b) an ANSI (life science)
- c) a coastal wetland
- d) a northern wetland
- e) a southern wetland
- f) a valleyland
- g) a wildlife habitat, or
- h) a woodland.



Subsection 3 of Section 26 of the REA Regulation requires the proponent to prepare a report setting out the following:

- 1. A summary of any corrections to the report prepared under subsection 25 (3) and the determinations made as a result of conducting the site investigations under Subsection 1.2.
- 2. Information relating to each natural feature identified in the records review and in the site investigations, including the type, attributes, composition and function of the feature.
- 3. A map showing
 - i. the boundaries mentioned in clause 1.2 (c)
 - ii. the location and type of each natural feature identified in relation to the project location
 - iii. the distance mentioned in clause 1.2 (d).
- 4. The dates and times of the beginning and completion of the site investigation.
- 5. The duration of the site investigation.
- 6. The weather conditions during the site investigation.
- 7. A summary of methods used to make observations for the purposes of the site investigation.
- 8. The name and qualifications of any person conducting the site investigation.
- 9. Field notes kept by the person conducting the site investigation.

This Natural Heritage Site Investigation Report has been prepared to meet these requirements.

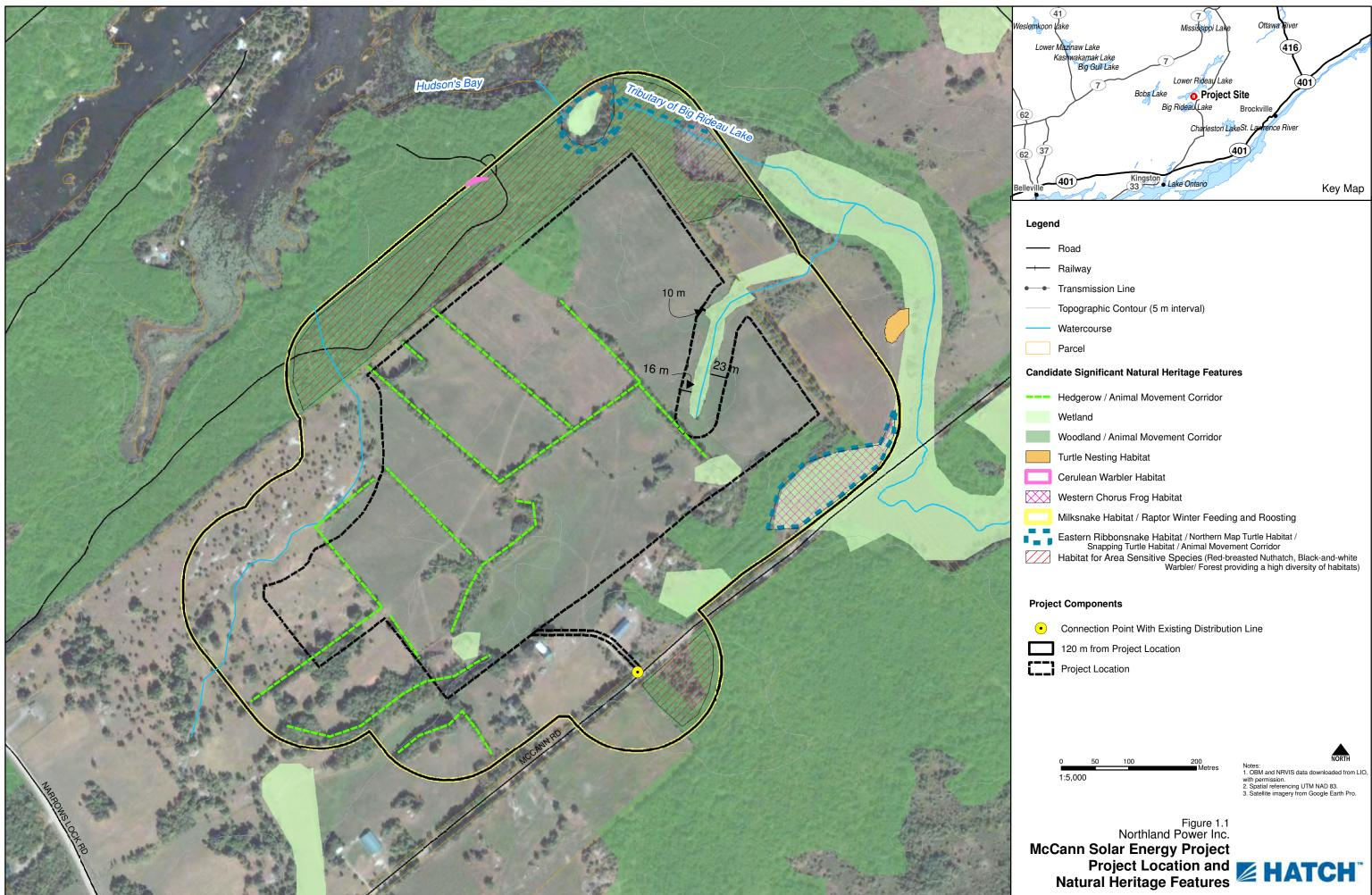
2. Summary of Results of Records Review

Table 2.1 summarizes the results of the records review (Hatch Ltd., 2010a).

 Table 2.1
 Summary of Records Review Determinations

Determination to be Made	Yes/No	Description
Is the Project in a natural feature?	Yes	There is a woodland identified on the
		Project location
Is the Project within 50 m of an ANSI (earth science)?	No	The nearest earth science ANSI is located several kilometres from the Project location.
Is the Project within 120 m of a natural feature that is not an ANSI (earth science)?	Yes	The Project location is located within 120 m of wetlands and woodlands.







Back of Figure



3. Site Investigation Methodology

3.1 Hatch Site Visits

3.1.1 Site Investigation 1

- 3.1.1.1 Date, Time, and Duration of Site Investigation
 - Date: May 17, 2010
 - Start Time: 0835 hours
 - Duration: approximately 3.5 hours


3.1.1.2 Weather Conditions During Site Investigation

- Temperature: 14°C
- Beaufort Wind: 1
- Cloud Cover: 0%

3.1.1.3 Name and Qualifications of Person Conducting Site Investigation

Sean K. Male, M.Sc. is a Terrestrial Ecologist specializing in assessments of terrestrial habitat, flora and fauna. Sean received his Bachelors of Science (Honours) in Biology from Queen's University, where he completed his Honour's thesis under Dr. Raleigh J. Robertson, studying the impacts of nestbox density in Tree Swallows (*Tachycineta bicolor*) on nest-building behaviour. He then completed a Master's of Science degree in the Watershed Ecosystem Graduate Program at Trent University under Dr. Erica Nol. Sean's thesis focussed on examining the impacts of a Canadian diamond mine on a population of breeding passerines. For his thesis, Sean spent two summers in the Canadian arctic studying populations of Lapland Longspurs (*Calcarius lapponicus*) around the Ekati Diamond Mine, located 300 km northeast of Yellowknife. While at Trent, Sean participated in the Northern Saw-whet Owl (*Aegoius acadicus*) Migration Banding Project at the Oliver Centre. Following his time at Trent, Sean participated in the Landscape Monitoring Program and was involved in a study of the impacts of woodlot size on breeding birds.

Sean joined Hatch as a Terrestrial Ecologist in 2006. Since joining Hatch, Sean has participated in several environmental assessments for hydro and wind power developments. He has developed and implemented baseline monitoring and impact assessment programs for both terrestrial wildlife and plant communities, including detailed bird and bat studies for several wind power developments, including the proposed 100-MW Coldwell Wind Power Development near Marathon, Ontario, a proposed 20-MW facility near Port Dover, ON, and a proposed 110-MW wind facility in southwestern Ontario. Sean has also conducted terrestrial and wetland vegetation surveys for several proposed hydropower projects totalling over 40 MW in southern and northern Ontario and has participated in fisheries surveys for several of these projects.





3.1.2 Site Investigation 2

3.1.2.1 Date, Time, and Duration of Site Investigation

- Date: October 14, 2010
- Start Time: 0900 hours
- Duration: 5 hours

3.1.2.2 Weather Conditions During Site Investigation

- Temperature: 14°C
- Beaufort Wind: 2
- Cloud Cover: 80%

3.1.2.3 Name and Qualifications of Person Conducting Site Investigation The site investigation was completed by Martine Esraelian.

Martine Esraelian, B.Sc. is an Environmental Scientist specializing in species at risk and terrestrial ecosystems. She has a B.Sc. from Trent University where she specialized in Conservation Biology and Ecological Management and an Ecosystem Management Technician diploma from Sir Sandford Fleming College. During her time at Trent University, she completed a 1-yr internship with the Ministry of Natural Resources (MNR) which involved developing a genetic-based protocol for the extraction of DNA from unknown turtle eggshells to assist with species identification. The project entailed extensive molecular genetics research and intensive lab work to develop a protocol able to supplement existing conservation management practices.

She offers expertise across the full breadth of the field from environmental assessments and technical analysis of environmental data to conservation management, corporate and government consulting, and community outreach. Martine has liaised with all levels of government, the community, and a portfolio of clients that includes consulting firms, planners, and high-profile developers. She has both technical and hands-on experience conducting site investigations (terrestrial and aquatic), evaluations of significance, environmental and agricultural impact studies, constraint analyses, water quality and soil assessments, species at risk, wildlife management and fisheries studies to meet regulatory requirements.

Martine has a wide range of field experience related to terrestrial and aquatic ecosystems and species at risk. She has conducted reptile and amphibian surveys, small-mammal trapping, benthic invertebrate monitoring and fisheries inventories (seine netting and electrofishing). She has conducted detailed natural areas inventories which involve species identification of flora and fauna, vegetation community mapping, identifying rare vegetation communities and significant wildlife habitats.

Martine has project management and fieldwork experience for a number of species at risk monitoring projects. Some of the species she has been involved with include: fowler's toad, eastern massasauga rattlesnake, eastern ratsnake, queensnake, eastern ribbonsnake, milksnake, blanding's turtle, map turtle, spotted turtle, snapping turtle, Jefferson salamander, northern dusky and mountain alleghany dusky salamander, butternut, flowering dogwood, swamp rose mallow and spoon-leaved moss.





Martine is a certified Butternut Health Assessor and also holds a certificate in the Ecological Land Classification (ELC) system.

3.1.3 Survey Methods

Lands on and within 120 m of the Project location were searched by the observer on foot in order to document natural features. Photographs of the site were taken. Any observations of wildlife, vegetation, or natural features were noted.

A copy of the field notes kept by the observers is provided in Appendix A.

3.2 Natural Resource Solutions Inc. Site Investigation

Natural Resource Solutions Inc. (NRSI) conducted a site investigation in order to determine boundaries and evaluate significance of wetland communities. Names, qualifications and survey methodologies are identified within their report provided in Appendix B.

3.2.1 Date, Time, and Duration of Site Investigation

- Date: August 10, 2010
- Start Time: 12:00 hours
- Duration: 5 hours

3.2.2 Weather Conditions during Site Investigation

- Temperature: 30°C
- Beaufort Wind: 2 (5.6 to 11 km/h)
- Cloud Cover: 30%

4. Results of Site Investigation

4.1 Vegetation Observations

The Project location is composed predominantly of agricultural lands, predominated by grasses used for cow pasture (Figure 4.1). Grasses on the Project location are intermixed with weeds common to these habitats, such as clover and hawkweed.





McCann Solar Project DRAFT Natural Heritage Site Investigations Report



Figure 4.1 Typical View of the Pasturelands of the Project Location

Hedgerows

Hedgerows are commonly found within agricultural landscapes and are described as linear corridors that separate one piece of land from another and are dominated by shrub and tree species. The vegetation observed within all of the hedgerows was consistent throughout the Project location and lands within 120 m. The dominant tree and shrub species included maples (*Acer* sp.), Basswood (*Tilia americana*), and Prickly Ash (*Zanthoxylum americanum*) (Figure 4.2). These hedgerows, though identified as wooded areas on LIO mapping, are not considered to be woodlands according to the definition within O. Reg. 359/09.







Figure 4.2 Hedgerows of the Project Location

Woodlands

Woodlands are defined within Ontario Regulation 359/09 as land,

- a) that is south and east of the Canadian Shield as shown in Figure 1 in the Provincial Policy Statement issued under section 3 of the Planning Act and approved by the Lieutenant Governor in Council by Order in Council No. 140/2005
- b) that has, per hectare, at least
 - (i) 1000 trees of any size
 - (ii) 750 trees measuring over 5 cm in diameter, measured in accordance with Subsection(7),
 - (iii) 500 trees measuring over 12 cm in diameter, measured in accordance with Subsection(7), or
 - (iv) 250 trees measuring over 20 cm in diameter, measured in accordance with Subsection(7), and
- c) that does not include a cultivated fruit or nut orchard or a plantation established for the purpose of producing Christmas trees.





There is a large woodland within 120 m north of the Project location, which intrudes into the Project location near the northeast corner. On the Project location, the woodland is young, predominantly deciduous and dominated by white ash (*Fraxinus americana*), sugar maple (*Acer saccharum*), American Elm (*Ulmus americana*), and Black Cherry (*Prunus serotina*) (Figure 4.3). As the woodland transitions off the Project location, the forest community matures, and changes to a mixedwood community, dominated by Jack Pine (*Pinus banksiana*), Sugar Maple, and Basswood (*Tilia americana*).

Where the woodland intrudes on the Project location, much of the woodland opens up, and becomes sparsely treed, with Common Juniper (*Junperus communis*) and Ash (*Fraxinus* sp.) commonly observed. The boundary of the woodland was determined to be slightly farther west than that identified through LIO mapping; this represents a correction from the records review.



Figure 4.3 Woodland on the Project Location

A second woodland occurs within 120 m immediately south of the Project location. This woodland primarily consists of a Red Pine (*Pinus resinosa*) plantation, around which immature deciduous tree species (ash, maples, aspen) have now grown.

A small portion of a third woodland is located within 120 m south of the connection point of the Project opposite McCann Rd. The composition of this woodland community is consistent the





deciduous woodland community identified on and within 120 m north of the Project location, and is described as a mid-aged woodland community.

Open Scrubland

There is a large area of open scrubland present on, and within 120 m of, the northwestern corner of the Project location (Figure 4.4). This area is predominantly composed of grasses, with occasional occurrences of juniper and scattered coniferous trees, most commonly spruce and cedar. There are several occurrences of exposed bedrock in this area, suggestive of shallow soils.



Figure 4.4 Open Scrubland within 120 m of the Project Location

Wetland

There are several wetland communities identified on and within 120 m of the Project location (a representative community is shown in Figure 4.5). All wetland communities within 120 m of the Project location are described within a separate report provided in Appendix B.







Figure 4.5 Marshland Southeast of the Project Location

4.2 Wildlife Observations

Several species of wildlife were noted during the site visit. These species are documented in Table 4.1.

Of these species, Bobolink are the lone species considered to be a species at risk. Several declining species, i.e., species of conservation concern, were also recorded during the site investigation.





Common Name	Scientific Name	Conserva	tion Status ¹	Declining Species ²				
		Global Provincial						
		(GRank)	(SRank)					
Reptiles								
Midland Painted	Chrysemys picta	G5T5	S5	No				
Turtle (Figure 4.6)	marginata							
Amphibians								
Spring Peeper	Pseudacris crucifer	G5	S 5	No				
Gray Treefrog	Hyla versicolor	G5	S 5	No				
Green Frog	Rana clamitans	G5	S 5	No				
Mammals								
Coyote	Canis latrans	G5	S5	No				
White-tailed Deer	Odocoileus virginianus	G5	S5	No				
Eastern Chipmunk	Tamias striatus	G5	S5	No				
Birds								
Red-tailed Hawk	Buteo jamaicensis	G5	S5	No				
Mourning Dove	Zenaida macroura	G5	S5	No				
Wild Turkey	Meleagris gallopavo	G5	S5	No				
American Crow	Corvus	G5	S5B	No				
	brachyrhynchos							
Blue Jay	Cyanocitta cristata	G5	S5	No				
Downy Woodpecker	Picoides pubescens	G5	S 5	No				
Northern Flicker	Colaptes auratus	G5	S4B	Yes				
Red-breasted Nuthatch	Sitta Canadensis	G5	S5	No				
Black-capped Chickadee	Poecile atricapillus	G5	\$5	No				
American Robin	Turdus migratorius	G5	S5B	No				
Gray Catbird	Dumetella	G5	S4B	No				
-	carolinensis							
Willow Flycatcher	Empidonax traillii	G5	S5B	No				
Great Crested	Myiarchus crinitus	G5	S4B	No				
Flycatcher		6-	0.55					
Warbling Vireo	Vireo gilvus	G5	S5B	No				
Common Yellowthroat	Geothlypis trichas	G5	S5B	No				
Yellow Warbler	Dendroica petechia	G5	S5B	No				
Black and white Warbler	Mniotilta varia	G5	S4B	No				
American Goldfinch Carduelis tristis		G5	S5B	No				
Red-winged Blackbird	Agelaius phoeniceus	G5	S4	No				
Bobolink	Dolichonyx oryzivorus	G5	S4B	Yes				
Common Grackle	Quiscalus quiscula	G5	S5B	No				
Eastern Meadowlark	, Sturnella magna	G5	S4B	Yes				
Baltimore Oriole	Icterus galbula	G5	S4B	Yes				
White-throated	Zonotrichia albicollis	G5	S5B	No				

 Table 4.1
 Wildlife Species Observed on the McCann Property





Common Name	Scientific Name	Conserva	tion Status ¹	Declining Species ²
		Global	Provincial	
		(GRank)	(SRank)	
Sparrow				
Chipping Sparrow	Spizella passerine	G5	S5B	No
Field Sparrow	Spizella pusilla	G5	S4B	No
Song Sparrow	Melospiza melodia	G5	S5B	No
¹ MNR, 2010				
Acronyms/Definitions	5			
Global				
G5 – Very common (demonstrably secure un	nder present c	conditions)	
T – Denotes that the	e rank applies to a subsp	pecies or varie	ety.	
Provincial				
S5 – Secure (Commo	on, widespread, and abu	Indant in the	nation or state/	province)
S4 – Apparently Sec	ure (Uncommon but no	t rare; some o	cause for long-t	erm concern due to
declines or othe	er factors)			
SNA – Not Applicabl	e (A conservation status	rank is not a	pplicable becau	use the species is not a
suitable target for	or conservation activitie	s)		
	10), Birds (Ontario Partn	ers In Flight,	2005), Amphik	vians and Reptiles
(MNR,2000 and Mck	Kenney et al., 2007)			

4.2.1 Wildlife Habitat

The Significant Wildlife Habitat Technical Guide (SWHTG) (MNR, 2000) identifies four main types of wildlife habitat that can be classified as significant:

- habitat for seasonal concentrations of animals
- rare or specialized habitats for wildlife
- habitat for species of conservation concern
- wildlife movement corridors.

Each of these types of wildlife habitat is considered further below and how they were considered during the site investigations.







Figure 4.6 Midland Painted Turtle on McCann Road Southeast of the Project Location

4.2.1.1 Habitats of Seasonal Concentrations of Animals

There are many different kinds of seasonal concentration areas, with the likelihood of occurrence of one of these areas depending on the characteristics of the study location. Those that were considered during the site investigations, and the discussion of their potential occurrence on the Project location, are discussed below.

- Winter deer yards/moose late winter habitats Winter deer yards/moose late winter habitats are sheltered areas where these species congregate during the winter months. A key component of a these areas is a core area predominantly composed of coniferous trees with a 60% canopy cover. Habitat of this type within 120 m of the Project location was considered during the site investigations in relation to the woodlands on and within 120 m of the Project location. Of the woodlands, the conifer plantation within 120 m south of the Project location was the only woodland with dense conifer cover, though the absence of forage species within the woodland and the absence of evidence of deer or moose browse within the area indicates that this feature does not meet the criteria for candidate significant deer yard.
- Colonial bird nesting sites Colonial bird nesting sites are locations where colonial species, such as herons, gulls, terns, and swallows traditionally nest in colonies of varying size. No colonial birds were observed during the site investigation, and further no heronries were



detected within the wetland communities, and no tern colonies within the marshlands within 120 m of the Project location. Similarly, no areas capable of providing colonial swallow nesting locations were observed on or within 120 m of the Project location.

- Waterfowl stopover and staging areas Waterfowl traditionally congregate in larger wetlands and clusters of small wetlands located close to one another, and relatively undisturbed shorelines with vegetation during spring and fall migration. Further, during the fall migration, waterfowl may commonly congregate in feeding or roosting ponds. Though the bays of Big Rideau Lake located north of the Project location appear to provide suitable habitat for waterfowl stopover or staging, these areas are located more than 120 m from the Project location, and therefore such suitable habitat is not found on or within 120 m of the Project location. In respect of the wetland communities on and within 120 m of the Project location, these wetlands do not contain large areas of open water (see Appendix B) that would support large numbers of waterfowl, and therefore the clusters of small wetlands do not contain suitable habitat for waterfowl stopover and staging areas.
- Waterfowl nesting Waterfowl nesting sites can consist of relatively large, undisturbed upland areas with abundant ponds and wetlands, while other species nest within tree cavities in swamps or on the shorelines of waterbodies. Though there is some suitable habitat for waterfowl nesting on and within 120 m of the Project location, no waterfowl were recorded during the site investigation, and therefore this habitat feature is not present.
- Shorebird migratory stopover areas Shorebird migratory stopover areas are found along the shorelines of the Great Lakes and James Bay, as the Project location is located more than 120 m away from these areas, this habitat type cannot occur on the Project location.
- Landbird migratory stopover areas Landbird stopover areas are found along the shorelines of the Great Lakes and contain a variety of habitat types from open fields to large woodlands. As the Project location is located greater than 120 m away from these areas, this habitat type cannot occur on the Project location.
- Raptor winter feeding and roosting areas This combined habitat type features suitable raptor roosting sites in proximity to winter feeding areas. For most raptor species, roosting sites are traditionally mature mixed or coniferous woodlands. The red pine plantation within 120 m south of the Project location is not considered to be a mature forest community and therefore does not meet this habitat requirement. The woodland north of the Project location is considered to be a mature mixed wood forest. As a result, this woodland in combination with the agricultural grasslands and scrubland will be considered a candidate significant wildlife habitat. In addition, the scrubland may also provide roosting habitat for species of raptors that roost in grassy fields.
- Wild turkey winter range Similar to winter deer yards, wild turkey rely on dense coniferous forest stands for winter protection. This is a habitat type that was not identified on or within 120 m of the Project location.
- Turkey vulture summer roosting areas Turkey vulture summer roosting areas traditionally consist of cliff ledges and large snags. No cliff ledges were noted during the site investigation, and there were few large dead or partially dead trees present within the area, and those that



were present exhibited no signs of turkey vulture roosting activity, such as whitewashing. Further, turkey vultures were not recorded during the site investigation. As a result, this habitat type is not identified on or within 120 m of the Project location.

- Reptile hibernacula Reptile hibernacula are commonly found in animal burrows and rock crevices. No animal burrows were noted during the site investigation. Rock crevices were noted associated with a waste pile of rocks (see Figure 4.7); however, the characteristics of the rock pile (max. height of 0.5 m by a width of 3 m) suggest that it is not capable of supporting reptile hibernacula as provision of frost protection/microclimate regulation would not be possible within the piles. Therefore suitable habitat is not found on or within 120 m of the Project location.
- Bat hibernacula Bat hibernacula are found in caves or abandoned mines, and in areas where karst is present. These features were not identified on or within 120 m of the Project location during the site investigation. According to Brunton and Dodge (2008), there is no identified potential for karst within the area on or within 120 m of the Project location.
- Bullfrog concentration areas Bullfrog concentration areas are predominantly found in areas of marsh habitat. Though marshlands are present within 120 m of the Project location, no bullfrogs were observed during the site investigation. Further, Bullfrogs are typically found in larger, permanent marshes with extensive floating vegetation communities that permit maturation of tadpoles into adults. Such wetland communities were not identified on or within 120 m of the Project location. Floating vegetation was only identified within one of the wetland communities within 120 m of the Project location, and consisted of 5% duckweed, and 15% *Nymphoides cordata*. Given the limited amount of floating vegetation within this community, this community is unlikely to serve as a bullfrog concentration area. As a result, preferred habitat for bullfrogs, and therefore bullfrog concentration areas are not identified on or within 120 m of the Project location.







Figure 4.7 Rock Pile on the Project Location

Therefore, candidate significant raptor winter roosting and foraging areas may occur on or within 120 m of the Project location.

4.2.1.2 Rare Vegetation Communities or Specialized Habitat for Wildlife

Rare vegetation communities include alvars, tall-grass prairies, savannahs, rare forest types, talus slopes, rock barrens, sand barrens and Great Lakes dunes. None of these vegetation communities were identified during the site investigation. Vegetation communities that were observed during the site investigation have been previously described in Section 4.1; none of these communities are considered to be rare or uncommon within the local or provincial area.

Specialized wildlife habitats include

- areas that support species that have highly specific habitat requirements
- areas with high species and community diversity
- areas that provide habitat
- that greatly enhances species survival.

There are many habitat types that may meet these definitions; those that were considered during the site investigations as they had the potential to be present in the area, and the discussion of their potential occurrence on the Project location, are addressed below:



- Habitat for area-sensitive species Appendix C of the SWHTG lists area-sensitive species. Of these species, Red-breasted Nuthatch and Black-and-White Warbler were recorded during the site investigation. Suitable habitat for these species is found within the large woodlands located within 120 m north and south of the Project location. Therefore these woodlands are considered to be candidate significant habitat for area-sensitive species.
- Forests providing a high diversity of habitats The large forest communities within 120 m north and south of the Project location were considered in terms of habitat diversity. These communities are discussed separately below:
 - Woodland on and within 120 m of the northern boundary of the Project location. The woodland is 122 ha in size, though only containing approximately 9 ha of forest interior habitat given that the woodland surrounds the lake and is often very narrow. The woodland encompasses a Tributary of Big Rideau Lake within 120 m east of the Project location. The topography within the woodland community generally slopes toward Big Rideau Lakes, however, no valleylands or other such prominent topographic features were identified on or within 120 m of the Project location. The woodland community is generally described as occurring within a single-age class (i.e., predominantly mature with a minor occurrence of young woodland on the Project location). Woodland community is also identified as candidate significant habitat for area sensitive species, animal movement corridor, and raptor winter feeding and roosting habitat. Abundant leaf litter, supercanopy trees, and large dead snags capable of providing support for cavity nesters were not recorded within the woodland. As a result, this woodland is considered to be a forest providing a high diversity of habitats given its size, age and encompassing of a watercourse.
 - Woodland within 120 m of the southern boundary of the Project location. The woodland is 136 ha in size, with approximately 15 ha of forest interior habitat. The woodland is adjacent to a Tributary of Big Rideau Lake within 120 m east of the Project location. The topography within the woodland community is generally flat within 120 m of the Project location. The woodland community is generally described as occurring within a single-age class (middle-aged). Woodland community species composition was previously described within Section 4.1. The woodland community is also identified as candidate significant habitat for area sensitive species, animal movement corridor, and raptor winter feeding and roosting habitat. Abundant leaf litter, supercanopy trees, and large dead snags capable of providing support for cavity nesters were not recorded within the woodland. As a result, this woodland is considered to be a forest providing a high diversity of habitats given its size, forest interior and location adjacent to a watercourse.
- Old-growth or mature forest stands Though a mature forest community was identified within 120 m north of the Project location, it was determined to not have characteristics of an old-growth forest, i.e., large deadfall logs were rarely noted and no large snags were observed; no trees with a diameter at breast height greater than 50 cm were observed; gaps in the canopy were small and localized. Further, this woodland community within 120 m does not represent the maturest forest stand within the planning area, given that portions of the woodland beyond 120 m from the Project location have been identified as containing old growth forest (MNR,



2011b). Therefore, old-growth or over-mature forest stands are not present on or within 120 m of the Project location.

- Foraging areas with abundant mast This habitat type is found within Ecoregion 6E only in relation to foraging areas with abundant mast present on the Bruce Peninsula (EcoDistrict 6E-14). As the Project location is more than 120 m from this area, within EcoDistrict 6E-11 (MNR, 2009). As a result, this habitat type is not found on the Project location.
- Woodlands supporting amphibian breeding ponds Vernal pools were not recorded within the woodlands that are found on or within 120 m of the Project location. As a result, this habitat type is not found on or within 120 m of the Project location.
- Turtle nesting habitat A potential area for turtle nesting was identified (shown in Figure 1.1), adjacent to the wetland community around the Tributary of Big Rideau Lake. This area featured exposed soils on a southeastern facing slope. However, this area is located more than 120 m from the Project location and therefore candidate significant turtle nesting habitat is not present on or within 120 m of the Project location.
- Specialized raptor nesting habitat No raptor species were observed during the site investigations within the breeding season; a Red-tailed Hawk was recorded during the site investigation in October, however this observation was made well outside of the breeding season such that it is not possible to link observations of raptors at that time to nesting locations. Though suitable nesting habitat is found on or within 120 m of the Project location, nesting locations were not identified during the site investigation though the areas were extensively searched. Further, no evidence of raptor distress was noted, as would be expected if the site investigator had approached an active nest location. As a result, specialized raptor nesting habitat were not identified on or within 120 m of the Project location.
- Osprey/Bald Eagle Nesting Habitat Woodlands on and within 120 m of the Project location were searched for evidence of Osprey/Bald Eagle nests; no such nests were observed and neither species was recorded during the site investigation.
- Mink, otter, marten, and fisher denning sites Denning sites for these members of the weasel family were not recorded on or within 120 m of the Project location during the site investigation.
- Moose calving areas/aquatic feeding areas/mineral licks Such features are not candidate significant wildlife habitats in Ecoregion 6E (MNR, 2009).
- Highly diverse areas The habitats present on and within 120 m of the Project location were considered in respect of diversity. The Project location is situated on the edge of the Frontenac axis, an area that is identified as having high diversity. Characteristics of the areas are described further below in relation to highly diverse areas. Based on the absence of diverse community types on and within 120 m of the Project location, this habitat feature is not identified.
 - Natural community diversity Woodlands, plantations, wetlands, scrubland and agricultural fields were recorded on and within 120 m of the Project location. Only the woodland communities were identified as containing a diversity of habitats. Diversity within the scrubland and wetland community types was not identified.



- Species diversity Though a complete species inventory of the various communities was not completed, given that many of the communities extend several hundred meters beyond 120 m from the Project location, a diversity of species within the communities within 120 m of the Project location was not noted during the various site investigations.
- Presence of rare species No rare species were noted during the site investigation.
- Size of site The Project location consists of a 40-ha parcel of land, with characteristics typical of those found within the surrounding regional area.
- Cliffs and caves These features were not identified on or within 120 m of the Project location during the site investigation.
- Seeps and springs No seeps or springs were identified on or within 120 m of the Project location during the site investigation (see Hatch Ltd., 2010b).

As a result, the habitat for Black-and-white Warbler and Red-breasted Nuthatch, and forest providing a high diversity of habitats, are considered to be specialized habitats for wildlife on or within 120 m of the Project location.

4.2.1.3 Habitat of Species of Conservation Concern

Species of conservation concern that were considered during the site investigation include the following:

- American Kestrel/Black-billed Cuckoo/Northern Flicker/ Red-headed Woodpecker/Belted Kingfisher/Eastern Wood-Pewee/Eastern Kingbird/Brown Thrasher/Eastern Towhee/Goldenwinged Warbler/Prairie Warbler/Field Sparrow/Vesper Sparrow/Savannah Sparrow/Baltimore Oriole – Though suitable habitat exists within 120 m of the Project location, none of these species were observed visually or heard calling/singing during the site investigations. As surveys were conducted during suitable periods for detection, these species are determined to not be present.
- Cerulean Warbler Suitable habitat for Cerulean Warbler is found within 120 m of the Project location within the woodland immediately north of the Project location. The woodland community was described as a mature mixed-wood community. It was the opinion of the site investigators that this woodland would provide suitable habitat for Cerulean Warblers. Cerulean Warblers are an interior forest specialist, and therefore areas of interior forest within 120 m of the Project location would represent candidate significant habitat for Cerulean Warblers. Though not detected during the site investigation, Cerulean Warblers can be difficult to detect and are therefore carried forward to the evaluation of significance.
- Bank Swallow Suitable nesting habitat (banks along shorelines and in artificial sites such as sand and gravel pits) were not observed on or within 120 m of the Project location.
- Five-lined Skink Though rocky areas are identified on the Project location, these sites are not part of an extensive rock barren system, and therefore unlikely to provide suitable habitat for five-lined skink. Five-lined Skink are very uncommon within the vicinity of the Project location, and surveys of similar habitats (areas with shallow bedrock that have been used as cow pasture),



have not identified Five-lined Skink (MNR, 2011a). As a result, suitable habitat is not present on or within 120 m of the Project location.

- Milksnake As Milksnake are habitat generalists, suitable habitat is present on and within 120 m of the Project location. Though not detected during the site investigation, it is assumed that they are present.
- Eastern Ribbonsnake/Northern Map Turtle/Snapping Turtle The watercourse identified within 120 m northwest of the Project location was determined to not be capable of supporting Ribbonsnake/turtle populations, however the watercourse located within 120 m east of the Project location does provide suitable habitat. Though not detected during the site investigation, it is assumed that they are present.
- Western Chorus Frog This species was not observed on the Project location, however potential habitat is present within the wetland located within 120 m of the Project location and their associated woodlands. As a result, these areas will be treated as potential habitat for Western Chorus Frog.
- Early Hairstreak This woodland species of butterfly is associated with fairly extensive mature beech-maple forests, with nuts of mature beech trees forming a critical part of their lifecycle in terms of host and food sources for eggs and larva, respectively. Neither Early Hairstreak, nor mature beech trees, were noted within the woodlands during the site investigation. As a result, this species is not expected on or within 120 m of the Project location.

Based on the results of the site investigation, potential habitat for Cerulean Warbler, Western Chorus Frog, Milksnake, Eastern Ribbonsnake, Northern Map Turtle, and Snapping Turtle will be considered during the evaluation of significance.

4.2.1.4 Animal Movement Corridors

E HATCH

The SWHTG (MNR, 2000) defines animal movement corridors as "elongated, naturally vegetated parts of the landscape used by animals to move from one habitat to another". Animal movement corridors were considered during the site investigation. Such features were found to be present within the hedgerows, woodlands, and the Tributary of Big Rideau Lake within 120 m of the Project location.

These features will be further assessed in the Evaluation of Significance report.

5. Conclusions

Based on the results of the site investigation identified above, the following corrections to the Records Review report are required:

- hedgerows and scrubland on the Project location do not meet the definition of a woodland
- there is a minor reduction in the amount of woodland present on the Project location in the northern extent
- additional wetland communities have been identified within 120 m of the Project location.



The following natural features are present on and within the vicinity of the Project location and will require an evaluation of significance in order to determine whether an environmental impact study is required:

- wildlife habitat of the Project area, specifically:
 - raptor winter roosting and feeding areas
 - forest providing a high diversity of habitats
 - habitat for area-sensitive species (Red-breasted Nuthatch, Black-and-white Warbler)
 - habitat for species of conservation concern (including Milksnake, Eastern Ribbonsnake, Northern Map Turtle, Snapping Turtle, Cerulean Warbler and Western Chorus Frog)
 - woodlands, hedgerows and watercourses on and within 120 m of the Project location as animal movement corridors
- woodlands on and within 120 m of the Project location
- wetlands on and within 120 m of the Project location.

6. References

Brunton, F.R. and J.E.P. Dodge. 2008. Karst Map of Southern Ontario, including Manitoulin Island; Ontario Geological Survey, Groundwater Resource Study 5. Ontario Geological Survey.

Hatch Ltd. 2010a. McCann Solar Project – Natural Heritage Records Review. Prepared for Northland Power Inc. on behalf of Northland Power Solar McCann L.P. July 2010.

Hatch Ltd. 2010b. McCann Solar Project – Water Body Site Investigation Report. Prepared for Northland Power Inc. on behalf of Northland Power Solar McCann L.L. July 2010.

Ministry of Natural Resources (MNR). 2011a. Personal communication from A. Cameron (MNR) to S. Male (Hatch).

MNR. 2011a. Personal communication from H. Zurbrigg (MNR) to S. Male (Hatch).MNR. 2009. Significant Wildlife Habitat Ecoregion Criteria Schedules – Addendum to Significant Wildlife Habitat Technical Guide – Working Draft, January 2009.


MNR. 2000. Significant Wildlife Habitat Technical Guide. Fish and Wildlife Branch, Wildlife Section and Science Development and Transfer Branch, Southcentral Sciences Section.





Appendix A

Site Investigation Field Notes



NoNOC. Date	thland -	Nelann)		Page()		No Date	Nor! May 12	HLled - 110	<u> []c(</u> e	hn			Pa	ige(Ð	
	35 -1	7:07													\square	\square
$\frac{1}{1} \frac{1}{1} \frac{1}$	4.					L RZ	rits 1		pha	Ne		June	<u>+</u> +	┥┥┥	╶╁╍┾	┿
81							1 + + + =	JUENE	Ja?	<u>V e</u> čé	mm	erh.	╶┼╌┼╴	┝┼┥	\rightarrow	╉╋
6.6-0							<u>↓</u> ↓		$ \downarrow \downarrow \downarrow \downarrow$	del-		┝╍┞╍┞	╶┼╌┞╸	┞┼┦		╋╋
					·		┟┟╽╷	╇╇	130	ric c	<u>\</u>	KA I		100	34 	4+
7						<u>I H</u> JJ	tark	++,	┟╌┞╌┞		┢╋	┝┼┼	<u> </u>		-n/~k	-1
Bick					· · · · · · · · · · · · · · · · · · ·			1/2 101	10	_	╇╋	┝┼┥	+		E Par	<u> </u>
, etter of	RUAL	6000	Arriso BLCIF	LAND		┹┹	12/6/4	d ala	he	-fr-	14					
	CO7E LHSP	000	BCC1+	thre				54	174	$\frac{1}{1}$		<u>}</u>	<u> 124</u>	<u> e (</u>	E eix	Het
	CHER	JENA	RINA	PZGP			<u>pre f</u>	ckil	FW		12.44			·	┝╇╋	┶╋
	COGB AMCL	Noto YEVA CAGO	RANCA GAME BUNNA GOPL	BITON	ļ	┥┥┥			_i kľ.			┼╌┤╴┥	++	┼┽╸	┝┼┼	╉╋
	ALICT	<u> 505p</u>	Bring	JUANE	ļ	┹┹		╵┥┋╞	911	-124	岭	╪┼┥	4mt	╌┨╌┨──	┝┼┽	┽┽
	ACJA	GRCA.	GUPL		ļ	┿┿┿		<u> </u>	44	-44	44	itala			╏╴┥╴┤	
							10/14		-111-1	M	<u>er</u>	103	1	· re		╺╋╋
Abitis				 					\downarrow	┥╋	_	┼┤━	┝┥┽	╉╋	┝┼┽	┍┼┽
Ables: -> culle -> culle	alle	postor "			<u> </u>			11		24	┥┥	┤┨─	┝┼┼	+		+
ے رہو) area	335					3 mm	<u>-</u> <u></u>	Jarrer			784		r 04	H	┝━╉━╉
<u> </u>	red fin		47 - 24-	<u>`</u>	· · ·	┥┥┥			Yor		╧	╉╋	┝┝┼		┼┼┥	┝╾╂╾╉
•		L					┥┥┥	┥┽┥			╉╋	┽┼			╁┼┽┥	┝╋┥
\\	~]r	<u>,</u>	ļ		<u> </u>		<u> 《春秋 / </u>	14	u Ko	41	<u>~</u>	+	╏╌┨╌┨	┽╋	╁╂┩	┝┼┽
ļ	stre.	to pola	ther			┥┥┥			27 24 24	Ple	<u>K9</u>	\$ef-	┟┼┼	┥╋	╉╋┥	┝╌╄╼╋
	->4_	gor De	1 Xer			┥┥┥					\exists	╉╋	┟╁┧	++-	夶	┟┼┼┤
	· .	<u>N</u>			-		744-77		CK-NS	È <u></u> ⊢∣	97		t of S	gf Yr	113	┝╌┼╴┤
×			-			┝┼╌┞╌┝	12744	W Le	cyes.	$\left \cdot \right $	┝┼╋	┤╄╴	╟┼┤	╶┼┼	╋╋	┢┼┼┥
																<u></u>


- Er

Station . No Northled Million Date May 17/10 No Northlyz- Mc Cany Date Mary 17/10 Page 40 Offen And -> Bigh /Iam. ad annable 12 R.O. D. 5-06 10 -> < kell bunkle -> cester the thete han a 100 Julio las Delia 10 mile on plant ->rdel hable K Del $\rightarrow d\Lambda$ sch driver tee 114 M. 614 Alver Spor does many Lapore Take -Stanifus? .



Appendix **B**

Natural Resource Solutions Inc. Wetland Evaluations





Memo

Project No. 1144

To: Sean Male

From: David Stephenson; Kevin Dance

Date: March 22, 2011

Re: McCann Solar Project Wetland Evaluation Response to MNR Comments

The wetlands in the vicinity of the proposed McCann Solar Project lands are unevaluated at this time. The new Natural Heritage Assessment Guide (NHAG) for Renewable Energy Projects (MNR 2010) allows for the evaluation of these wetlands using Appendix C. By completing the wetland evaluation sections outlined in the NHAG's Appendix C the wetlands on site are assumed to be Provincially Significant wetland. An EIS is therefore also required to be completed if Appendix C of the NHAG is used. Based on comments NRSI received from yourself, MNR has identified that the on-site wetlands identified as hS4 (SWDM4-2), neM4 (MASM1-10) and nearby hS5 (SWDM2-2), are not to be included as part of the PSW complex, see *Wetland Vegetation Map.* We agree with this determination, as the three wetlands mentioned above were isolated wetlands and were all <0.5ha in size, which according to the Ontario Wetland Evaluation System for Southern Ontario (OWES) is too small to map and to require a wetland evaluation (OWES 2002). These wetlands were therefore not included in the NHAG Appendix C evaluation for the wetland complex.

The catchment area used in this evaluation is based on that identified by Shaun Thompson of MNR, from February 17, 2011(Pers. Comm. 2011), see attached *Catchment Area Map.* The location and the vegetation community types of the unevaluated wetlands within the catchment area are shown on the attached *Wetland Vegetation Map.* The size of the wetlands within the catchment area are provided in hectares (ha) on the *Area (ha) of Wetland Vegetation Communities Map.* Completion of Appendix C of the NHAG was completed in accordance with the appropriate sections of the Ontario Wetland Evaluation System for Southern Ontario (MNR 2002), and is attached as Table 1. It is our understanding that this table will be used by Hatch to identify potential negative environmental effects and mitigations as is required for preparation of an EIS.

The field study approach taken by NRSI during the August 10th, 2010 site visit included:

• Collection and review of background information on wetland-related natural features in the vicinity of the project location.

- Identification of all wetlands, evaluated and non-evaluated, within approximately 750m of the subject wetlands to assess the extent of wetland mapping that would be required to address whether wetlands in the vicinity of the project location would be complexed with other wetlands (i.e. to identify whether a 'string' of unevaluated wetlands occur between the subject wetlands and the nearest evaluated wetland)
- Conduct field surveys of subject wetlands on the project location as well as on neighbouring lands. This included mapping of wetland vegetation communities based on Ontario Wetland Evaluation System (OWES) Southern Manual as well as Ecological Land Classification (ELC), and recording all species of flora and fauna within the wetlands.

Some of the wetlands in the catchment area were not able to be visited in the field on August 10th, 2010 by NRSI staff, as they were on private property and not visible from public roads. For wetlands which were not accessible during the site visits or were identified later by MNR, information on those wetlands was based on air photo interpretation. Air photo interpretation took into account MNR NRVIS wetland mapping and the mapping provided by Shaun Thompson (MNR) to determine wetland boundaries for those wetlands that were inaccessible in the field. This allowed for the size of the wetlands to be determined for use in completing the Appendix C evaluation (see the attached Catchment Area and Wetland Size map).

As part of Appendix C of the NHAG, we have completed an interspersion map covering the wetlands in the catchment area, and have attached the interspersion map with this memo.

I trust that this information is adequate. If any further information or clarification is needed please contact me.

Yours Sincerely, Natural Resource Solutions Inc.

David Stephenson, M.Sc., Senior Biologist

Work Cited

Work Cited:

Ontario Ministry of Natural Resources (MNR). 2010. Natural Heritage Assessment Guide For Renewable Energy Projects. Ontario Ministry of Natural Resources. Pp86.

Ontario Ministry of Natural Resources (MNR). 2002. Ontario Wetland Evaluation System: Southern Manual. Ontario Ministry of Natural Resources. 252p.

Thompson, Shaun. 2011. Personal Communication from February 17th, 2011. Ontario Ministry of Natural Resources.

Appendix C of Natural Heritage Assessment Guide– Completed Analysis

	ergy Projects, Wetland Complex						
Characteristic/							
Ecological							
Function	Evaluation Results	Scoring					
Actual	Wetland 1:						
Wetland Size	Tall shrub, swamp #1 (tsS1) = 6.12ha						
(ha)	Deciduous, swamp #2 (hS2) = 0.62ha						
	Wetland 2:						
	Herbs, marsh #1 (gcM1) = $0.27ha$						
	Wetland 3:						
	Robust emergent, marsh #1 (reM1) = 32.87ha Herbs, marsh #3 (gcM2) = 2.4ha						
	Deciduous, swamp #3 (hS3) = $0.6ha$						
	Wetland 4:						
	Herbs, marsh #3 (gcM3) =0.61ha						
	Wetland 5:						
	Deciduous, swamp #6 (hS6) =0.66ha Wetland 6:						
	Herbs, marsh #3 (gcM4) = 3.49 ha						
	Wetland 7:						
	Robust emergent, marsh #2 (reM2) = 1.2ha						
	Wetland 8:						
	Robust emergent, marsh #3 (reM3) = 0.54ha						
	Wetland 9:						
	Tall shrub, swamp #2 (tsS2) = $0.86ha$						
	Narrow-leaved emergent, marsh #2 (neM2) = 2.02						
	Wetland 10:						
	Robust emergent, marsh #4 (reM4) = 0.88ha						
	Submergent, marsh #1 (suM1) = 0.41ha						
	Floating, marsh #1 (fM1) = 8.82ha						
	Total : 62.37 ha (excluding Non PSW wetlands ID'd by MNR)						
Wetland	WETLAND (Fractional Area = area of wetland	9					
Туре	1.1.2 TYPE type/total wetland area)						
	Fractional						
	Area Score						
	Bog x 3 0.00						
	Fen x 6 0.00						
	Swamp 0.14 x 8 1.12						
	Marsh 0.86 x 15 12.9						
	Wetland type score (maximum						
	15 points) 14.02						
	Fractional Area of Wetland Types:						
	Swamp: Swamp (ha)						
	Total ha = 8.86						
	FA=8.86/62.37						
	=0.14						

Table 1 Wetland Characteristics and Ecological Functions Assessment forRenewable Energy Projects, Wetland Complex

	Marsh: Marsh (ha)	
	Total ha = 53.65	
	FA = 53.51/62.37	
	=0.86	
Site Type	Lacustine (at river mouth):	2.72
Site Type	FA= 9.7/62.37= 0.15	3.73
	PA= 9.7/62.37=0.15 0.15*5=0.75	
	Palustrine:	
	FA= 10.98/62.37= 0.18 0.0.18*2 = 0.35	
	FA= 41.69/62.37=0.67	
	0.67*4 = 2.68	10
Vegetation	Ten wetland areas have information on vegetation communities.	12
Communities	Seven of the wetlands have no detailed vegetation information as only	
	available information is from air photos as there was no property access	
	to these private property areas.	
	Areas with known vegetation communities:	
	=19	
	Assuming all areas have only 1-3 forms	
	19= 12	
Proximity to	Hydrologically connected by surface water to other wetlands (different	8
other	dominant wetland type), or open lake or deep river within 1.5 km	
Wetlands		
Interspersion	See Appended Interspersion Map	15
	Total vertical: 53	
	Total horizontal: 46	
	Total = 99	
Open Water	Type 2: Open water occupies 5-25% of the wetland area, occurring in a	8
Types	central area	
Flood	Details of Flood Attenuation calculations are provided below Table 1	89
Attenuation		
(total)		
Water	Details of water quality improvement calculations are provided below	60 +0
Quality	Table 1	
Improvement		
(Total)		
Shoreline	Details of shoreline erosion control calculations are provided below Table	8
Erosion	1	
Control		
Groundwater	Details of Groundwater Recharge calculations are provided below Table	22.4
Recharge	1	
(Total)		
Species	No rare species were noted by NRSI staff during 2010 surveys within the	
Rarity(Total)	wetlands that were able to be examined.	
	Shaun Thompson of MNR has identified that there is a high potential for	

	the following rare species within the wetland communities; Musk Turtle, Snapping Turtle, Blanding's Turtle, Pugnose Shiner, Least Bittern, and Black Tern	
Significant Features and Habitats (Total)	 <u>Section:</u> 4.2.1 Colonial Waterbirds = black tern (Shaun Thompson, MNR) = 25 4.2.2 Winter Cover for Wildlife = none =0 4.2.3 Waterfowl Staging and/or Molting Area = none =0 4.2.4 Waterfowl Breeding = habitat suitable =10 	35
Fish Habitat (Total)	No fisheries information for the unnamed tributary on the Project property was found during the records review. Hatch conducted a visual aquatic habitat survey of the watercourse on May 17, 2010. No specific fish community assessment work was completed.	
	The watercourse consists of a drainage tributary originating on the Project property, flowing for approximately 500 m before draining into the tributary of Big Rideau Lake off the Project location. The tributary runs on the Project property for approximately 200 m. It flows through a narrow, naturally vegetated corridor, surrounded by grassed fields used as cow pastures. The channel bottom is comprised of a mix of organic and mineral soils and the channel is approximately 1.5 to 2 m wide. Water depth during the site investigation was <0.30 m and no flow was evident. It appears as though this watercourse primarily flows during precipitation and snow melt events, and is likely intermittent during the drier parts of the year. Algae was abundant throughout the channel on the Project property. There were some bulrushes (<i>Salix sp.</i>) within the main channel. The riparian areas of the channel are dominated by a variety of shrubs and trees including trembling aspen (<i>Populus tremuloides</i>) and raspberries (<i>Rubus sp.</i>) in the upland areas near the border of the Project property.	
	This watercourse may provide seasonal aquatic habitat for fish residing within the tributary of Big Rideau Lake, although it appears to be intermittent and would not provide direct habitat on a year-round basis. It also likely provides habitat for benthic invertebrates, which may act as a food source for the downstream fish community, and seasonal habitat for frogs, which were observed during the site investigation. The watercourse also provides some hydrology and water quality regulation for the downstream watercourse.	

Flood Attenuation Calculations:

			HYDROLOGICAL	
		3.0	COMPONENT	
	FLOOD			
3.1	ATTENUATION			

If the wetland is a complex including isolated wetlands, apportion the 100 points according to area. For example if 10 ha of a 100 ha complex is isolated, the isolated portion receives the maximum

proportional sco	ore of 10. The remainder of the wetland is then ev Initial score = 0.27+1.2+0.54+3.49+0.61+0 Initial Score =88		
Step 1:	Wetland is located one of the defined 5 large major rivers (Go to Step 4)	e lakes or 5	
	wetland is entirely isolated (ie. not part of a	complex) (Go to	Step 4)
	All other wetlands, go through steps 2, 3, 4b)	
Step 2:	Determination of Upstream Detention Fa	ctor (DF)	
(a)	Wetland area (ha)		62.37
(b)	Total area (ha) of upstream detention areas		62.37
	(include the wetland itself)		
(c)	Ratio of (a):(b)		1.00
(d)	Upstream detention factor: (c) x 2 =	2.00	1.00
	(maximum allowable factor = 1)		
Step 3:	Determination of Wetland Attenuation Fa	actor (AF)	
(a)	Wetland area (ha)		62.37
(b)	Size of catchment basin (ha) upstream of we	etland	
	(include wetland itself in catchment area)		595
(c)	Ratio of (a):(b)		1:9
(d)	Wetland attenuation factor: (c) x 10 =	0.1	1
	(maximum allowable factor = 1)		
Step 4:	Calculation of final score		
(a)	Wetlands on large lakes or major rivers		
(b)	Wetland entirely isolated		
(c)	All other wetlands –calculate as follows:		
Ups	stream Detention Factor (DF) (Step 2)	1.00	
	tland Attenuation Factor (AF) (Step 3)	1.00	
	al Score: $[(DF + AF)/2]$ x initial	00	
SCO	re (88) =	89	
*Unless wetlan	d is a complex including isolated portions see a	above	
	Total Flood Attenuation points)	n Score (maxim	um 100 89

Water Quality Improvement Calculations: Southern Ontario Wetland Evaluation, Data and Scoring Record (March 1993)

WATER QUALITY IMPROVEMENT 3.2

3.2.1	SHO	RT TERM	WATER QUALITY IMPROVEMENT						
Step 1:			Determination of maximum initial s	core					
		X	Wetland on one of the 5 defined large All other wetlands (Go through Steps		-	ers (Go	to Ste	ep 5a)	
Step 2:	Determination of watershed improvement factor (WIF) Calculation of WIF is based on the fractional area (FA) of each site type that makes up the total area of the wetland.								
	(FA=	area of site	e type/total area of wetland)	Fractional Area					
		isolated w		0.000	х	0.5	=	0.000	
		riverine w		0.67	х	1	=	0.670	
		-	wetland with no inflow	0.18	х	0.7	=	0.126	
			wetland with inflows	0.15	х	1	=	0.0	
			on lake shoreline at lake inflow or outflow	0.15	X X	0.2 1	=	0.03 0.000	
	I'A UI	lacusume	at lake liniow of outflow			Total:	_	0.826	
				Sur	n (WI	F canno	t exc	eed 1.0)	0.826
Step 3:			Determination of catchment land use fact (Choose the first category that fits upstream)		the ca	tchment.	.)		
	1)	1.0	Over 50% agricultural and/or urban			1.0			
	2)	110	Between 30 and 50% agricultural and/or	urban		0.8			
	3)		Over 50% forested or other natural vegeta			0.6			
					LUF	' (maxin	num	1.0)	1.00
Step 4:	<u>a</u> 1		Determination of pollutant	—					
			UT is based on the fractional area (FA) of	-				ıp	
			the wetland. Base assessment on the dominent of the dominent of the set of th	-					
		-	vegetation. (FA = area of vegetation type/t				in the		
	FA of	wetland w	vith live trees, shrubs,	Fractional .	Area				
			(c,h,ts,ls,gc,m)	0.25	х	0.75	=	0.1875	
			vith emergent, submergent						
	or flo	ating veget	tation (re,be,ne,su,f,ff)	0.75	х	1	=	.75	
	FA of	wetland v	vith little or no vegetation (u) fM1+suM1	0.0	X	0.5	=	0.0	
				Sui	n (PU	T canno	t exc	eed 1.0)	0.9375
<u>Step 5:</u>		Cal	culation of final score						·
-							~		
	(a)	Wet	land on large lakes or major rivers				0		

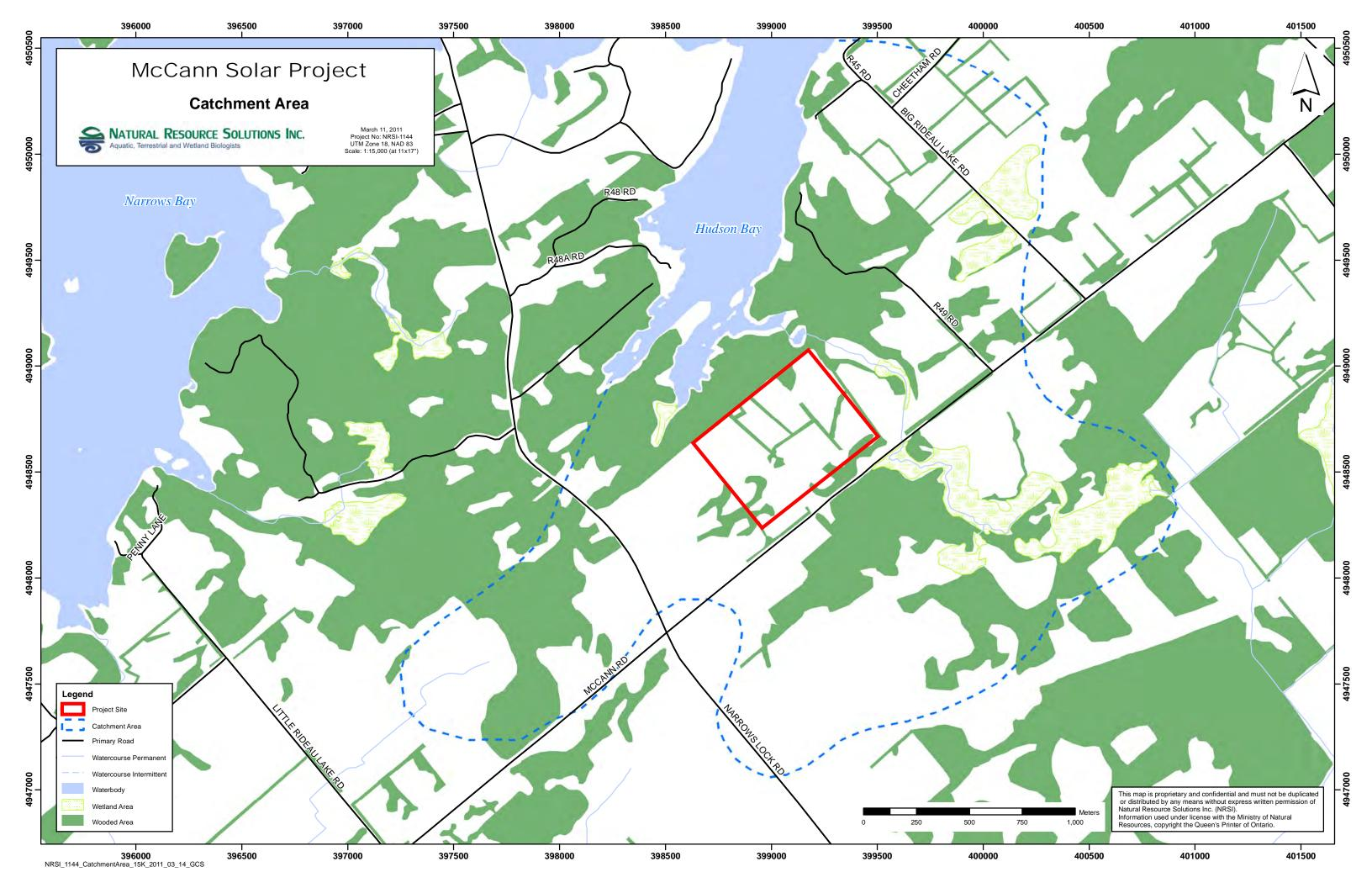
	(b)		All other wetlands -calculate as follows		
			Initial score	88	
			Water quality improvement factor (WIF)	0.826	
			Land use factor (LUF)	1.00	
			Pollutant uptake factor (PUT)	0.9375	
			Final score: 88 x WIF x LUF x PUT =	68.145	
			Short Term Water Quality Improvement Score (maximum 60 poi	nts)	60
3.2.2		LOI	NG TERM NUTRIENT TRAP		
Step 1:					
-			Wetland on defined 5 large lakes or 5 major rivers	0 points	
		Х	All other wetlands (proceed to Step 2)	-	
Step 2:			Choose only one of the following settings that best describes the wetland be	ing evaluated	
	1)		Wetland located in a river mouth	10 points	
	2)		Wetland is a bog, fen or swamp with more than		
			50% of the wetland being covered with		
			organic soil	10	
	3)		Wetland is a bog, fen or swamp with less than		
			50% of the wetland being covered with		
			organic soil	3	
	4)		Wetland is a marsh with more than		
			50% of the wetland covered with organic soil	3	
	5)	Х	None of the above	0	
			Long Term Nutrient Trap Score (maximum 10	points)	0

Shoreline Erosion Control and Groundwater Recharge (total):

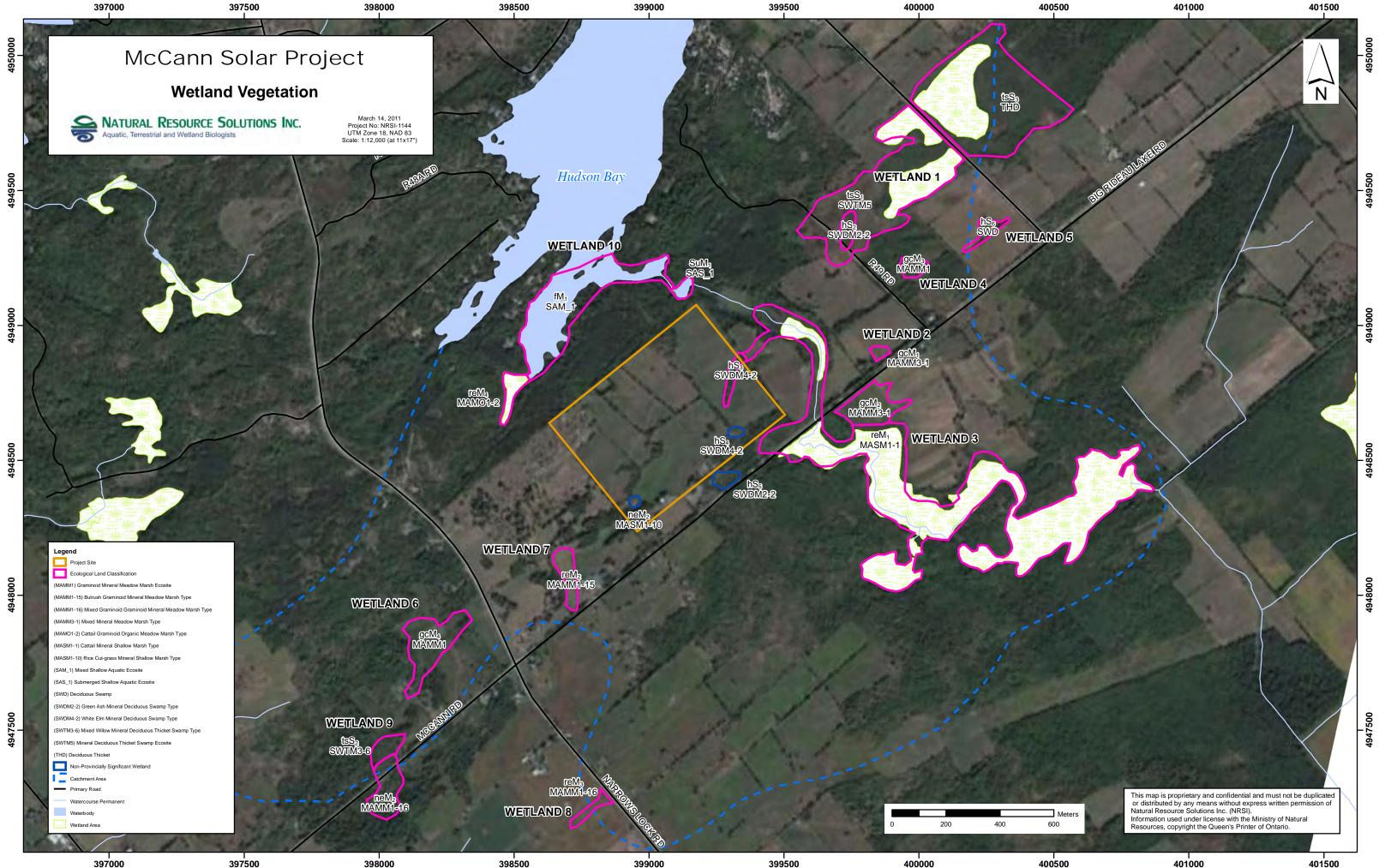
3.4	SHOREL	INE EROSION CONTROL		
Step 1:			Score	
		Wetland entirely isolated or palustrine	0	
	Х	Any part of the Wetland riverine or lacustrine		
		(proceed to Step 2)		
Step 2:				
Step 2: Choo	ose the one o	characteristic that best describes the shoreline vegetation	on (see text for a	
Choo	ose the one onition of sho	characteristic that best describes the shoreline vegetation reline)	on (see text for a	
Choo		6	on (see text for a Score	
Choo		6	`	
- Choo defir		reline)	Score	
Choo defir 1)	nition of sho	reline) Trees and shrubs	Score 15	
Choo defir 1) 2)	nition of sho	reline) Trees and shrubs Emergent vegetation	Score 15 8	

		Shoreline Erosion Contro	ol Score (ma	ximu	m 15 poi	nts)	8
3.5		ROUND WATER ECHARGE					
3.5.1	WETL	AND SITE TYPE					
					Score		
	(a)	Wetland >50% lacustrine (by area) or located on or	ne of the				
		five major rivers			0		
	(b)	Wetland not as above. Calculate final score as follo	ows:				
		(FA= area of site type/total area of wetland)					
			Fractional				
			Area				
	FA of is	solated or palustrine wetland	0.18	х	50 =	9	
	FA of ri	verine wetland	0.67	х	20 =	13.4	1
	FA of la	custrine wetland (wetland <50% lacustrine)	0.15	х	0 =	0.00)
	Ground	l Water Recharge Wetland Site Type Component So	core (maxim	um 50	0 points)		22.4

Catchment Area Map

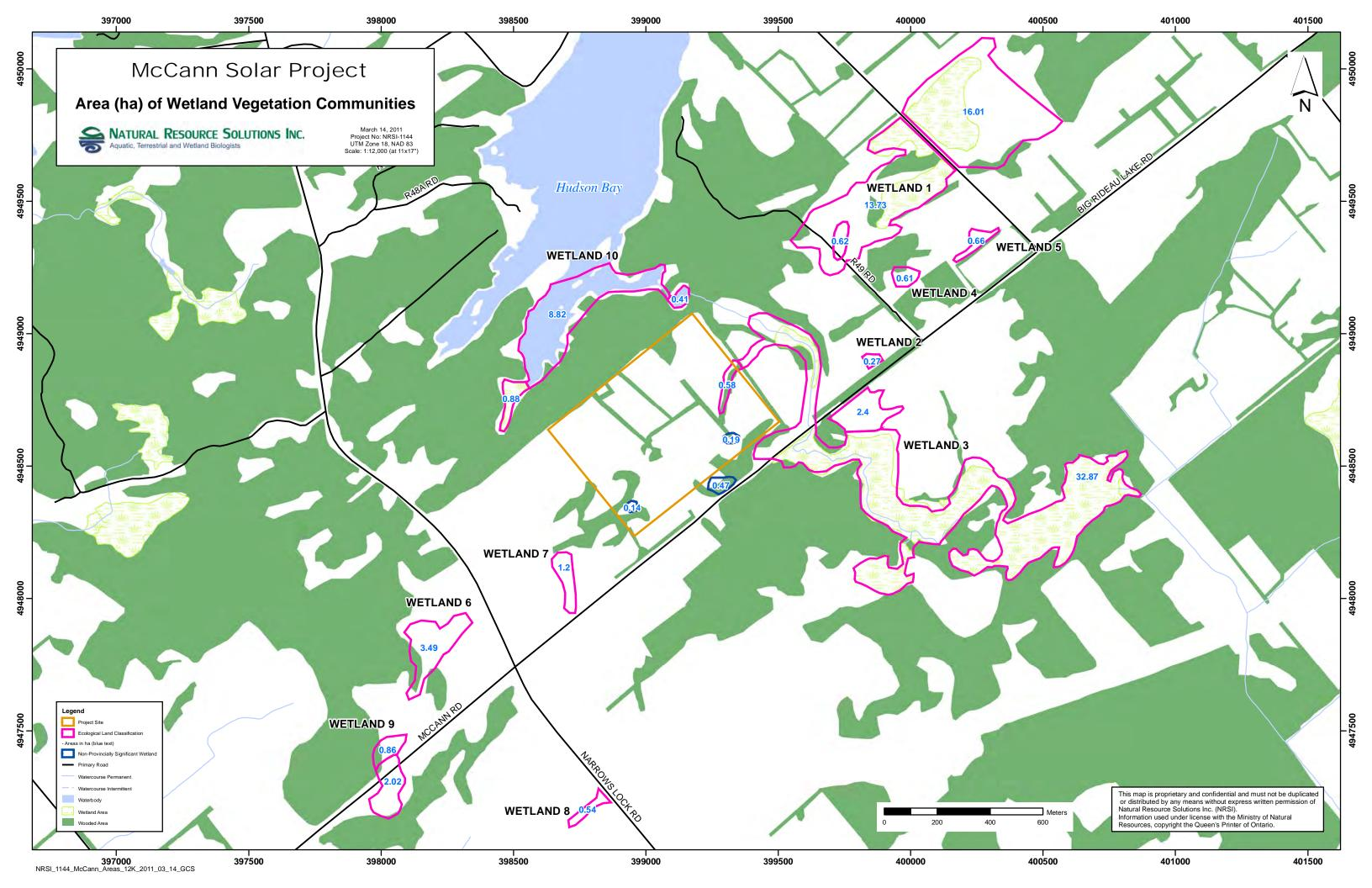


Wetland Vegetation Community Map

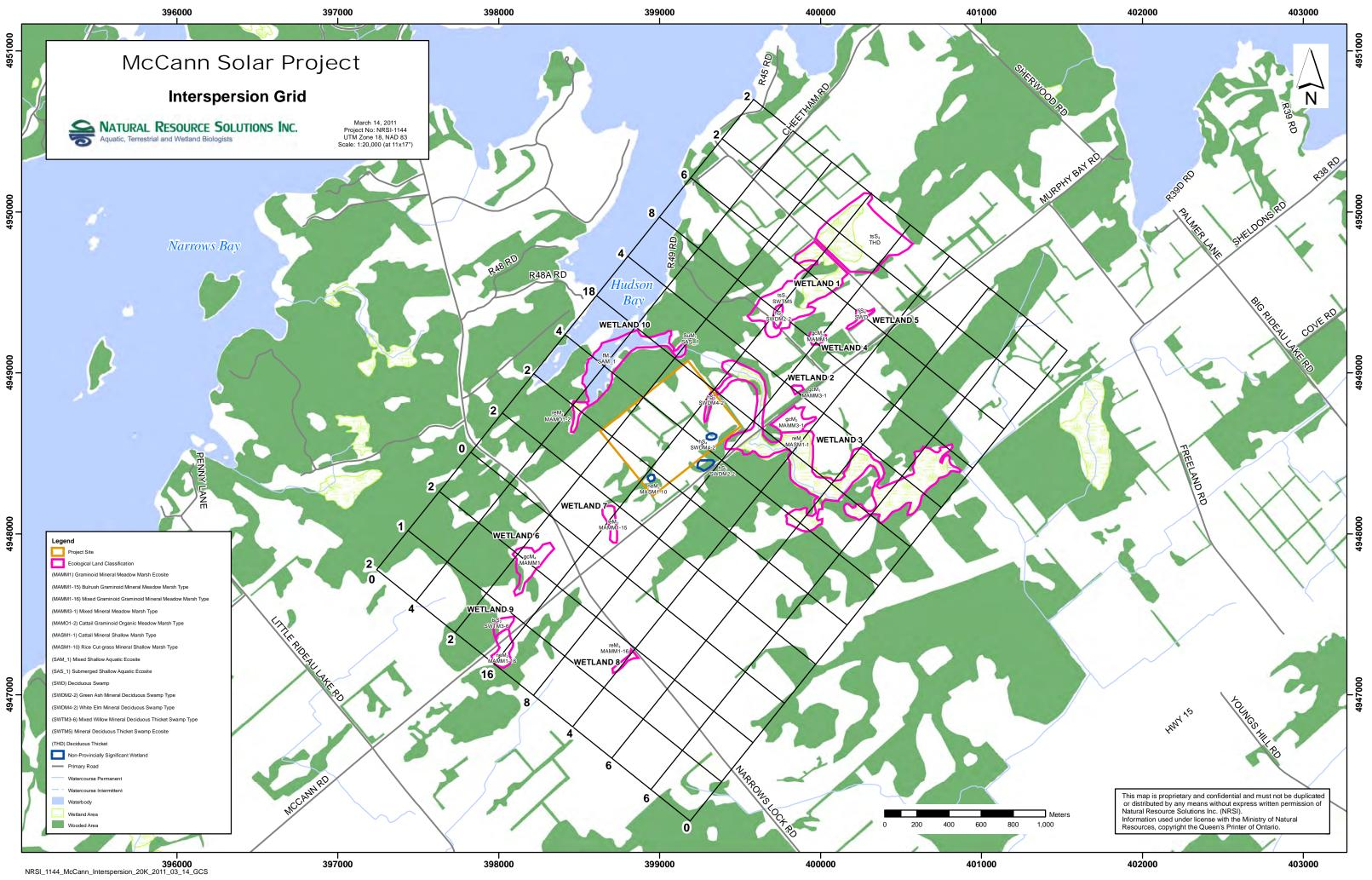


397000 NRSI_1144_McCann_ELC_12K_2011_03_14_GCS

Area (ha) of Wetland Vegetation Communities Map



Interspersion Grid



Project Team

Project Team:

Member	Qualifications	Role
David Stephenson, MSc	Certified Wetland Evaluator Certified ELC Certified Arborist	 Project Management Field Survey Data Analysis, Evaluation, Reporting Natural Heritage Assessment Guide Appendix C – for revised catchment area (air photo interpretation, interspersion mapping, and evaluation)
Kevin Dance, M.E.S.	Field Biologist Certified ELC	 Natural Heritage Assessment Guide Appendix C – for revised wetland evaluation
Megan Anevich, B.Sc. (candidate)	Field Biologist	Field Survey
Barry Moss, B.E.S.	Field Biologist Certified ELC	Field Survey
Matt Ross, B.Sc	Field Biologist	 Data Analysis, Evaluation
Shawn MacDonald, B.A.	GIS Mapping	Mapping

Field Data Forms



Solutions Inc. Aquatic, Terrestrial and Wetland Biologists

Wetland Vegetation Communities

Observer(s): BAN, MA	UTM:
Date: ANG 10/2010	Time (24h): 14:10
Field #: 22	Weather: Precipitation: Jone Temp (°C):30
Map Code: +sSI	Wind Speed & Direction: 2-00 Cloud %: 20
Wetland Type: S	Site Type: P Dominant Form: -+s
% Open Water: O	ELC Code: SWTH5
	Species (dominant species, secondary species, present species)
h 10% - areen oth	
C 1-1. red record	
dc,dh,ds	
ts) 401- area ash	
IS) 301 nomen - iname	d prices, accer ash, where also
90) 50% - purme pase	shite lace-leased polesned conson gold
ne 10 1/ rend roman	0.000
be o	3 3
ro i c	
re loi dark green 1	Saura the -
ff	gar in the Store
ff	
ff ff su	
ff	
ff ff m Rare Species (Local, Regio	onal, Wildlife Notes:
ff ff su m	
ff ff m Rare Species (Local, Regio	onal, Wildlife Notes:
ff ff m Rare Species (Local, Region Provincial):	onal, Wildlife Notes:
ff ff m Rare Species (Local, Region Provincial):	onal, Wildlife Notes:
ff ff m Rare Species (Local, Region Provincial):	onal, Wildlife Notes:
ff ff m Rare Species (Local, Region Provincial):	onal, Wildlife Notes:
ff ff m Rare Species (Local, Region Provincial): ນາດປະ	onal, Wildlife Notes:
ff ff m Rare Species (Local, Regin Provincial): NONE SAR observations must also Forms: h=deciduous trees; c=coni shrubs; gc=ground cover; ne=narro	onal, Wildlife Notes: BCCH アトウTOS 0128,0129 include a specific UTM location. iferous trees; dh, dc, ds=dead trees/shrubs; ts=tall shrubs; ls= ow emergents; be=broad emergents; f=floating plants; ff=free-
ff ff m Rare Species (Local, Region Provincial): NoNE SAR observations must also Forms: h=deciduous trees; c=coni	onal, Wildlife Notes: BCCH PHOTOS 0128,0129 include a specific UTM location. iferous trees; dh, dc, ds=dead trees/shrubs; ts=tall shrubs; ls= bow emergents; be=broad emergents; f=floating plants; ff=free- nts; m=mosses

5

Aquatic, Terrestrial and Wetland Biologists

Project Name: uccann	Project #: 🐘 હ્યુ
Observer(s): BAM, MA	UTM:
Date: ANG 10/2010	Time (24h): 14 30
Field #: 2.3	Weather: Precipitation: NoNE Temp (°C): 30
Map Code: h S2	Wind Speed & Direction: 2-50 Cloud %: 20
Wetland Type: S	Site Type: P Dominant Form: K
% Open Water: O	ELC Code: SW DM 2 - 2
Forms % (Circle those ≥25%)	Species (dominant species, secondary species, present species)
h) 60 % areen ash	where elm
c_0 ~~~	
dc,dh,ds <u>5*/-</u>	and the second
ts) 40%. arm and	conine eine
IS 60'1' DOMON- LOONS	d spice appear all parton inju
gc) 50% pupper mousing	to unquite occorr, and project aster
ne 20% mad manan	acoss timothy
be o	
re la 1. pattai dens	orren wuunush
ffO	
ff0	
su	
m	
Rare Species (Local, Regi	onal, Wildlife Notes:
Provincial):	BCCH
1. 1. 1. 1.	
NONE	
	PHOTO: 0130,0131
SAR observations must also	include a specific UTM location.
	ferous trees; dh, dc, ds =dead trees/shrubs; ts =tall shrubs; ls =low ow emergents; be =broad emergents; f=floating plants; ff=free- its; m=mosses
Wetland Type: S=swamp; M=mars	sh; B=bog; F=fen
Site Type: L=lacustrine; P=palustri	ne; R=riverine; IS=isolated



Solutions Inc.

36

Wetland Vegetation Communities

Observer(s): BAM. MA	UTM:				
Date: AUG 15/2010	Time (24h): 15:00				
Field #: 24	Weather: Precipitation: NONE Temp (°C): SO				
Map Code: rcH4.	Wind Speed & Direction: 2 - 63 Cloud %: 20				
Wetland Type: M	Site Type: P Dominant Form: ne				
% Open Water: O	ELC Code: HASHI-10				
	Species (dominant species, secondary species,				
Forms % (Circle those ≥25%)					
h_10%					
00					
dc,dh,ds <u>2 1</u>					
ts 2.1. 100-0 0100					
ls					
90 40 / jac pip imed	jewelweed purple langelonte				
ne)45% coe ar pros	s have yord gross the mage				
be <u>0</u>	butally deck acces building				
re 5 % soft-stemmed	butnuts, dece pores butnuts -				
re <u>51/.soft-steamed</u>					
re <u>57.504-stemmed</u> ff <u>0</u>					
re <u>5 7. soft-stemmed</u> ff <u>o</u> ff <u>o</u> su <u>o</u>					
re <u>577.504-stammad</u> ff <u>0</u>					
re <u>5 7/. soft-Stammed</u> ff <u>o</u> su <u>o</u> m <u>o</u> Rare Species (Local, Regi					
re <u>5 7/. soft-strammed</u> ff <u>o</u> ff <u>o</u> su <u>o</u> m <u>o</u>	ional, Wildlife Notes:				
re <u>5 1/. soft-Stammed</u> ff <u>o</u> su <u>o</u> m <u>o</u> Rare Species (Local, Regi	ional, Wildlife Notes: DOWOI SOSP, NLER				
re <u>5 7. soft-Stammed</u> ff <u>o</u> su <u>o</u> m <u>o</u> Rare Species (Local, Regi Provincial):	ional, Wildlife Notes:				
re <u>5 7. soft-Stammed</u> ff <u>o</u> su <u>o</u> m <u>o</u> Rare Species (Local, Regi Provincial):	ional, Wildlife Notes: DOWOI SOSP, NLER				
re <u>5 7. soft-Stammed</u> ff <u>o</u> su <u>o</u> m <u>o</u> Rare Species (Local, Regi Provincial):	ional, Wildlife Notes: DOWOI SOSP, NLER				
re <u>5 7. soft-Stammed</u> ff <u>o</u> su <u>o</u> m <u>o</u> Rare Species (Local, Regi Provincial):	ional, Wildlife Notes: DOWOI SOSP, NLER				
re <u>5 1/. soft-Strammed</u> ff <u>o</u> su <u>O</u> m <u>O</u> Rare Species (Local, Regi Provincial): NoNE	ional, Wildlife Notes: DOWOI SOSP, NLER				
re <u>5 7. ເດຍ Sermon</u> ff <u>ດ</u> ff <u>o</u> su <u>O</u> m <u>o</u> Rare Species (Local, Regi Provincial): Nov E	ional, Wildlife Notes: DOWOI SOSP, NILER CARBAGE WHITE				
re <u>5 1/. ເດຍ - Stanmod</u> ff <u>ດ</u> ff <u>o</u> su <u>O</u> m <u>o</u> Rare Species (Local, Regi Provincial): Nov E SAR observations must also Forms: h=deciduous trees; c=con	ional, DOWOI SOSP, NUER CARRAGE WHITE D include a specific UTM location. hiferous trees; dh, dc, ds=dead trees/shrubs; ts=tall shrubs; ls=low				
re <u>5 1/. ເດຍ Someod</u> ff <u>ດ</u> ff <u>o</u> su <u>O</u> m <u>o</u> Rare Species (Local, Reginstration of the second o	ional, Wildlife Notes: DOWOLSOSP, NUER CARRAGE WHITE D include a specific UTM location. Diferous trees; dh, dc, ds=dead trees/shrubs; ts=tall shrubs; ls=low row emergents; be=broad emergents; f=floating plants; ff=free-				
re <u>5 1/. ເດຍ Servado</u> ff <u>ດ</u> ff <u>o</u> su <u>O</u> m <u>o</u> Rare Species (Local, Regi Provincial): ກວມ E SAR observations must also Forms: h=deciduous trees; c=con shrubs; gc=ground cover; ne=narr	ional, Wildlife Notes: کوریکان کی کی جارت کوریکان کی کی جارت کی کی ک				

5 U Solutions Inc. Aquatic, Terrestrial and Wetland Biologists

Project Name: MCCANN	Project #: 1144				
Dbserver(s): BAH, HA	UTM:				
Date: AUG 10/2010	Time (24h): 15 30				
ield #: 25	Weather: Precipitation: NONE Temp (°C): 30				
Map Code: KS3	Wind Speed & Direction: 2-ده Cloud %: 20				
Vetland Type: S	Site Type: R Dominant Form: h				
6 Open Water: O	ELC Code: SNDM4-2				
	Species (dominant species, secondary species,				
Forms % (Circle those 25%)					
) 40% white do. 1	Second VID				
c⊘ ic,dh,ds _ <u>∽ ∗/.</u>					
	ally or black common buckthorn				
	10				
	the for the med a consider governed				
The second se					
10 10 1 read manage	<i>y</i>				
e <u>2017, como doce</u>	A				
ff ff6					
su o					
m_0					
Rare Species (Local, Regi	onal, Wildlife Notes:				
Provincial):	WITU, WIFE				
HONE	GRER, GRAY TREEFROG				
	PHOTOS : 0134,0135				
SAR observations must also	include a specific UTM location.				
Forms: h=deciduous trees; c=con	iferous trees; dh, dc, ds =dead trees/shrubs; ts =tall shrubs; ls =lov ow emergents; be =broad emergents; f=floating plants; ff=free-				
Wetland Type: S=swamp; M=mar					
Site Type: L=lacustrine; P=palustr					

	C
ì	
ľ	\mathbf{O}

NATURAL RESOURCE SOLUTIONS INC.

Aquatic, Terrestrial and Wetland Biologists

Wetland Vegetation Communities

Project Name: MCCANN	Project #: \\44
Observer(s): BAH, MA	UTM:
Date: AUG 10/2010	Time (24h): 12:45
Field #: 18	Weather: Precipitation: Nove Temp (°C): 30
Map Code: 6.35	Wind Speed & Direction: 1-W Cloud %: 20
Wetland Type: S	Site Type: P Dominant Form: h
% Open Water:	ELC Code: SWDM2-2
	Species (dominant species, secondary species,
Forms % (Circle those 25%)	
h) 40.1. gran non-	where dim
<u> </u>	
dc,dh,ds <u>11/-</u>	
	Jack pine, green ash
0	and owner dogwood, red order
gc) 20.1 harbe wich	mile, joe ple weed, but versers
ne 40%. Por sedar -	mothy
be O	2
re 10% dark press	Lucioh
ff_o	
ff	
su_O	
m_0	
Rare Species (Local, Regi	onal, Wildlife Notes:
Provincial):	
JONE	
· · · · · · · · · · · · · · · · · · ·	
	PHOTOS : 0123, 0124
SAR observations must also	include a specific UTM location.
Forms: h=deciduous trees; c=con	iferous trees; dh, dc, ds=dead trees/shrubs; ts=tall shrubs; Is=lov
	ow emergents; be=broad emergents; f=floating plants; ff=free-
Wetland Type: S=swamp; M=mar	sh; B=bog; F=fen



NATURAL RESOURCE SOLUTIONS INC. Aquatic, Terrestrial and Wetland Biologists

Project Name: NCCANN	Project #: \\44
Observer(s): BAM MA	UTM:
Date: AUG 10 12010	Time (24h): 13:10
Field #: յԳ	Weather: Precipitation: NoN€ Temp (°C): 30
Map Code: rcus	Wind Speed & Direction: 2-مه Cloud %: 20
Wetland Type: 😠	Site Type: 👔 Dominant Form: 🚌
% Open Water: 20	ELC Code: MASMITI
Forms % (Circle those >25%)	Species (dominant species, secondary species,
h_1.1. red moor	
C 111. white eader	
dc,dh,ds 👱 🖅	
ts 10 1/2 conder 121110	w with brobiana, gerea ash
	source provide into osier degraph
gc) 30% march force	purpur installate tougo tern
ne loil. cares la cus	
be) 25% common los	account but read
10 70 % - 01 +0. phe	
ff 5% duck word	3
	Cardona
su	
m_o	
Rare Species (Local, Regi	onal, Wildlife Notes:
Provincial):	
	$A \psi \in O$
NONE	
	PHOTOS : 0.25, 0126
SAR observations must also	include a specific UTM location.
	iferous trees; dh, dc, ds=dead trees/shrubs; ts=tall shrubs; ls=low
	ow emergents; be=broad emergents; f=floating plants; ff=free-
floating plants; su=submerged plan	
Wetland Type: S=swamp; M=mars	sh; B=bog; F=fen
Site Type: L=lacustrine; P=palustr	ine; R=riverine; IS=isolated



Aquatic, Terrestrial and Wetland Biologists

15

Wetland Vegetation Communities

Project Name: MCCANN	Project #: 1144				
Observer(s): BAN, MA	UTM:				
Date: AUG 10/2010	Time (24h): 13:30				
Field #: 20	Weather: Precipitation: NoN € Temp (°C): 30				
Map Code: acH2	Wind Speed & Direction: 2-W Cloud %: 20				
Wetland Type: H	Site Type: P Dominant Form: ac				
% Open Water: O	ELC Code: MANN3-1				
Forms % (Circle those ≥25%)	Species (dominant species, secondary species, present species)				
h_0					
c					
dc,dh,dso					
ts_0					
Is 2% area asa					
90 no.1. puppe ionestri	to connor anderroe, common multiples				
ne 40% read many					
be	3				
re					
ff					
ff					
su					
m					
Rare Species (Local, Regio	onal, Wildlife Notes:				
Provincial):	ANGO				
NONE					
	PHOTOS 0127				
SAR observations must also i	include a specific UTM location.				
Forms: h=deciduous trees; c=conif	ferous trees; dh, dc, ds =dead trees/shrubs; ts =tall shrubs; ls =low ow emergents; be =broad emergents; f=floating plants; ff=free-				
Wetland Type: S=swamp; M=mars	sh; B=bog; F=fen				
Site Type: L=lacustrine; P=palustrin	ne; R=riverine; IS=isolated				



S NATURAL RESOURCE SOLUTIONS INC. Aquatic, Terrestrial and Wetland Biologists

Project Name: HCCANN	Project #: 1944				
Observer(s): BAH, NA	UTM:				
Date: AUG 10 /2010	Time (24h): 3.50				
Field #: 2-1	Weather: Precipitation: Temp (°C):				
Map Code: 00 HI	Wind Speed & Direction: Cloud %:				
Wetland Type:	Site Type: P Dominant Form: GC				
% Open Water: O	ELC Code: HANNE-				
Forms % (Circle those ≥25%) h	Species (dominant species, secondary species, present species)				
c 0					
dc,dh,ds_O					
ts O					
ls o					
99 70% purple posest	of cannon approved common millioned				
ne 30% reed onner	L oraes				
be o	2 1				
re O					
ff					
ff					
su <u>o</u>					
m_O					
Rare Species (Local, Regio Provincial): ≻ ∞∼ €	onal, Wildlife Notes:				
SAR observations must also i	nclude a specific UTM location.				
	erous trees; dh, dc, ds =dead trees/shrubs; ts =tall shrubs; Is =low w emergents; be =broad emergents; f≕floating plants; ff=free- ts; m=mosses				
Wetland Type: S=swamp; M=mars					
Site Type: L=lacustrine; P=palustri	ne; R=riverine; IS=isolated				

L	-
1.	-
7	
	0

NATURAL RESOURCE SOLUTIONS INC.

Aquatic, Terrestrial and Wetland Biologists

Wetland Vegetation Communities

Project Name: MCCANN	Project #: 1144
Observer(s): BAM, MA	UTM:
Date: AUG 10 2010	Time (24h): 16 00
Field #: 26	Weather: Precipitation: NONE Temp (°C): 30
Map Code: hs4	Wind Speed & Direction: 2-w Cloud %: 20
Wetland Type: S	Site Type: R Dominant Form: h
% Open Water: 🔿	ELC Code: SNDH4-2
Forms % (Circle those ≥25%)	Species (dominant species, secondary species, present species)
D 40% white -1m	arma ash tranking aspen
c	J J
dc,dh,ds <u>lo /</u>	
	00. 100 TO 200
	a where ein green ash
gc) 70 / purple invester	to jet my word construite form
ne zo / man come	gass the endge
be _ O	2
re 10 11. deck acco	building
ff0	
ff	
su	
m	
Rare Species (Local, Regio	onal, Wildlife Notes:
Provincial):	
	BCCH
NONE	
	DHOTOS 0'36,0'37
SAR observations must also i	include a specific UTM location.
	erous trees; dh, dc, ds =dead trees/shrubs; ts =tall shrubs; ls =low w emergents; be =broad emergents; f=floating plants; ff=free- ts; m =mosses
Wetland Type: S=swamp; M=mars	h; B=bog; F=fen
Site Type: L=lacustrine; P=palustrin	ne; R=riverine; IS=isolated



Aquatic, Terrestrial and Wetland Biologists

Project Name:			Project #:		
Dbserver(s):	UTM:				
Date:	Time (24h):				
Field #:	Weather: Precipitation: Temp (°C):				
Map Code:	Wind Speed & Direction: Cloud %.				
Wetland Type:	Site Type: Dominant Form:				
% Open Water:	ELC Code:				
Forms % (Circle those >25%)	Species (dominant species, secondary species, present species)				
n					
C					
dc,dh,ds			_		
ts					
s		_			
gc					
ne	_				
be					
re					
ff					
ff					
su					
m					
Rare Species (Local, Regio Provincial):	onal,		Wild	life Notes:	
SAR observations must also	include a s	specific	UTM locati	on.	
Forms: h=deciduous trees; c=coni shrubs; gc=ground cover; ne=narro floating plants; su=submerged plar	ow emergent	s; be =broa			
Wetland Type: S=swamp; M=mars	sh; B=bog; F	=fen			
Site Type: L=lacustrine: P=palustri	ine: R=riverir	ne: IS=isol	ated		